

Contamination Screening Evaluation Report I-95 Interchange @ Ellis Road PD&E Study Brevard County, Florida FPID No. 426905-1-22-01 Federal Aid Project No. SF T1 251 R NES Project No. R10012

Prepared for:

Reynolds Smith & Hills, Inc. (RS&H) 10748 Deerwood Park Blvd South Jacksonville, Florida 32256

Prepared by:

Nadic Engineering Services, Inc. 601 N. Hart Blvd Orlando, Florida 32818 Phone: 407-521-4771 Fax: 407-521-4772

Consultants in: Civil · Environmental · Geotechnical Engineering Offices in: Orlando · Miami NADIC ENGINEERING SERVICES, INC. Civil, Environmental, and Geotechnical Consultants

May 9, 2011

Reynolds Smith & Hills, Inc. (RS&H)

10748 Deerwood Park Blvd South Jacksonville, Florida 32256

Attention: Ms. Tanya Kristoff, P.E.

Re: Contamination Screening Evaluation Report I-95 Interchange @ Ellis Road PD&E Study Brevard County, Florida FPID No. 426905-1-22-01 Federal Aid Project No. SF T1 251 R NES Project No. R10012

Dear Ms. Kristoff:

Nadic Engineering Services, Inc. (NES) is pleased to provide this Contamination Screening Evaluation Report (CSER) of the facilities on the selected route for the above referenced project. The purpose of this report is to identify the known and potentially contaminated sites along the selected project corridor.

NES appreciates the opportunity to work with you, RS&H and FDOT on this project and look forward to a continued association. Please contact us if you have any questions or concerns about the report, or if we may be of further assistance.

Sincerely, NADIC ENGINEERING SERVICES, INC.

 $\sim M.\Lambda$

GNN/jmn: (Roadways) I-95Interchange @ Ellis Rd CSER:Report(050911)

Jason M. Neal, E.I. Project Engineer

Godwin N. Nnadi, Ph.D., P.E. Principal Engineer FL Registration No. 50637

NES Office: Email: <u>nadic@nadicinc.com</u> 601 N. Hart Boulevard, Orlando, Florida 32818 (407) 521-4771 (407) 521-4772

Table of Contents

1.0	INTI	RODUCT	ΓΙΟΝ	1		
2.0	PROJECT DESCRIPTION					
3.0	LAN	D USE		1		
4.0			DLOGICAL FEATURES			
	4.1		States Geological Survey (USGS) Quadrangle Map			
	4.2	Soils				
	4.3	Surface	e Water			
	4.4	Hydrog	geology			
5.0	MET	5				
	5.1	Data R	eview			
		5.1.1	Corridor Reconnaissance	5		
		5.1.2	Interviews	6		
		5.1.3	Regulatory Agency Record Review	6		
		5.1.4	Public Agency Record Review	6		
		5.1.5	Sanborn Fire Insurance Maps	7		
	5.2	Risk A	ssessment of Potential Contamination Sites	7		
6.0	PRO	JECT IM	IPACTS			
7.0	RECOMMENDATIONS					
8.0	CLOSURE					
9.0	REF	ERENCE	REFERENCES			

Table of Contents (Continued)

APPENDICIES

Appendix A

Figure 1	Project Location Map
Figure 2A	City of Melbourne Land Use Map
Figure 2B	City of West Melbourne Land Use Map
Figure 3	Aerial Map
Figure 4	Topographic Map
Figure 5	Soils Map

Appendix B

Figure 6	Potential Contamination Sites
Table 2	Potential Contamination Sites
Table 3	Historical Aerial Imagery Review Summary

Appendix C

Photographic Log

Appendix D

Environmental FirstSearchTM Report

Appendix E

Public Records Information

Appendix F

Site Review Information Forms Contamination Screening Questionnaire

May 9, 2011

<u>1.0</u> INTRODUCTION

This Contamination Screening Evaluation Report (CSER) has been prepared in accordance with the Florida Department of Transportation's (FDOT) Project Development and Environment (PD&E) Manual, Chapter 22, Contamination Impacts, dated January 17, 2008. The purpose of this report is to present the findings of a contamination screening evaluation conducted for the proposed I-95 Interchange at Ellis Road and roadway improvements along Ellis Road from South John Rodes Boulevard to South Wickham Road in Melbourne and West Melbourne, Brevard County. The process of screening the project study area for potential contamination is undertaken to avoid costly construction delays as a result of encountering unexpected soil or groundwater contamination. Identification of potential problem areas early in the project development process allows FDOT to make informed decisions regarding avoidance or management of impacts.

This report identifies and evaluates areas of known or potential contamination in the project study area. It includes descriptions of the project, the area's hydrogeologic features, land use and sites with potential concern. Recommendations are made concerning known and potentially contaminated sites as they relate to the proposed project.

2.0 PROJECT DESCRIPTION

The FDOT is planning a new interchange at I-95 and Ellis Road...analysis of additional capacity on Ellis Road from I-95 to Nasa Boulevard in Melbourne. The FDOT is planning a new interchange at I-95 and Ellis Road at Mile Post (MP) 22.07 and an analysis of additional capacity on Ellis Road from I-95 to Nasa Boulevard in Melbourne and West Melbourne. The project site is located in Sections 25 through 27 and 34 through 36, Township 27 South, Range 36 East and Sections 30 and 31, Township 27 South, Range 37 East in Brevard County, Florida.

A Project Location Map is shown on **Figure 1** in **Appendix A**.

3.0 LAND USE

To determine the potential impacts to the project, existing land use within the Ellis Road corridor was reviewed. The existing land use was determined from the interpretation of land use maps from the Cities of Melbourne and West Melbourne and Google Aerial Photography (2010), 1"=200' aerial maps, all supplemented by field reconnaissance of the project corridor. Land Use Maps for the Cities of Melbourne and West Melbourne are presented on **Figures 2A** and **2B** in **Appendix A**, respectively. An Aerial Map of the project vicinity is presented on **Figure 3** in **Appendix A**.

West of the proposed interchange at I-95/Ellis Road are wetlands, vacant land and wooded areas with a few unpaved access roads. East of I-95/Ellis Road Interchange to South John Rodes Boulevard is a drainage canal and construction borrow pit. There is a residential neighborhood adjacent to I-95 and just north of the proposed interchange. The south side of Ellis Road from South John Rodes Boulevard to South Wickham Road is industrially and commercially developed with few vacant lots remaining. The majority of the north side of Ellis Road between the same limits is industrially and commercially developed with 19 residential lots lying west of Lake Ibis Drive.

Businesses along Ellis Road consist of commercial offices, warehouses, service centers, retail stores and automobile repair facilities. A review of real estate records from the Brevard County Property Appraiser's Office found that Ellis Road has been historically used for industrial/commercial business.

4.0 HYDROGEOLOGICAL FEATURES

4.1 United States Geological Survey (USGS) Quadrangle Map

The "Melbourne West, Florida" USGS topographic map issued in 1949, photo revised in 1988, in the vicinity of the subject alignment was reviewed. The alignment is shown on an excerpt of the USGS topographic map and presented on **Figure 4** in **Appendix A**. The map shows the ground surface elevation in the project vicinity to range from approximately +19 to +24 feet, North American Vertical Datum of 1988 (NAVD-88).

4.2 Soils

The "Soil Survey of Brevard County, Florida" published by the United States Department of Agriculture (USDA), Soil Conservation Service (SCS) was reviewed. The USDA soil survey indicates 11 primary mapping soil units are identified within the project vicinity and are presented on the following page in **Table 1**. Refer to **Figure 5** in **Appendix A** for a reproduction of the SCS map for the project area.

	Depth		AASHTO	USDA SHGWT* (inches)	Risk of Corrosion	
Soil Series	(Inches)	Soil Description	Classification		Uncoated Steel	Concrete
Basinger (Ba)	0-80	Sand	A-3	0-10	High	Moderate
	0-15	Loamy fine sand	A-3			
Copeland (Cp)	15-22	Sandy clay loam, sandy loam	A-2	0-10	High	Low
	22-30	Marl				
	0-14	Sandy loam	A-2		Moderate	Low
Chobee (Ch)	14-38	Sandy clay loam, sandy loam	A-2, A-6	0-10		
	38-63	Sandy clay loam, sandy loam, loamy sand	A-2, A-6			
	0-22	Sand	A-3		High	High
	22-35	Sand	A-2, A-3			Moderate
	35-55	Sand	A-3			Moderate
Eau Gallie (Eg)	55-61	Sandy clay loam, sandy loam, fine sandy loam	A-2	0-10		Low
	61-84	Loamy sand, sandy loam, loamy fine sand, fine sandy loam,	A-2			Low
	0-30	Sand	A-3	0-10	High	
Felda (Fa)	30-49	Sandy loam, sandy clay loam	A-2			Low
	49-62	Sandy loam, loamy sand, sand	A-2			
	0-14	Sandy loam	A-2	0-10	Moderate	
Chobee part of Fo	14-38	Sandy clay loam, sandy loam	A-2, A-6			Low
0110	38-63	Sandy clay loam, sandy loam, loamy sand	A-2, A-6			
	0-30	Sand	A-3			
Felda part of Fo	30-49	Sandy loam, sandy clay loam	A-2	0-10	High	Low
10	49-62	Sandy loam, loamy sand, sand	A-2			
	0-45	Sand	A-3			
Malabar (Ma)	45-61	Sandy loam, sandy clay loam	A-2, A-6	0-10	High	Low
	61-65	Sand	A-3, A-2			
	0-22	Sand	A-3			
Myakka (Mk)	22-35	Sand	A-2, A-3	0-10	High	High
	35-46 46-63	Sand Sand	A-2, A-3 A-3			
	40-03	Sallu	A-3			

Table 1: Soil Survey Summary

May 9, 2011

a 11 a 1	Depth (Inches)	Soil Description	AASHTO Classification	USDA SHGWT* (inches)	Risk of Corrosion	
Soil Series					Uncoated Steel	Concrete
Quartzipsamments, smoothed (Qr)						
	0-27	Muck	A-8	0-10	High	Low
Tomoka (Tw)	27-35	Sand	A-3		Low	Low
Tomoka (Tw)	35-55	Sandy clay loam, sandy loam	A-2		Moderate	Low
Valleria (Va)	0-15	Sand	A-3	0-10	High	Low
Valkaria (Va)	15-80	Sand	A-3			
	0-12	Loamy sand	A-2	0-10 High		Low
	12-17	Sandy loam	A-2			
	17-31	Sandy clay loam	A-2, A-6			
Winder (Wn)	31-47	Sandy clay loam, sandy loam	A-2		High	
	47-65	Sandy clay loam, sandy loam	A-2			

Table 1: Soil Survey Summary (Continued)

Information from the USDA Soil Survey is very general and may be outdated due to recent developments in the project site vicinity. Therefore, it may not reflect the actual soil and groundwater conditions, particularly where development has modified the natural soil conditions or surface and near surface drainage.

4.3 Surface Water

Based on topographic contours of the United State Geological Survey (USGS) map titled "Melbourne West, Florida," general surface water direction for the project vicinity is anticipated to be south, towards Crane Creek and east, towards the Indian River. Surface water flow adjacent to I-95 is anticipated to flow west towards the St. Johns River.

4.4 Hydrogeology

The geology of Brevard County is characterized by sedimentary strata. Groundwater in Brevard County occurs under artesian and non-artesian conditions. Non-artesian water (surface aquifer) occurs in the sediments of Pleistocene and Recent Age, whereas artesian water (Floridan Aquifer) is in the underlying limestone formations of Eocene Age.

The county is underlain by a series of limestone formations having a total thickness of several thousand feet. The upper several hundred feet of the limestone formations constitute the Floridan aquifer, which generally includes the Avon Park Limestone and the overlying Ocala Group of limestone formations, all of the Eocene age. The Floridan aquifer is one of the most productive aquifers in the world. The extremely high productivity of this aquifer is directly related to its numerous cavities and interconnected channels. The top of the artesian aquifer is

approximately 75 feet below sea level in the northwestern corner of the county and more than 300 feet below sea level in the southeastern corner. In Brevard County, the direction of movement of the artesian water is generally northeastward, except under the barrier islands.

Overlying the artesian aquifer are beds of sandy clay, shells and clay of the Hawthorn Formation of Early and Middle Miocene Age and deposits of Late Miocene or Pliocene Age. These beds serve to confine water under pressure in the underlying artesian aquifer. The confining beds are overlain by unconsolidated deposits of sand and sandy coquina of Pleistocene and Recent Age which completely cover all of Brevard County. The sediments of Pleistocene and Recent Age average approximately 50 feet in thickness in the coastal ridge area but are less than 20 feet thick in the vicinity of the St. Johns River. Non-artesian water saturates approximately 40 feet of these sediments in the coastal ridge area and the zone of saturation thins toward the St. Johns and Indian Rivers.

5.0 METHODOLOGY

5.1 Data Review

A preliminary environmental screening assessment of the Ellis Road corridor extending from the proposed interchange at I-95 to South Wickham Road was conducted to identify potential contamination concerns from past or present facilities and property areas situated within or near the proposed project limits. A total of 55 sites were identified and evaluated within the project limits for a possible impact on proposed interchange construction and roadway improvements. These sites are presented on **Figure 6** and **Table 2** in **Appendix B**. The environmental screening assessment consisted of the following tasks.

5.1.1 Corridor Reconnaissance

NES performed a site visit on April 14, 2011 to identify the facilities along the proposed corridor and to identify sites, operations or areas with indications of past or present regulated storage, use or applications. Potential sites were visually examined to the extent of available access for evidence of contaminant release or operations known to be associated with regulated material use or hazardous waste generation. The properties were visually inspected for evidence of contamination such as stressed vegetation, vent and fill pipes, accumulated areas of debris, evidence of buried materials, stained areas, etc.

Photographs of some of the sites are presented on the **Photographic Log** in **Appendix C**. Typical samples of site review information forms and contamination screening questionnaires are provided in **Appendix F**.

5.1.2 Interviews

On site personnel were also interviewed when available. An **NES** representative interviewed occupants of the related properties. In addition, **NES** provided questionnaires to the facility representatives to complete.

5.1.3 Regulatory Agency Record Review

As part of this assessment, **NES** reviewed information sources to obtain existing information pertaining to release or disposal of hazardous materials on or near the subject corridor. **NES** utilized the services of FirstSearchTM Technology Corporation, which maintains a computer database of the National Priority List (NPL), the Comprehensive Environmental Response Compensation and Liability Information System (CERCLIS), Resource Conservation and Recovery Act (RCRA) notifiers, Emergency Response Notification System (ERNS), Leaking Underground Storage Tanks (LUST) sites, Underground Storage Tanks (UST) sites, State Priority Sites from the Florida Department of Environmental Protection (FDEP) and FDEP Solid Waste Sites within the subject project corridor. The summary report from FirstSearchTM lists all sites within a 0.50 mile radius of the subject corridor.

5.1.4 Public Agency Record Review

Available historical aerial photographs of the study area from the United States Geological Survey (USGS) and the United States Department of Agriculture were reviewed to determine past facility locations along the project corridor. Photographs that were found for review dated 1943, 1950, 1958, 1969, 1979, 1994 and 2010. A summary of the historical aerial imagery review is presented on **Table 3** in **Appendix B**.

The 1943 aerial is of poor quality. It shows no signs of development within the project vicinity. Aurora Road (County Road 511) is visible in the northeastern portion of the image. This aerial is presented as **Photo 1** on the **Photographic Log** in **Appendix C**.

The 1950 aerial is of poor quality. No roads or development are apparent in the project vicinity. Melbourne Airport is visible just east of the project corridor. This aerial is presented as **Photo 2** on the **Photographic Log** in **Appendix C**.

The 1958 aerial is of fair quality. Ellis and Wickham Roads are visible in this photo. However, the roads do not appear to be paved. Emerald, Tropic, Coral, Lake Ibis and Silver Sands Drives (unpaved) are visible at the corner of Ellis and Wickham Roads. No other signs of development are apparent in the project vicinity. This aerial is presented as **Photo 3** on the **Photographic Log** in **Appendix C**.

The 1969 aerial is of fair quality. South John Rodes Boulevard and I-95 appear in this photo. More development is apparent close to the corner of Ellis and Wickham Roads and also towards the corner of Ellis Road and South John Rodes Boulevard, which do not appear to be paved. This aerial is presented as **Photo 4** on the **Photographic Log** in **Appendix C**.

The 1979 aerial is of fair quality. Roads intersecting with Ellis Road on the north side are visible. Development continues to grow in the eastern (Ellis & Wickham Roads) and the western portions (South John Rodes Boulevard & Ellis Road) of the project corridor, especially in the southeastern portion. Residential parcels are observed on the north side of Ellis Road just west of Lake Ibis Drive. Ellis Road appears to be paved in this photo. This aerial is presented as **Photo 5** of the **Photographic Log** in **Appendix C**.

The 1994 aerial is of good quality and shows development throughout the project corridor. The majority of the south side of Ellis Road is commercially developed. Stormwater ponds are visible in the vicinity of the project corridor. This aerial is presented as **Photo 6** of the **Photographic Log** in **Appendix C**.

The 2010 aerial is of good quality and shows heavy commercial development throughout the project corridor. They are very few vacant lots remaining. Stormwater ponds and construction borrow pits are visible in the vicinity of the project corridor. This aerial is presented as **Photo 7** of the **Photographic Log** in **Appendix C**.

5.1.5 Sanborn Fire Insurance Maps

Sanborn Fire Insurance Maps were originally created for assessing fire insurance liability in urbanized areas in the United States. The maps include detailed information regarding town and building information including building construction, business type, building contents, fuel storage tanks and other factors affecting fire risk. Sanborn Maps for the project vicinity were not available for review.

5.2 Risk Assessment of Potential Contamination Sites

A determination of the risk of encountering contamination was made for all potential contamination sites after review of all available information. These determinations are based on the following: existence of contamination at the site, direction of groundwater flows, cleanup efforts on the known contamination sites, distance of the subject property to the proposed roadway corridor, questionnaire/site review information form results where applicable and on the degree of concern to the proposed project. The risk rating identifies four degrees of risk for general reference purposes.

For each potential contamination site, **NES** assigned a Contamination Risk Potential Rating (CRPR) of:

- 1. No
- 2. Low
- 3. Medium
- 4. High

The risk ratings are defined as follows:

No: After a review of all available information there is nothing to indicate contamination would be a problem. It is possible that contaminants could have been handled on the property; however, all information (DEP reports, monitoring wells, water and soil samples, etc.) indicate that contamination problems should not be expected. Examples of operations that may receive this rating are:

A gas station that has been closed and has a closure assessment or contamination assessment documenting that there is no contamination remaining.

A wholesale or retail outlet that handles hazardous materials in sealed containers which are never opened while at this facility, such as spray cans of paint or a "drug store."

Low: The former or current operation has a hazardous waste generator identification (ID) number or deals with hazardous materials; however, based on all available information, there is no reason to believe there would be any involvement with contamination in relation to this project.

Medium: The subject roadway is located near or at the same location of a known contaminated site and there is a record shown that a cleanup effort has been done in the vicinity. Included within this risk rating are sites which present a moderate degree of concern regarding contamination but do not have sufficient indications of contaminations to be included in high risk category.

High: After a review of all available information there is a potential for contamination problems. Further assessment will be required after roadway corridor selection to determine the actual presence and/or levels of contamination and the need of remedial action. Included in this category is a facility located in the same location of known contaminated sites that has no record of a cleanup effort.

6.0 PROJECT IMPACTS

Based on our review of the FDEP databases and the FDEP Florida Site Summary lists, 55 potential contamination sites were identified adjacent to the Ellis Road corridor. The potential contamination sites include 11 (LUST/UST) facilities, 31 Resource Conservation Recovery Act Generator (RCRAGN) facilities, 1 (one) Resource Conservation Recovery Act No Longer Regulated and 12 facilities with no regulatory agency records. **NES** defined the corridor buffer zone to be approximately a 0.25 mile radius.

A total of 55 contamination and potential contamination sites are identified by file research and field reconnaissance along the roadway corridor. These sites and their Contamination Risk Potential Ratings (CRPR) are summarized in **Table 4** on the following page.

CRPR	No. of Facilities		
High	1		
Medium	4		
Low	38		
No	12		
	Total	55	

Table 4: Summary of Potentially Contaminated Site Risk Ratings

The potential contamination site locations are shown on **Figure 6** in **Appendix B**. For details on these sites refer to **Table 2** in **Appendix B**. **Table 2** includes the following: site number, facility name, address, facility ID/EPA ID, database type, distance from proposed project corridor, storage tanks, potential contaminants, facility type, facility status, clean up efforts and CRPR. The information is based on FDEP/EPA file search, field reconnaissance and review of obtained databases.

Site 1

Sunrise Food Mart #43

450 South Wickham Road, West Melbourne, FL 32904, Approximate distance from right-of-way: 50 feet

This site is a retail gasoline station. The FDEP Storage Tank and Petroleum Contamination Monitoring (STCM) database lists that this site is closed, has one (1) registered storage tank and there is known contamination. According to the database, there are two dates of contaminant discharge; 10/18/1985 and 03/02/1998. The cleanup efforts are ongoing and pending petroleum cleanup. Based upon the available information and its proximity to the roadway corridor, this facility was assigned a **High** CRPR. A photograph of this facility is presented as **Photo 8** of the **Photographic Log** in **Appendix C**.

Site 2

Southern Bell 33053 (Currently AT&T)

7747 Ellis Road, Melbourne, FL 32904, Approximate distance from right-of-way: 220 feet

This site is a fuel user that is non-retail. The FDEP STCM database lists that this site is closed, has one (1) registered storage tank and there is known contaminant discharge. According to the database, the contaminant discharge occurred on 08/27/1987. As of 10/02/2010, the cleanup efforts are reported as complete. Based upon the available information and its proximity to the roadway corridor, this facility was assigned a **Medium** CRPR. A photograph of this facility is presented as **Photo 9** of the **Photographic Log** in **Appendix C**.

Rayco Enterprises Inc.

8000 Ellis Road, Melbourne, FL 32904, Approximate distance from right-of-way: 50 feet

This site is an agricultural type facility. The FDEP STCM database lists that this site is closed, has one (1) registered storage tank and there is known contaminant discharge. According to the database, the contaminant discharge occurred on 08/23/1991 and as a result the soil at the site was contaminated. As of 09/21/2008, the cleanup efforts are reported as complete and there is no current known contamination. Based upon the available information and its proximity to the roadway corridor, this facility was assigned a **Medium** CRPR.

Site 4

Sam Discount Beverage

370 South Wickham Road, Melbourne, FL 32904, Approximate distance from right-of-way: 550 feet

This site is a retail gasoline station. The FDEP STCM database lists that this site is open, has one (1) registered storage tank and there is known contamination. According to the database, the contaminant discharge occurred on 04/22/1988 and as a result there was groundwater and monitoring well contamination. As of 02/03/2002, the cleanup efforts are reported as complete and there is no current known contamination. Based upon the available information and its proximity to the roadway corridor, this facility was assigned a **Medium** CRPR.

Site 5

Auto Salvage Unlimited

7629 Coral Drive, West Melbourne, FL 32904, Approximate distance from right-of-way: 470 feet

This site is an automobile parts salvage yard. The FDEP Resource Conservation Recovery Act Generator (RCRAGN) database lists that this site is a conditionally exempt small quantity generator-Non notifier (CES) of hazardous waste as of 12/12/2001. On 10/05/2000 the FDEP Division of Law Enforcement, Bureau of Emergency Response filed an Initial Report of Emergency Response Incident. It was reported that there was a vehicular fuel tank leak of approximately 20 gallons of petroleum that contaminated the soil. The fuel leak caught fire and was extinguished by the Fire Department within 15 minutes of the initial call.

There is record of five (5) violations for this facility. During a Legacy Site Inspection conducted on 12/12/2001, FDEP detected release of used oil into the environment, and found improper condition of containers, labeling of them and above ground tanks used store oil. Further study indicated that oil based contaminants were present and exceeded the FDEP's Soil Cleanup Target Levels (SCTLs) for leachability. In 2004, the contaminated soils were excavated and a Source Removal Report was provided to FDEP on 10/13/2004 indicating the groundwater contaminant levels were below the FDEP levels.

Based upon the available information and its proximity to the roadway corridor, this facility was assigned a **Medium** CRPR.

Site 6

Highway Hi-Fi

515 South Wickham Road, Melbourne, FL 32904, Approximate distance from right-of-way: 385 feet

This site is an automobile audio and electronics store. It is a fuel user that is non-retail. The FDEP STCM database lists that this site is closed, has one (1) registered storage tank and has no known contamination. Based upon the available information and its proximity to the roadway corridor, this facility was assigned a **Low** CRPR.

Site 7

Laundry Delivered

7801 Ellis Road, Melbourne, FL 32904, Approximate distance from right-of-way: 150 feet

This site facility is a closed dry cleaning facility. The FDEP STCM database lists that this site is closed, has one (1) registered storage tank and has no known contamination. Based upon the available information and its proximity to the roadway corridor, this facility was assigned a **Low** CRPR.

Site 8

Champion Contracting of Central Florida

9065 Ellis Road, West Melbourne, FL 32904, Approximate distance from right-of-way: 425 feet

This site is a fuel user that is non-retail. The FDEP STCM database lists that this site is open, has one (1) registered storage tank and has no known contamination. Based upon the available information and its proximity to the roadway corridor, this facility was assigned a **Low** CRPR.

Site 9

Tom Davis Construction Inc.

7850 Ellis Road, Melbourne, FL 32904, Approximate distance from right-of-way: 180 feet

This site is a fuel user that is non-retail. The FDEP STCM database lists that this site is closed, has one (1) registered storage tank and has no known contamination. Based upon the available information and its proximity to the roadway corridor, this facility was assigned a **Low** CRPR.

7-11 Food Store #32372

605 South Wickham Road, West Melbourne, FL 32904, Approximate distance from right-of-way: 800 feet

This site is a retail gasoline station. The FDEP STCM database lists that this site is open, has one (1) registered storage tank and has no known contamination. Based upon the available information and its proximity to the roadway corridor, this facility was assigned a **Low** CRPR.

Site 11

Florida Power & Light Brevard Service Center

9001 Ellis Road, Melbourne, FL 32904, Approximate distance from right-of-way: 1000 feet

This site is a fuel user that is non-retail. The FDEP STCM database lists that this site is open, has one (1) registered storage tank and has no known contamination. Based upon the available information and its proximity to the roadway corridor, this facility was assigned a **Low** CRPR.

Site 12

Moxley Construction

7619 Coral Drive, West Melbourne, FL 32904, Approximate distance from right-of-way: 720 feet

This site is a fuel user that is non-retail. The FDEP STCM database lists that this site is closed, has one (1) registered storage tank and has no known contamination. Based upon the available information and its proximity to the roadway corridor, this facility was assigned a **Low** CRPR.

Site 13

DBA Systems Inc.

7301 Ellis Road, West Melbourne, FL 32904, Approximate distance from right-of-way: 100 feet

This site is an inactive hazardous waste facility. The FDEP RCRAGN database lists that this site is closed (CLO) as of 04/29/2008 and has no known contamination. Based upon the available information and its proximity to the roadway corridor, this facility was assigned a **Low** CRPR.

Trans Plus Inc.

7615 Ellis Road Suite 106, West Melbourne, FL 32904, Approximate distance from right-of-way: 200 feet

This site is a closed automobile repair facility. The FDEP RCRAGN database lists that this site is a small quantity generator (SQG) of hazardous waste as of 09/11/1998 and has no known contamination. Based upon the available information and its proximity to the roadway corridor, this facility was assigned a **Low** CRPR.

Site 15

Finishmaster

7025 Industrial Road, West Melbourne, FL 32904, Approximate distance from right-of-way: 520 feet

This site is a closed automotive and industrial paint facility. The FDEP RCRAGN database lists that this site is a conditionally exempt small quantity generator (CES) of hazardous waste as of 08/04/2000 and has no known contamination. Based upon the available information and its proximity to the roadway corridor, this facility was assigned a **Low** CRPR.

Site 16

United Recyclers Inc.

7350 Talona Drive, Unit E, West Melbourne, FL 32904, Approximate distance from right-ofway: 760 feet

This site is a non active recycling facility. The FDEP RCRAGN database lists that this site is a non-handler of hazardous waste (NHR) as of 11/28/1995 and has no known contamination. Based upon the available information and its proximity to the roadway corridor, this facility was assigned a **Low** CRPR.

Site 17

Colour Printing (Currently A Plus Auto Body & Collision)

7608 Coral Drive, West Melbourne, FL 32904, Approximate distance from right-of-way: 720 feet

This site has been an auto repair facility, a printing facility and presently an automobile body repair facility. The FDEP RCRAGN database lists that this site is a non-handler of hazardous waste (NHR) as of 06/04/1994 and has no known contamination. Based upon the available information and its proximity to the roadway corridor, this facility was assigned a **Low** CRPR.

All Pro Auto Center (Currently A Plus Auto Body & Collision)

7608 Coral Drive, West Melbourne, FL 32904, Approximate distance from right-of-way: 720 feet

This site has been an auto repair facility, a printing facility and presently an automobile body repair facility. The FDEP RCRAGN database lists that this site is a conditionally exempt small quantity generator (CES) of hazardous waste as of 04/20/1993 and has no known contamination. Based upon the available information and its proximity to the roadway corridor, this facility was assigned a **Low** CRPR.

Site 19

Kitchen Designs By Joan E Robbins (Currently Custom Kitchens & Cabinets Inc.)

7690 Industrial Road, West Melbourne, FL 32904, Approximate distance from right-of-way: 400 feet

This site fabricates cabinets and builds custom kitchens. The FDEP RCRAGN database lists that this site is a conditionally exempt small quantity generator (CES) of hazardous waste as of 05/12/1999 and has no known contamination. Based upon the available information and its proximity to the roadway corridor, this facility was assigned a **Low** CRPR.

Site 20

J&S Corvettes (Currently Werkshop)

7630 Industrial Road, West Melbourne, FL 32904, Approximate distance from right-of-way: 400 feet

This site is an automobile repair facility. The FDEP RCRAGN database lists that this site is a small quantity generator (SQG) of hazardous waste as of 02/10/1992 and has no known contamination. Based upon the available information and its proximity to the roadway corridor, this facility was assigned a **Low** CRPR.

Site 21

Buckman's Auto Care Inc.

7707 Ellis Road, West Melbourne, FL 32904, Approximate distance from right-of-way: 110 feet

This site is an automobile body repair facility. The FDEP RCRAGN database lists that this site is a conditionally exempt small quantity generator (CES) of hazardous waste as of 04/19/2010 and has no known contamination. Based upon the available information and its proximity to the roadway corridor, this facility was assigned a **Low** CRPR.

Sharpes Body Shop Inc.

7731 Industrial Road, West Melbourne, FL 32904, Approximate distance from right-of-way: 590 feet

This site is an automobile body repair facility. The FDEP RCRAGN database lists that this site is a small quantity generator (SQG) of hazardous waste as of 05/05/1988 and has no known contamination. Based upon the available information and its proximity to the roadway corridor, this facility was assigned a **Low** CRPR.

Site 23

Amertron Inc.

7736 Industrial Road, West Melbourne, FL 32904, Approximate distance from right-of-way: 400 feet

This site is a manufacturing facility. The FDEP RCRAGN database lists that this site is closed (CLO) as of 04/29/2008 and has no known contamination. Based upon the available information and its proximity to the roadway corridor, this facility was assigned a **Low** CRPR.

Site 24

Florida Sheet Metal Specialists

7791 Industrial Road, West Melbourne, FL 32904, Approximate distance from right-of-way: 600 feet

This site is a sheet metal manufacturing facility. The FDEP RCRAGN database lists that this site is a small quantity generator (SQG) of hazardous waste as of 03/15/1989 and has no known contamination. Based upon the available information and its proximity to the roadway corridor, this facility was assigned a **Low** CRPR.

Site 25

Bellsouth Mlbrflmv 33053 (Currently AT&T)

7747 Ellis Road, Melbourne, FL 32904, Approximate distance from right-of-way: 190 feet

This site is a telecommunications facility. The FDEP RCRAGN database lists that this site is a conditionally exempt small quantity generator (CES) of hazardous waste as of 02/17/1997 and has no known contamination. Based upon the available information and its proximity to the roadway corridor, this facility was assigned a **Low** CRPR.

Hills Inc.

7775 Ellis Road, West Melbourne, FL 32904, Approximate distance from right-of-way: 150 feet

This site is a manufacturing facility. The FDEP RCRAGN database lists that this site is a small quantity generator (SQG) of hazardous waste as of 12/20/2006. Four (4) violations were noted during a Legacy Site Inspection conducted on 12/20/2006. These violations include storage of hazardous waste for greater than 180 days, improper documentation of required inspections, failure to determine a hazardous waste and improper labeling of used oil containers.

Recommended corrective actions were taken by Hills Inc. to address the violations. Based upon the available information and its proximity to the roadway corridor, this facility was assigned a **Low** CRPR. A photograph of the site is presented as **Photo 10** of the **Photographic Log** in **Appendix C**.

Site 27

Pilot Fibers Corp.

7789 Ellis Road, West Melbourne, FL 32904, Approximate distance from right-of-way: 230 feet

This site is an inactive hazardous waste facility. The FDEP RCRAGN database lists that this site is closed as of 01/11/2008 and has no known contamination. Based upon the available information and its proximity to the roadway corridor, this facility was assigned a **Low** CRPR.

Site 28

Targ It Tronics Inc.

7100 Technology Drive, West Melbourne, FL 32904, Approximate distance from right-of-way: 735 feet

This site is an inactive hazardous waste facility. The FDEP RCRAGN database lists that this site is closed as of 12/07/2000 and has no known contamination. Based upon the available information and its proximity to the roadway corridor, this facility was assigned a **Low** CRPR.

Site 29

Yowell Transportation Services (Currently American Door and Millwork)

7805 Ellis Road, Melbourne, FL 32904, Approximate distance from right-of-way: 270 feet

This site is an inactive hazardous waste facility. The FDEP RCRAGN database lists that this site is closed as of 06/01/2010 and has no known contamination. Based upon the available information and its proximity to the roadway corridor, this facility was assigned a **Low** CRPR.

World Class Inc.

7815 Ellis Road, Melbourne, FL 32904, Approximate distance from right-of-way: 290 feet

This site is an inactive hazardous waste facility. The FDEP RCRAGN database lists that this site is closed as of 06/01/2010 and has no known contamination. Based upon the available information and its proximity to the roadway corridor, this facility was assigned a **Low** CRPR.

Site 31

Medicomp Inc.

7845 Ellis Road, West Melbourne, FL 32904, Approximate distance from right-of-way: 115 feet

This site provides medical equipment and services to the medical field. The FDEP RCRAGN database lists that this site is a small quantity generator (SQG) of hazardous waste as of 08/23/1988 and has no known contamination. Based upon the available information and its proximity to the roadway corridor, this facility was assigned a **Low** CRPR.

Site 32

Penske Truck Leasing Company (Currently Tom Davis Construction Inc.)

7850 Ellis Road, West Melbourne, FL 32904, Approximate distance from right-of-way: 160 feet

This site was a truck leasing facility and is currently used for building construction. The FDEP RCRAGN database lists that this site is closed as of 10/02/1990 and has no known contamination. Based upon the available information and its proximity to the roadway corridor, this facility was assigned a **Low** CRPR.

Site 33

Detroit Testing Laboratory Inc.

7852 Ellis Road, Melbourne, FL 32904, Approximate distance from right-of-way: 190 feet

This site is an automotive testing laboratory. The FDEP RCRAGN database lists that this site is a small quantity generator (SQG) of hazardous waste as of 08/27/2009 and has no known contamination. Based upon the available information and its proximity to the roadway corridor, this facility was assigned a **Low** CRPR.

Mack Technologies Inc.

7505 Technology Drive, West Melbourne, FL 32904, Approximate distance from right-of-way: 1200 feet

This site is a manufacturing facility. The FDEP RCRAGN database lists that this site is a small quantity generator (SQG) of hazardous waste as of 12/20/2000 and has no known contamination. Based upon the available information and its proximity to the roadway corridor, this facility was assigned a **Low** CRPR.

Site 35

Regency Communications Inc.

7505 Technology Drive, West Melbourne, FL 32904, Approximate distance from right-of-way: 1180 feet

This site is telecommunications contractor. The FDEP RCRAGN database lists that this site is closed as of 05/31/2007 and has no known contamination. Based upon the available information and its proximity to the roadway corridor, this facility was assigned a **Low** CRPR.

Site 36

Lockheed Martin Services Inv (Currently ISO Group Inc.)

7700 Technology Drive, Melbourne, FL 32904, Approximate distance from right-of-way: 520 feet

This site is a manufacturing facility. The FDEP RCRAGN database lists that this site is a conditionally exempt small quantity generator (CES) of hazardous waste as of 07/31/1996 and has no known contamination. Based upon the available information and its proximity to the roadway corridor, this facility was assigned a **Low** CRPR.

Site 37

Florida Power & Light Brevard Service Center

7901 Ellis Road, Melbourne, FL 32904, Approximate distance from right-of-way: 360 feet

This site is a electrical utilities service center. The FDEP RCRAGN database lists that this site is a conditionally exempt small quantity generator (CES) of hazardous waste as of 01/09/1996 and has no known contamination. Based upon the available information and its proximity to the roadway corridor, this facility was assigned a **Low** CRPR.

Avasar Corp.

435 West Drive, Melbourne, FL 32904, Approximate distance from right-of-way: 420 feet

This site is a non active recycling facility. The FDEP RCRAGN database lists that this site is a non-handler of hazardous waste-Non notifier (NHR) as of 09/15/2010 and has no known contamination. Based upon the available information and its proximity to the roadway corridor, this facility was assigned a **Low** CRPR.

Site 39

iQ Valves Co. (Teknocraft, Inc.)

425 West Drive, Melbourne, FL 32904, Approximate distance from right-of-way: 460 feet

This site designs and manufactures custom valves, vacuum switches, etc. The FDEP RCRAGN database lists that this site is a conditionally exempt small quantity generator (CES) of hazardous waste as of 10/14/2010. During a Complaint Reconnaissance Inspection (CRI) conducted on 09/10/2001, FDEP detected that used machinery cooling oil was discharging onto the ground surface from 30 to 40 uncovered 55-gallon drums that were stored outside. Representative soil samples were collected and analyzed for possible contamination. According to records reviewed from the FDEP RCRAGN database, no soil contamination was reported.

During a Legacy Site Inspection conducted on 12/12/2001, FDEP issued seven (7) violations. These violations include diluting a restricted waste, improper waste handling and emergency procedures, failure to determine a hazardous waste, improper arrangements with local authorities and improper labeling of containers.

As of 09/12/2002, FDEP closed its enforcement case indicating that iQ Valves (Teknocraft Inc.) had satisfied the terms of its non-compliance. Based upon the available information and its proximity to the roadway corridor, this facility was assigned a **Low** CRPR.

Site 40

Plastics USA

360 Stan Drive, Melbourne, FL 32904, Approximate distance from right-of-way: 580 feet

The FDEP RCRAGN database lists this site as a closed, non-notifier as of 09/15/2010. FDEP conducted a Legacy Site Inspection on 11/16/1995. The inspection found that a discharge of coolant water mixed with hydraulic oil was occurring from the Plastics USA facility onto the adjacent property. Plastics USA was ordered to immediately discontinue discharging coolant water to the ground surfaces and contact the Industrial Waste section of FDEP for further advisement. At that time, FDEP requested a copy of receipts for used hydraulic oil generated at the facility and shipped off-site for recycling.

As a result of the Legacy Site Inspection conducted on 11/16/1995, FDEP issued two (2) violations including improper labeling and identification of hazardous wastes.

On a Closure Letter dated 05/16/1996, FDEP concluded that they had received all requested documentation and no further action is required by Plastics USA. Based upon the available information and its proximity to the roadway corridor, this facility was assigned a **Low** CRPR.

Site 41

Florida DMA National Guard Armory

475 South John Rodes Boulevard #3, Melbourne, FL 32904, Approximate distance from right-ofway: 210 feet

This site was a military armory. The FDEP RCRAGN database lists that this site is closed as of 08/21/2002 and has no known contamination. Based upon the available information and its proximity to the roadway corridor, this facility was assigned a **Low** CRPR.

Site 42

PAPSCO Inc.

700 South John Rodes Boulevard, Melbourne, FL 32904, Approximate distance from right-ofway: 420 feet

This site was a printing/manufacturing facility. The FDEP RCRAGN database lists that this site is a non-handler of hazardous waste (NHR) as of 11/13/2007. During Legacy Site Inspections conducted on 07/31/2001 and 08/30/2001 and a Site Inspection on 08/27/2008, FDEP issued 16 violations for this facility. FDEP detected a spill of waste ink outside of a storage shed, storage of hazardous waste in open containers, storage of hazardous waste for greater than 180 days, failure to determine a hazardous waste, improper maintenance/operation of facility and improper documentation and labeling of containers.

PAPSCO Inc. made corrective actions. According to the FDEP RCRAGN database, there is a case resulting from an inspection on 08/27/2008 that has yet to be closed. Based upon the available information and its proximity to the roadway corridor, this facility was assigned a **Low** CRPR.

Site 43

Kanthal AB Group (Currently Custom Industrial Products Inc)

360 East Drive, Melbourne, FL 32904, Approximate distance from right-of-way: 520 feet

This site is currently a manufacturing facility. No Facility/EPA ID was found and there is no known record of contamination. Based upon the available information and its proximity to the roadway corridor, this facility was assigned a **No** CRPR.

American Printworks LLC

9135 Ellis Road, Melbourne, FL 32904, Approximate distance from right-of-way: 370 feet

This site is a screen printing facility. No Facility/EPA ID was found and there is no known record of contamination. Based upon the available information and its proximity to the roadway corridor, this facility was assigned a **No** CRPR.

Site 45

Gene's Auto Repair

7723 Ellis Road #4, West Melbourne, FL 32904, Approximate distance from right-of-way: 60 feet

This site is an automobile repair facility. No Facility/EPA ID was found and there is no known record of contamination. Based upon the available information and its proximity to the roadway corridor, this facility was assigned a **No** CRPR.

Site 46

JW Austin Industries Inc.

7713 Ellis Road, Melbourne, FL 32904, Approximate distance from right-of-way: 55 feet

This site is a plastic fabrication facility. No Facility/EPA ID was found and there is no known record of contamination. Based upon the available information and its proximity to the roadway corridor, this facility was assigned a **No** CRPR.

Site 47

Hott Cars Auto Service & Sales

7709 Ellis Road, Melbourne, FL 32904, Approximate distance from right-of-way: 125 feet

This site is an automobile repair facility. No Facility/EPA ID was found and there is no known record of contamination. Based upon the available information and its proximity to the roadway corridor, this facility was assigned a **No** CRPR.

Site 48

Mark's Body Shop

7705 Ellis Road, West Melbourne, FL 32904, Approximate distance from right-of-way: 40 feet

This site is an automobile body repair facility. No Facility/EPA ID was found and there is no known record of contamination. Based upon the available information and its proximity to the roadway corridor, this facility was assigned a **No** CRPR. A photograph of facility is presented as **Photo 11** of the **Photographic Log** in **Appendix C**.

M&M Automotive

7615 Ellis Road #103, West Melbourne, FL 32904, Approximate distance from right-of-way: 140 feet

This site is an automobile repair facility. No Facility/EPA ID was found and there is no known record of contamination. Based upon the available information and its proximity to the roadway corridor, this facility was assigned a **No** CRPR.

Site 50

Dependable Air Supply LLC

7621 Ellis Road, West Melbourne, FL 32904, Approximate distance from right-of-way: 80 feet

This site is a warehouse/distribution facility. No Facility/EPA ID was found and there is no known record of contamination. Based upon the available information and its proximity to the roadway corridor, this facility was assigned a **No** CRPR.

Site 51

Oil & Lube Express

440 South Wickham Road, Melbourne, FL 32904, Approximate distance from right-of-way: 25 feet

This site is an automobile oil change facility. No Facility/EPA ID was found and there is no known record of contamination. Based upon the available information and its proximity to the roadway corridor, this facility was assigned a **No** CRPR. A photograph of facility is presented as **Photo 12** of the **Photographic Log** in **Appendix C**.

Site 52

ML Autocenter & Body Work

7614 Ellis Road, Melbourne, FL 32904, Approximate distance from right-of-way: 65 feet

This site is an automobile/automobile body repair facility. No Facility/EPA ID was found and there is no known record of contamination. Based upon the available information and its proximity to the roadway corridor, this facility was assigned a **No** CRPR.

Walker's Ellis Road Transmission & Auto Service

7622 Ellis Road, West Melbourne, FL 32904, Approximate distance from right-of-way: 90 feet

This site is an automobile repair facility. No Facility/EPA ID was found and there is no known record of contamination. Based upon the available information and its proximity to the roadway corridor, this facility was assigned a **No** CRPR. A photograph of facility is presented as **Photo** 13 of the **Photographic Log** in **Appendix C**.

Site 54

Melbourne Motorsports LLC

9105 Unit A-4 Ellis Road, West Melbourne, FL 32904, Approximate distance from right-of-way: 60 feet

This site is an automobile repair facility. No Facility/EPA ID was found and there is no known record of contamination. Based upon the available information and its proximity to the roadway corridor, this facility was assigned a **No** CRPR. A photograph of facility is presented as **Photo** 14 of the **Photographic Log** in **Appendix C**.

Site 55

Structural Composites Inc.

7705 Technology Drive, West Melbourne, FL 32904, Approximate distance from right-of-way: 170 feet

This site is a fiberglass fabrication facility. No Facility/EPA ID was found and there is no known record of contamination. Based upon the available information and its proximity to the roadway corridor, this facility was assigned a **No** CRPR.

7.0 RECOMMENDATIONS

This Contamination Screening Evaluation Report has identified 55 sites (1 High, 4 Medium, 38 Low and 12 No) within the study area that, in NES's opinion, have some risk of contamination impacts to this project. Contamination can have a significant impact on construction, particularly underground utility construction and dewatering since contaminated groundwater would require treatment, disposal and special permitting. Excessively contaminated soil would require special treatment, disposal and would not likely be used to backfill utility excavations or for surface grading.

The following provides a summary of the specific conclusions and recommendations developed for this project. These conclusions and recommendations are based on information collected as a result of the contamination screening activities presented herein.

For sites rated with a **High** CRPR (**Site 1**), a Level 2 Environmental Site Assessment is recommended prior to construction. Some of the tasks would include site visits, interviews with the property owners, historical record research and collecting water/soil samples for laboratory testing. Laboratory analysis is necessary to determine the presence and/or levels of contaminants at and in the vicinity of the site.

For all sites having a **Medium** or **Low** CRPR (Sites 2 through 43), NES further recommends that this CSER be updated for those sites if construction will occur more than one year from the date of this report. Another review of public record and other pertinent data should be performed to obtain the latest information concerning assessment or remediation activities at these sites. The public record review and the roadway design plans should be evaluated to determine if additional assessment is warranted due to significant changes in status since this report was prepared. Recommendations for future activities would be made based on the results of the additional data reviews.

For all sites having a **No** CRPR (**Sites 44** through **55**), **NES** further recommends that these sites be revisited prior to the roadway construction to determine if higher quantities or new types, if any, of hazardous material have been introduced to them or if recent incidents, such as a change in type of business, may indicate a higher potential for encountering contamination.

NES recommends that surveys for asbestos and other potentially hazardous building materials be conducted prior to acquisition of any existing structures. Additionally, all hazardous building materials should be characterized and disposed of in accordance with existing applicable local, state and federal requirements.

Potential contaminated sites, within or near proposed roadway corridor, have been identified and evaluated. Prior to roadway construction, further site assessment is recommended to be performed to the degree necessary to determine levels of contamination and if necessary, evaluate options to remediate along with the associated costs. Resolution of problems associated with contamination will be coordinated with appropriate regulatory agencies and, prior to construction, appropriate action will be taken where applicable.

8.0 CLOSURE

It is our opinion that a complete environmental assessment of potentially contaminated facilities be conducted prior to final design.

Professional judgments expressed herein are based on the facts currently available within the limits of the existing data from FDEP, EPA and the scope of work. To the extent that more definite conclusions are desired than are warranted by the currently available facts, it is specifically **NES's** intent that the conclusions and recommendations made herein are intended as guidance.

Environmental Protection Agency (EPA) Database April 2011

Florida Department of Environmental Protection (FDEP) Database April 2011

Florida Department of Environmental Protection, Florida Sites Summary List, April 2011

Environmental Protection Agency, Emergency Response Notification System, April 2011

Florida Department of Environmental Protection, *Storage Tank Contamination Report*, April 2011

Florida Department of Environmental Protection, *Leaking Storage Tank Contamination Report*, April 2011

Florida Department of Environmental Protection, *Resource Conservation and Recovery Information System Generators*, April 2011

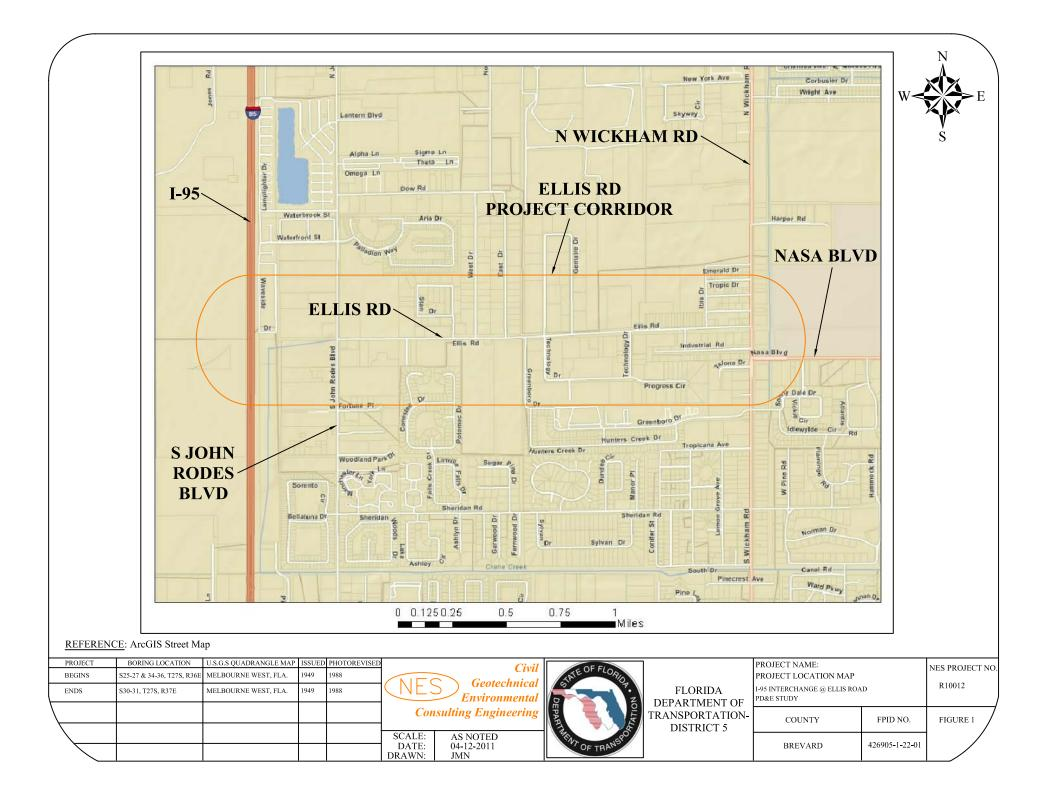
Firstsearch[™] Technology Corporation, April 2011

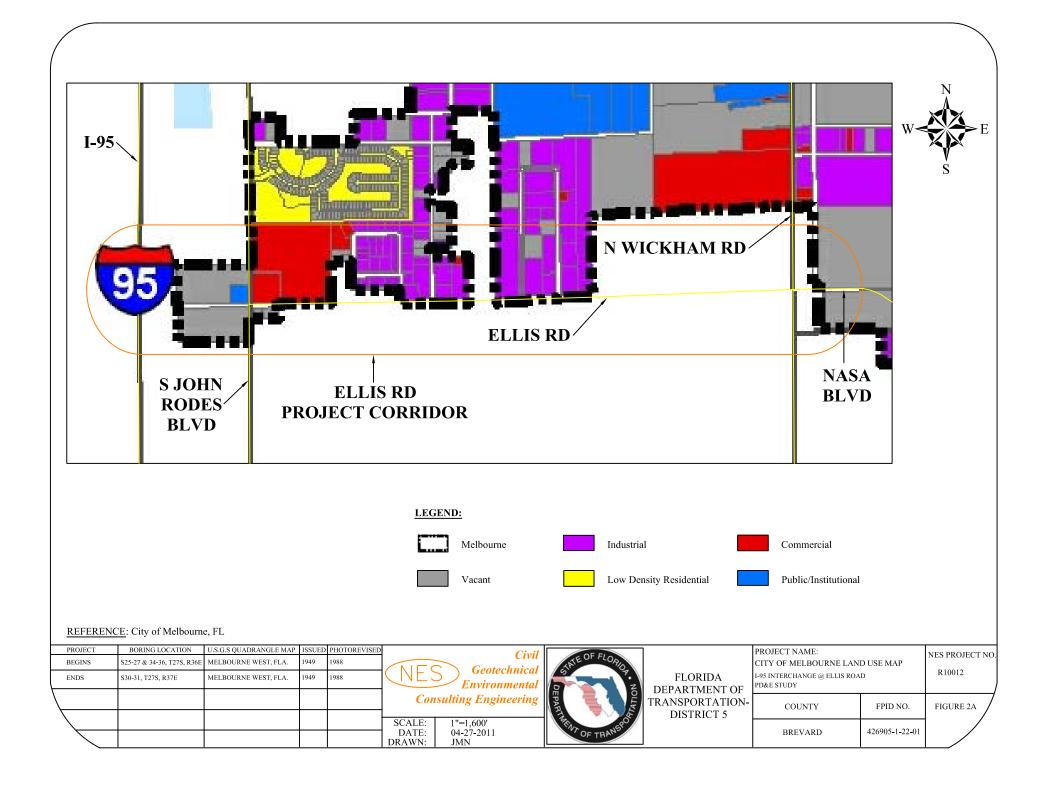
Historical Aerial Photographs, United States Department of Agriculture

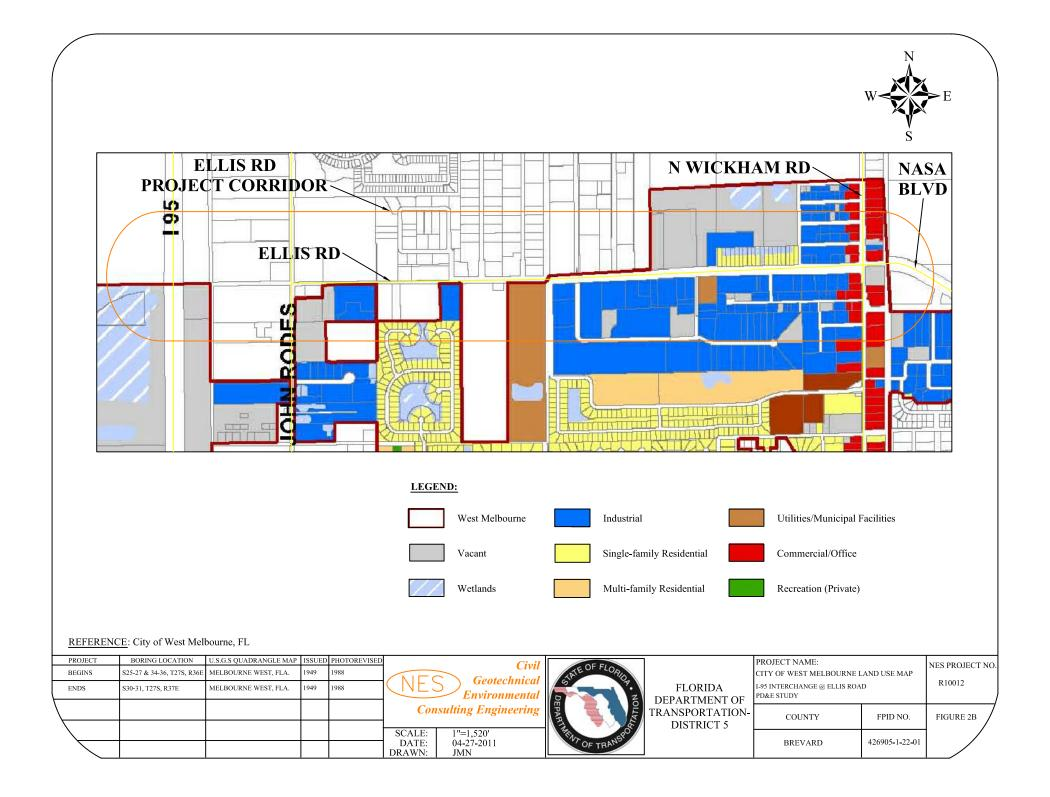
Historical Aerial Photographs, United States Geological Survey

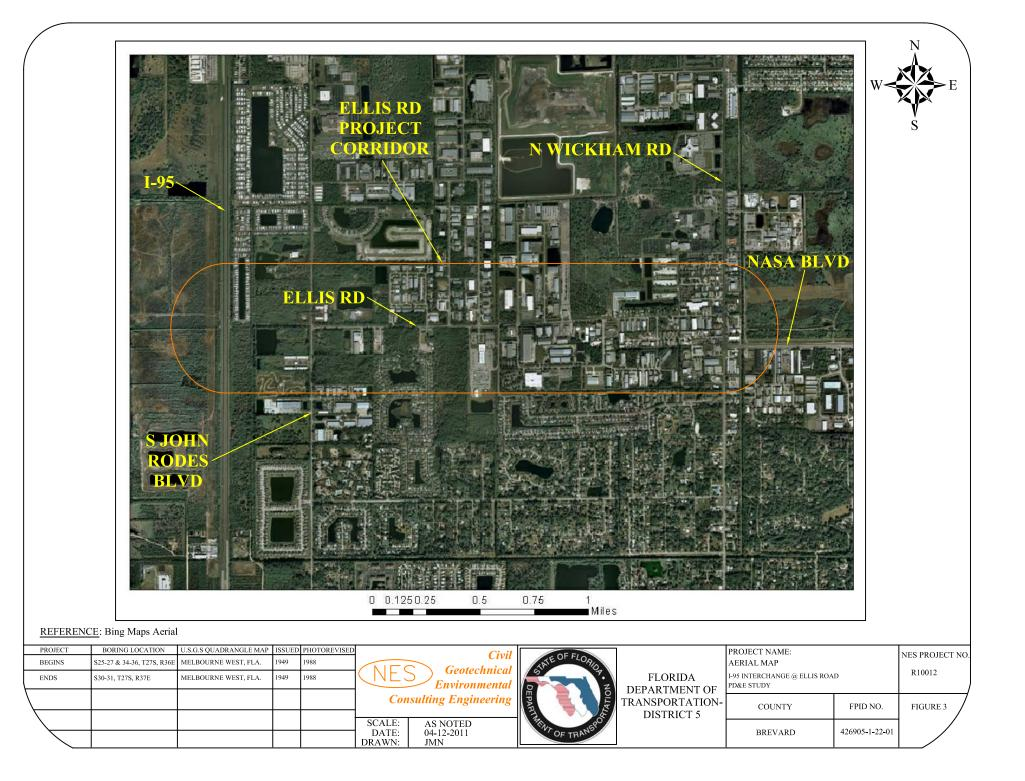
APPENDIX A

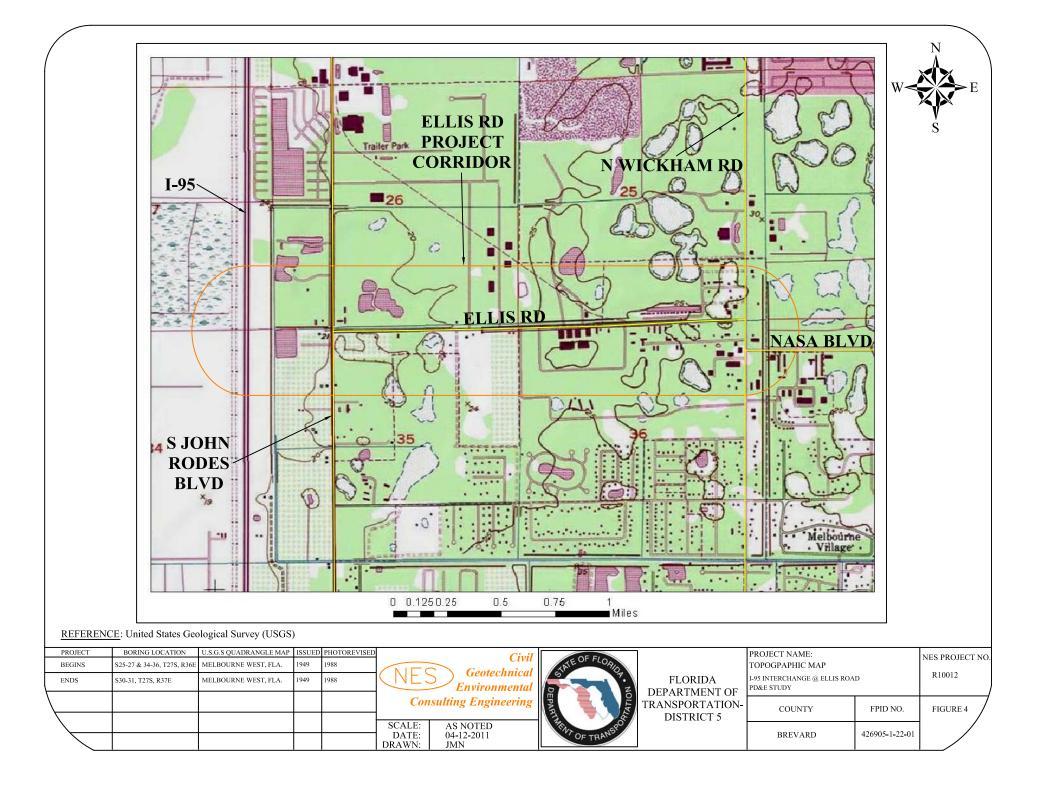
Figure 1—Project Location MapFigure 2A—City of Melbourne Land Use MapFigure 2B—City of West Melbourne Land Use MapFigure 3—Aerial MapFigure 4—Topographic MapFigure 5—Soils Map

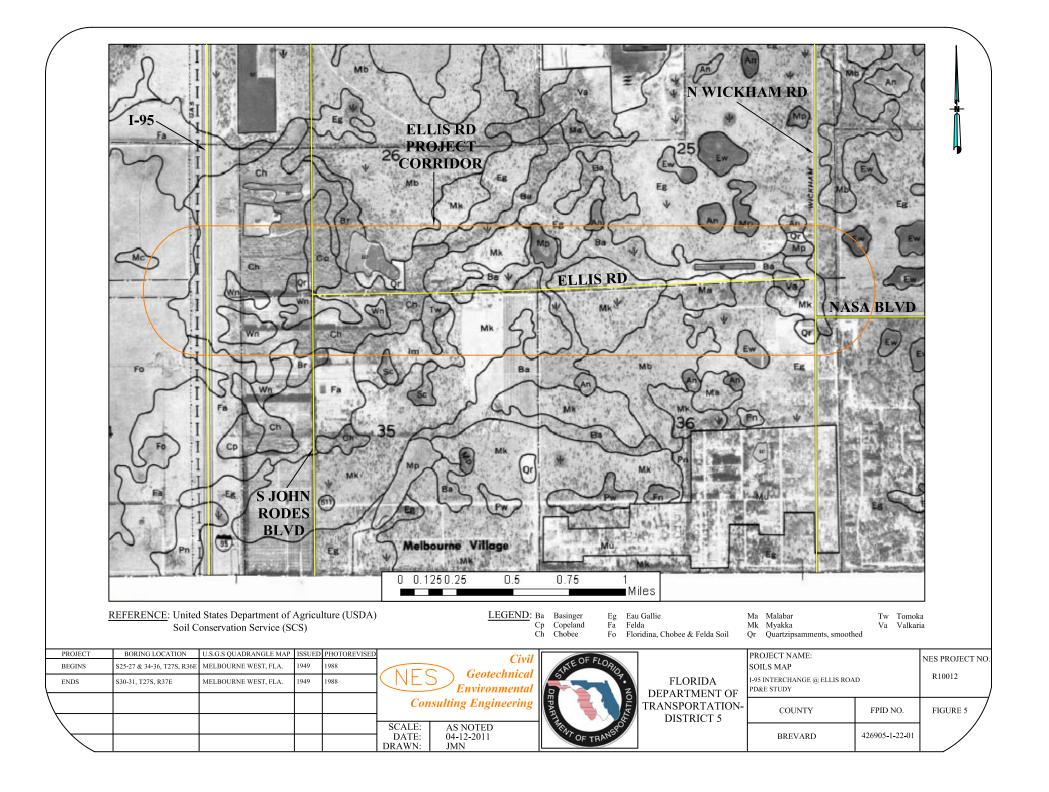








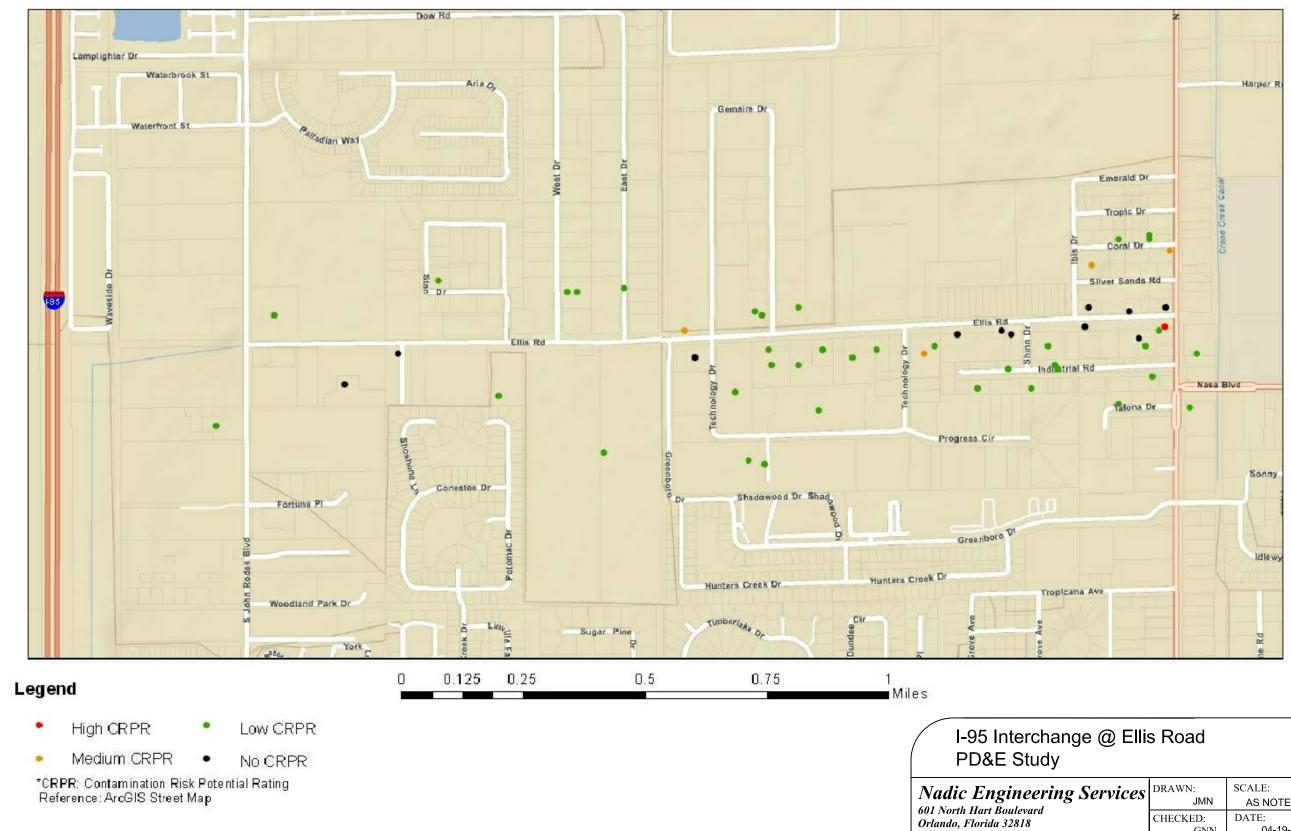




APPENDIX B

- Figure 6 Potential Contamination Sites
- Table 2—Potential Contamination Sites
- Table 3—Historical Aerial Imagery Review Summary

Potential Contamination Sites





ng Services	DRAWN:	SCALE:	PROJECT NO.		
	JMN	AS NOTED	R10012		
	CHECKED: GNN	DATE: 04-19-11	FIGURE NO. 6		

SITE NO.	FACILITY NAME	ADDRESS	FACILITY ID/EPA ID	DATABASE TYPE ¹	DISTANCE (FT) ²	STORAGE TANKS (Y/N)	POTENTIAL CONTAMINANTS	FACILITY TYPE	FACILITY STATUS	CLEANUP EFFORTS	CONTAMINATION RISK POTENTIAL RATING (CRPR)
1	Sunrise Food Mart #43	450 S. Wickham Rd., West Melbourne, FL 32904	8521094	STCM	50	Yes	Petroleum	Retail station	Closed	Ongoing, pending petroleum cleanup	High
2	Southern Bell 33053	7747 Ellis Rd., Melbourne, FL 32904	8520408	STCM	220	Yes	Petroleum	Fuel user/Non- retail	Closed	Completed as of 10/02/2010	Medium
3	Rayco Enterprises Inc.	8000 Ellis Rd., Melbourne, FL 32904	8732659	STCM	50	Yes	No record	Agricultural	Closed	Completed as of 09/21/2008	Medium
4	Sam Discount Beverage	370 S. Wickham Rd., Melbourne, FL 32904	8521068	STCM	550	Yes	Petroleum	Retail station	Open	Completed as of 02/03/2002	Medium
5	Auto Salvage Unlimited	7629 Coral Dr., West Melbourne, FL 32904	FLR000084301	RCRAGN	470	Yes	Petroleum, motor oil, ethylene glycol, ethylbenzene, total xylene, 1-methylnaphthalene, naphthalene, arsenic	Hazardous Waste	Conditionally exempt small quantity generator-Non notifier as of 12/12/2001	Completed as of 10/15/2004	Medium
6	Highway Hi-Fi	515 S. Wickham Rd., Melbourne, FL 32904	8627800	STCM	385	Yes	Petroleum	Fuel user/Non- retail	Closed	No known contamination	Low
7	Laundry Delivered	7801 Ellis Rd., Melbourne, FL 32904	9811050	STCM	150	Yes	No record	Drycleaner	Closed	No known contamination	Low
8	Champion Contracting of Central Florida	9065 Ellis Rd., West Melbourne, FL 32904	9802455	STCM	425	Yes	Petroleum	Fuel user/Non- retail	Open	No known contamination	Low
9	Tom Davis Construction Inc.	7850 Ellis Rd., Melbourne, FL 32904	8627943	STCM	180	Yes	Petroleum	Fuel user/Non- retail	Closed	No known contamination	Low
10	7-11 Food Store #32372	605 S. Wickham Rd., West Melbourne, FL 32904	9800886	STCM	800	Yes	Petroleum	Retail station	Open	No known contamination	Low
11	Florida Power & Light Brevard Service Center	9001 Ellis Rd., Melbourne, FL 32904	9800061	STCM	1000	Yes	Petroleum	Fuel user/Non- retail	Open	No known contamination	Low
12	Moxley Construction	7619 Coral Dr., West Melbourne, FL 32904	8841220	STCM	720	Yes	Petroleum	Fuel user/Non- retail	Closed	No known contamination	Low
13	DBA Systems Inc.	7301 Ellis Rd., West Melbourne, FL 32904	FLD981924640	RCRAGN	100	No	No record	Hazardous Waste	Closed as of 04/29/2008	No known contamination	Low

Table 2: Potential Contamination Sites

¹STCM: State Storage Tank and Petroleum Contamination Monitoring

RCRAGN: Resource Conservation Recovery Act Generator

²Distance provided is from the nearest potential contaminated site to proposed project corridor.

SITE NO.	FACILITY NAME	ADDRESS	FACILITY ID/EPA ID	DATABASE TYPE ¹	DISTANCE (FT) ²	STORAGE TANKS (Y/N)	POTENTIAL CONTAMINANTS	FACILITY TYPE	FACILITY STATUS	CLEANUP EFFORTS	CONTAMINATION RISK POTENTIAL RATING (CRPR)
14	Trans Plus Inc.	7615 Ellis Rd. Suite 106, West Melbourne, FL 32904	FLR000048298	RCRAGN	200	No	No record	Hazardous Waste	Small quantity generator as of 09/11/1998	No known contamination	Low
15	Finishmaster	7025 Industrial Rd., West Melbourne, FL 32904	FLR000068353	RCRAGN	520	No	No record	Hazardous Waste	Conditionally exempt small quantity generator as of 08/24/2000	No known contamination	Low
16	United Recyclers Inc.	7350 Talona Dr. Unit E, West Melbourne, FL 32904	FLR000010819	RCRAGN	760	No	No record	Hazardous Waste	Non-handler of hazardous waste as of 11/28/1995	No known contamination	Low
17	Colour Printing	7608 Coral Dr., West Melbourne, FL 32904	FLD984263087	RCRAGN	720	No	No record	Hazardous Waste	Non-handler of hazardous waste as of 06/04/1994	No known contamination	Low
18	All Pro Auto Center	7608 Coral Dr., West Melbourne, FL 32904	FLD984256818	RCRAGN	720	No	Petroleum, motor oil, ethylene glycol	Hazardous Waste	Conditionally exempt small quantity generator as of 04/20/1993	No known contamination	Low
19	Kitchen Designs By Joan E Robbins	7690 Industrial Rd., West Melbourne, FL 32904	FLR000056424	RCRAGN	400	No	No record	Hazardous Waste	Conditionally exempt small quantity generator as of 05/12/1999	No known contamination	Low
20	J&S Corvettes	7630 Industrial Rd., West Melbourne, FL 32904	FLD984229658	RCRAGN	400	No	Petroleum, motor oil, ethylene glycol, paint	Hazardous Waste	Small quantity generator as of 02/10/1992	No known contamination	Low
21	Buckman's Auto Care Inc.	7707 Ellis Rd., West Melbourne, FL 32904	FLD984256800	RCRAGN	110	No	Petroleum, motor oil, ethylene glycol, paint	Hazardous Waste	Conditionally exempt small quantity generator as of 04/19/2010	No known contamination	Low
22	Sharpes Body Shop Inc.	7731 Industrial Rd., West Melbourne, FL 32904	FLD982161671	RCRAGN	590	No	Petroleum, motor oil, ethylene glycol, paint	Hazardous Waste	Small quantity generator as of 05/05/1988	No known contamination	Low
23	Amertron Inc.	7736 Industrial Rd., West Melbourne, FL 32904	FLD981921158	RCRAGN	400	No	No record	Hazardous Waste	Closed as of 04/29/2008	No known contamination	Low
24	Florida Sheet Metal Specialists	7791 Industrial Rd., West Melbourne, FL 32904	FLD982174583	RCRAGN	600	No	No record	Hazardous Waste	Small quantity generator as of 03/15/1989	No known contamination	Low

¹RCRAGN: Resource Conservation Recovery Act Generator ²Distance provided is from the nearest potential contaminated site to proposed project corridor.

SITE NO.	FACILITY NAME	ADDRESS	FACILITY ID/EPA ID	DATABASE TYPE ¹	DISTANCE (FT) ²	STORAGE TANKS (Y/N)	POTENTIAL CONTAMINANTS	FACILITY TYPE	FACILITY STATUS	CLEANUP EFFORTS	CONTAMINATION RISK POTENTIAL RATING (CRPR)
25	Bellsouth Mlbrflmv 33053	7747 Ellis Rd., Melbourne, FL	FLD982103640	RCRAGN	190	No	No record	Hazardous Waste	Conditionally exempt small quantity generator as of 02/17/1997	No known contamination	Low
26	Hills Inc.	7775 Ellis Rd., West Melbourne, FL 32904	FL0000904375	RCRAGN	150	No	Sodium hydroxide, ferric chloride, naptha	Hazardous Waste	Small quantity generator as of 12/20/2006	No known contamination	Low
27	Pilot Fibers Corp.	7789 Ellis Rd., West Melbourne, FL 32904	FLD982081655	RCRAGN	230	Yes	No record	Hazardous Waste	Closed as of 01/11/2008	No known contamination	Low
28	Targ It Tronics Inc.	7100 Technology Dr., West Melbourne, FL 32904	FLD984241877	RCRAGN	735	No	No record	Hazardous Waste	Closed as of 12/07/2000	No known contamination	Low
29	Yowell Transporation Services	7805 Ellis Rd., Melbourne, FL 32904	FLD055743850	RCRAGN	270	No	No record	Hazardous Waste	Closed as of 06/01/2010	No known contamination	Low
30	World Class Inc.	7815 Ellis Rd., Melbourne, FL 32904	FLD981757560	RCRAGN	290	No	No record	Hazardous Waste	Closed as of 06/01/2010	No known contamination	Low
31	Medicomp Inc.	7845 Ellis Rd., West Melbourne, FL 32904	FLD981471865	RCRAGN	115	No	No record	Hazardous Waste	Small quantity generator as of 08/23/1988	No known contamination	Low
32	Penske Truck Leasing Company	7850 Ellis Rd., West Melbourne, FL 32904	FLD982084691	RCRAGN	160	No	Petroleum, motor oil, ethylene glycol	Hazardous Waste	Closed as of 10/02/1990	No known contamination	Low
33	Detroit Testing Laboratory Inc.	7852 Ellis Rd., Melbourne, FL 32904	FLR000160325	RCRAGN	190	No	No record	Hazardous Waste	Small quantity generator as of 08/27/2009	No known contamination	Low
34	Mack Technologies Inc.	7505 Technology Dr., West Melbourne, FL 32904	FLR000071324	RCRAGN	1200	No	No record	Hazardous Waste	Small quantity generator as of 12/20/2000	No known contamination	Low
35	Regency Communications Inc.	7505 Technology Dr., West Melbourne, FL 32904	FLD067857110	RCRAGN	1180	No	No record	Hazardous Waste	Closed as of 05/31/2007	No known contamination	Low
36	Lockheed Martin Services Inv	7700 Technology Dr., Melbourne, FL 32904	FLD982092686	RCRAGN	520	No	No record	Hazardous Waste	Conditionally exempt small quantity generator as of 07/31/1996	No known contamination	Low

¹RCRAGN: Resource Conservation Recovery Act Generator ²Distance provided is from the nearest potential contaminated site to proposed project corridor.

SITE NO.	FACILITY NAME	ADDRESS	FACILITY ID/EPA ID	DATABASE TYPE ¹	DISTANCE (FT) ²	STORAGE TANKS (Y/N)	POTENTIAL CONTAMINANTS	FACILITY TYPE	FACILITY STATUS	CLEANUP EFFORTS	CONTAMINATION RISK POTENTIAL RATING (CRPR)
37	Florida Power & Light Brevard Service Center	7901 Ellis Rd., Melbourne, FL 32904	FLR000011643	RCRAGN	360	No	No record	Hazardous Waste	Conditionally exempt small quantity 01/09/1996	No known contamination	Low
38	Avasar Corp.	435 West Dr., Melbourne, FL 32904	FLR000169615	RCRAGN	420	No	No record	Hazardous Waste	Non-handler of hazardous waste-Non notifier as of 09/15/2010	No known contamination	Low
39	iQ Valves Co. (Technocraft Inc.)	425 West Dr., Melbourne, FL 32904	FLR000072272	RCRAGN	460	No	Machine cooling oil	Hazardous Waste	Conditionally exempt small quantity 10/14/2010	No known contamination	Low
40	Plastics USA	360 Stan Dr., Melbourne, FL 32904	FLR000012211	RCRAGN	580	No	Hydraulic oil	Hazardous Waste	Closed-Non notifier as of 09/15/2010	No known contamination	Low
41	Florida DMA National Guard Armory	475 S. John Rodes Blvd. #3, Melbourne, FL 32904	FL0000360529	RCRAGN	210	No	No record	Hazardous Waste	Closed as of 08/21/2002	No known contamination	Low
42	PAPSCO Inc.	700 S. John Rodes Blvd., Melbourne, FL 32904	FLR000046748	RCRAGN	420	No	Printing ink	Hazardous Waste	Non-handler of hazardous waste as of 11/13/2007	No known contamination	Low
43	Kanthal AB Group	360 East Dr., Melbourne, FL 32904	FLD9821113177	RCRANLR	520	No	No record	Hazardous Waste	Closed as of 02/24/2000	No known contamination	Low
44	American Printworks LLC	9135 Ellis Rd., Melbourne, FL 32904	No record	No record	370	No	Printing ink	Screen Printing	Open	No known contamination	No
45	Gene's Auto Repair	7723 Ellis Rd. #4, West Melbourne, FL 32904	No record	No record	60	No	Petroleum, motor oil, ethylene glycol	Auto repair	Open	No known Contamination	No
46	JW Austin Industries Inc.	7713 Ellis Rd., Melbourne, FL 32904	No record	No record	55	No	Machine cooling oil	Plastic fabrication	Open	No known contamination	No
47	Hott Cars Auto Service & Sales	7709 Ellis Rd., West Melbourne, FL 32904	No record	No record	125	No	Petroleum, motor oil, ethylene glycol	Auto repair	Open	No known contamination	No
48	Mark's Body Shop	7705 Ellis Rd., West Melbourne, FL 32904	No record	No record	40	No	Petroleum, motor oil, ethylene glycol	Auto body repair	Open	No known contamination	No
49	M&M Automotive	7615 Ellis Rd. #103, West Melbourne, FL 32904	No record	No record	140	No	Petroleum, motor oil, ethylene glycol	Auto repair	Open	No known contamination	No
50	Dependable Air Supply LLC	7621 Ellis Rd., West Melbourne, FL 32904	No record	No record	80	No	No record	Warehouse	Open	No known contamination	No
51	Oil & Lube Express	440 S. Wickham Rd., Melbourne, FL 32904	No record	No record	25	No	Petroleum, motor oil, ethylene glycol	Auto oil change	Open	No known contamination	No

¹RCRAGN: Resource Conservation Recovery Act Generator RCRANLR: Resource Conservation and Recovery Act No Longer Regulated ²Distance provided is from the nearest potential contaminated site to proposed project corridor.

SITE NO.	FACILITY NAME	ADDRESS	FACILITY ID/EPA ID	DATABASE TYPE	DISTANCE (FT) ¹	STORAGE TANKS (Y/N)	POTENTIAL CONTAMINANTS	FACILITY TYPE	FACILITY STATUS	CLEANUP EFFORTS	CONTAMINATION RISK POTENTIAL RATING (CRPR)
52	ML Autocenter & Body Work	7614 Ellis Rd., West Melbourne, FL 32904	No record	No record	65	No	Petroleum, motor oil, ethylene glycol	Auto/Auto body repair	Open	No known contamination	No
53	Walker's Ellis Rd. Transmission & Auto Service	7622 Ellis Rd., West Melbourne, FL 32904	No record	No record	90	No	Petroleum, motor oil, ethylene glycol	Auto repair	Open	No known contamination	No
54	Melbourne Motorsports LLC	9105 Ellis Rd. Unit A- 4, West Melbourne, FL 32904	No record	No record	60	No	Petroleum, motor oil, ethylene glycol	Auto repair	Open	No known contamination	No
55	Structural Composites Inc.	7705 Technology Dr., West Melbourne, FL 32904	No record	No record	170	No	Fiberglass resins and catalysts	Custom fiberglass	Open	No known contamination	No

¹Distance provided is from the nearest potential contaminated site to proposed project corridor.

Reynolds, Smith & Hills, Inc. (RS&H)

Contamination Screening Evaluation Report I-95 Interchange @ Ellis Road; PD&E Study NES Project No. R10012


YEAR	SECTION	TOWNSHIP	RANGE	SCALE	PHOTO LOG #	PHOTO QUALITY ¹	DESCRIPTION
1943	25-27, 34- 36 & 30-31	27 South	36 & 37 East	Unknown	1	Poor	The photo shows no signs of development within the project vicinity. Aurora Road (County Road 511) is visible in the northern portion of the image.
1950	25-27, 34- 36 & 30-31	27 South	36 & 37 East	1:60,000	2	Poor	Melbourne airport is visible just east of the project corridor. No roads or development are apparent in the project vicinity.
1958	25-27, 34- 36 & 30-31	27 South	36 & 37 East	Unknown	3	Fair	Ellis and Wickham Rds. are visible in this photo. However, the roads do not appear to be paved. Emerald, Tropic, Coral, Lake Ibis and Silver Sands Drives (unpaved) are visible at the corner of Ellis and Wickham Rds. No other signs of development are apparent within the project corridor.
1969	25-27, 34- 36 & 30-31	27 South	36 & 37 East	Unknown	4	Fair	South John Rodes Blvd. and I-95 appear in this photo. More development is apparent close to the corner of Ellis and Wickham Rds. and also towards the corner of Ellis Rd. and South John Rodes Blvd. South John Rodes Blvd. and Ellis Rd. do not appear to be paved.
1979	25-27, 34- 36 & 30-31	27 South	36 & 37 East	Unknown	5	Fair	Roads adjacent to Ellis Rd. on the north side are visible. Development continues to grow in the Eastern (Ellis & Wickham Rds.) and the Western portions (S. John Rodes Blvd. & Ellis Rd.) of the project corridor, especially in the Southeastern portion. 19 residential parcels just west of Lake Ibis Dr. are visible. Ellis Road appears to be a paved in this photograph.
1994	25-27, 34- 36 & 30-31	27 South	36 & 37 East	1"=840'	6	Good	Development is apparent in the majority of the project corridor. Residential parcels are observed on the north side of Ellis Road just west of Lake Ibis Drive. The majority of the south side of Ellis Road is commercially developed. Stormwater ponds are visible in the vicinity of the project corridor.
2010	25-27, 34- 36 & 30-31	27 South	36 & 37 East	1"=995'	7	Good	Heavy commercial development is apparent throughout the project corridor. They are very few vacant lots remaining. Stormwater ponds and construction borrow pits are visible in the vicinity of the project corridor.

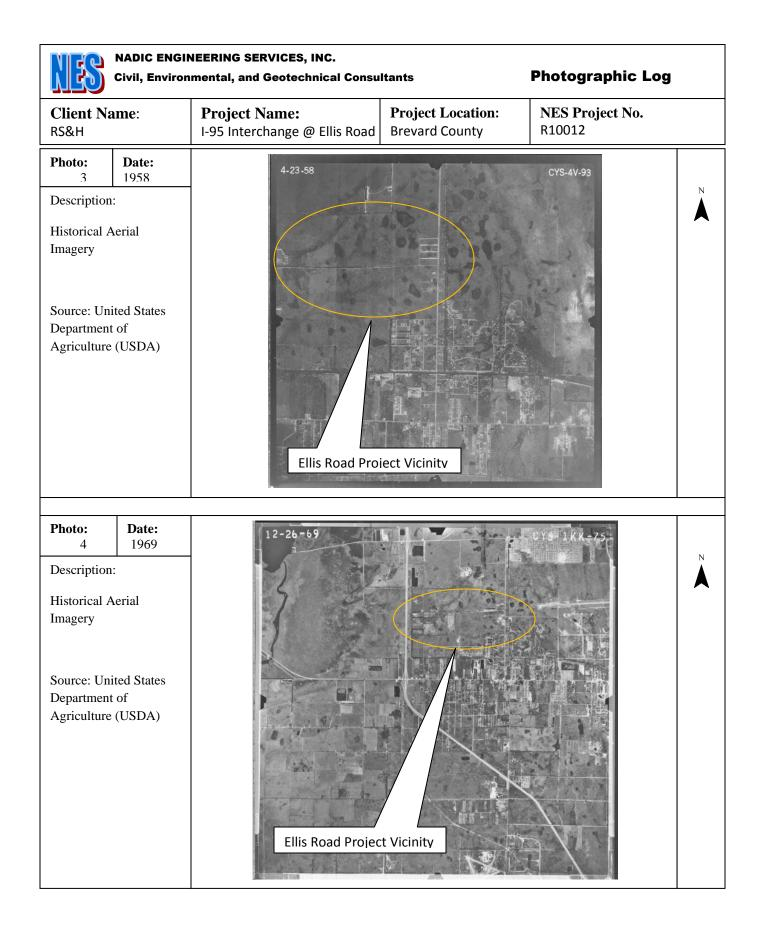
Table 3: Historical Aerial Imagery Review Summary


¹: Fair or poor photo quality indicates that the photographs were grainy, dark or washed out, or of such a scale that details were not apparent.

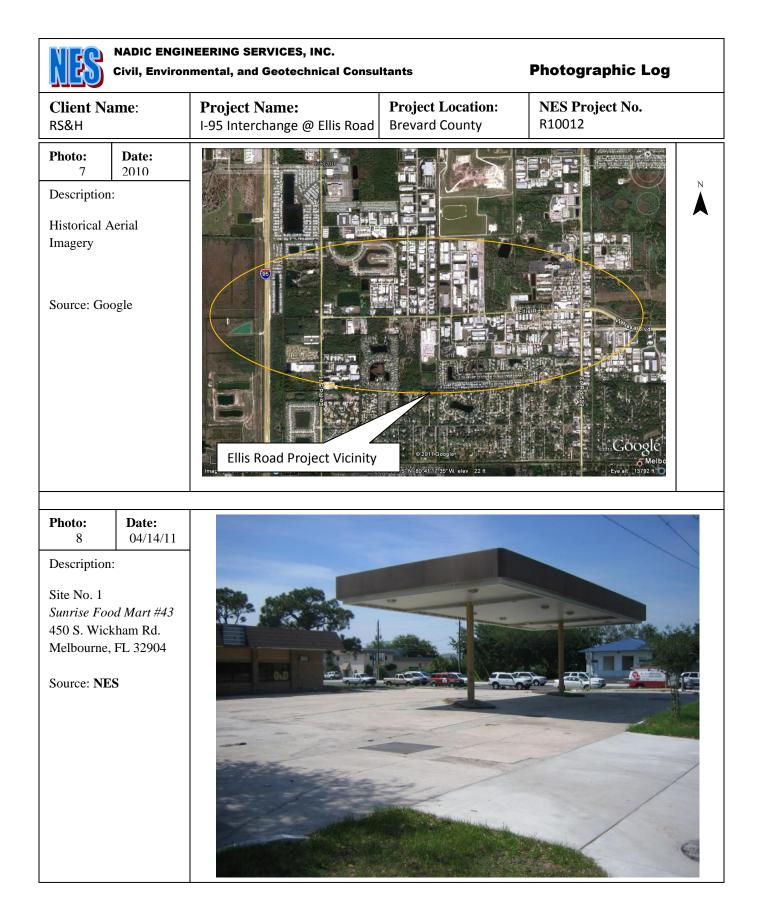
APPENDIX C

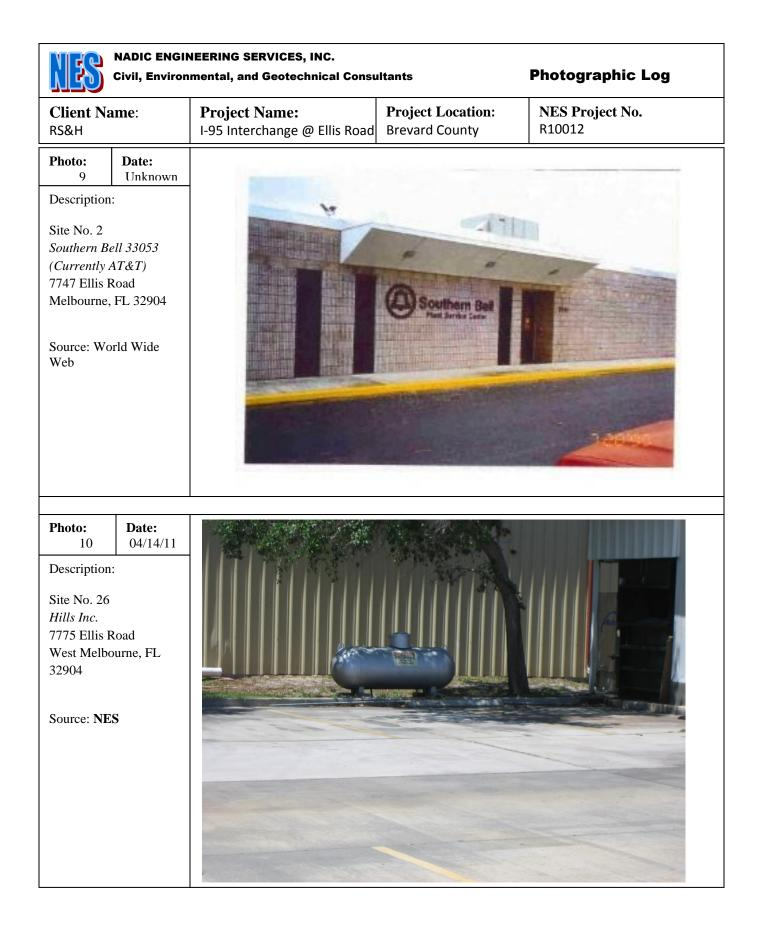
Photographic Log















APPENDIX D

Environmental FirstSearchTM Report

FirstSearch Technology Corporation

Environmental FirstSearch^{^{TM}} Report

Target Property:

I-95 @ ELLIS ROAD

MELBOURNE FL 32904

Job Number: R10012

PREPARED FOR:

Nadic Engineering Services, Inc

601 N Hart Blvd

Orlando, FL 32818

04-28-11



Tel: (407) 265-8900

Fax: (407) 265-8904

Environmental FirstSearch is a registered trademark of FirstSearch Technology Corporation. All rights reserved.

Target Site: I-95 @ ELLIS ROAD

MELBOURNE FL 32904

FirstSearch Summary

DatabaseSelUpdatedRadiusSite1/81/41/21/2>ZIPTOTALS										
NDI	NZ	04 01 11	1.00	0	0	0	0	0	0	0
NPL	Y	04-01-11	1.00	0	0	0	0	0	0	0
NPL Delisted	Y	04-01-11	1.00	0	0	0	0	0	0	0
CERCLIS	Y	03-31-11	1.00	0	0	0	0	0	0	0
NFRAP	Y	03-31-11	0.25	0	0	0	-	-	2	2
RCRA COR ACT	Y	03-10-11	0.50	0	0	0	1	-	0	1
RCRA TSD	Y	03-10-11	0.50	0	0	0	1	-	0	1
RCRA GEN	Y	03-10-11	0.50	1	22	15	22	-	6	66
RCRA NLR	Y	03-10-11	0.50	1	14	16	23	-	4	58
Federal Brownfield	Y	03-01-11	0.25	0	0	0	-	-	0	0
ERNS	Y	04-18-11	0.50	0	6	0	4	-	10	20
Tribal Lands	Y	12-01-05	0.25	0	0	0	-	-	3	3
State/Tribal Sites	Y	11-15-10	0.25	0	0	0	-	-	0	0
State Spills 90	Y	04-04-11	0.50	0	1	0	3	-	4	8
State Spills 80	Y	09-01-01	0.50	0	2	1	1	-	1	5
State/Tribal LUST	Y	04-04-11	0.50	0	3	1	4	-	4	12
State/Tribal UST/AST	Y	04-04-11	0.25	0	7	8	-	-	7	22
State/Tribal EC	Y	03-17-11	0.25	0	0	0	-	-	0	0
State/Tribal IC	Y	03-17-11	0.50	0	0	0	0	-	0	0
State/Tribal VCP	Y	NA	0.50	0	0	0	0	-	0	0
State/Tribal Brownfields	Y	02-07-11	0.50	0	0	0	0	-	0	0
TRIS	Y	03-03-11	0.25	0	1	2	-	-	0	3
Releases	Y	04-18-11	0.50	0	0	0	0	-	0	0
State Other	Y	11-02-10	0.50	0	0	0	0	-	0	0
Federal IC/EC	Ŷ	02-07-11	0.50	0	0	0	0	-	0	0
- TOTALS -				2	56	43	59	0	41	201

Due to the limitations, constraints, inaccuracies and incompleteness of government information and computer mapping data currently available to FirstSearch Technology Corp., certain conventions have been utilized in preparing the locations of all federal, state and local agency sites residing in FirstSearch Technology Corp.'s databases. All EPA NPL and state landfill sites are depicted by a rectangle approximating their location and size. The boundaries of the rectangles represent the eastern and western most longitudes; the northern and southern most latitudes. As such, the mapped areas may exceed the actual areas and do not represent the actual boundaries of these properties. All other sites are depicted by a point representing their approximate address location and make no attempt to represent the actual areas of the associated property. Actual boundaries and locations of individual properties can be found in the files residing at the agency responsible for such information.

Waiver of Liability

Although FirstSearch Technology Corp. uses its best efforts to research the actual location of each site, FirstSearch Technology Corp. does not and can not warrant the accuracy of these sites with regard to exact location and size. All authorized users of FirstSearch Technology Corp.'s services proceeding are signifying an understanding of FirstSearch Technology Corp.'s searching and mapping conventions, and agree to waive any and all liability claims associated with search and map results showing incomplete and or inaccurate site locations.

Environmental FirstSearch Site Information Report

Request Date: Requestor Name Standard:	04-28-11 Godwin Nr LINEAR	nadi	Search Type Job Number <mark>Filtered Rep</mark>	2.21 mile(s) R10012
	Target Site:	I-95 @ ELLIS ROAD MELBOURNE FL 32904		
		Demographics	5	
Sites: 201		Non-Geocoded: 41	Рори	ilation: NA
Radon: NA				
		Site Location		
De	grees (Decimal)	Degrees (Min/Sec)		<u>UTMs</u>
Longitude:	-80.689537	-80:41:22	Easting:	530498.141
Latitude:	28.099311	28:5:58	Northing:	3108070.444
Elevation:	N/A		Zone:	17
		Comment		
Comment:				

Additional Requests/Services

Adjacent ZIP Codes: 0.5	Mile(s)	Services:		
ZIP Code City Name	ST Dist/Dir Sel		Requested? Date	
32901 MELBOURNE 32934 MELBOURNE	FL 0.00 Y FL 0.00 Y	Fire Insurance Maps	No	
32935 MELBOURNE	FL 0.42 NW N	Aerial Photographs Historical Topos	No No	
		City Directories Title Search/Env Liens	No No	
		Municipal Reports	No	
		Online Topos	No	

Tar	get Propert	y: I-95 @ ELLIS ROAD MELBOURNE FL 32904	JOB: R10	0012		
TOTAL:	201	GEOCODED: 160	NON GEOCODED: 41	SELE	CTED:	0
Map ID	DB Type	Site Name/ID/Status	Address	Dist/Dir	ElevDiff	Page No.
1	RCRANLR	BUCKMANS AUTO CARE INC FLD984256800/NLR	7707 ELLIS RD MELBOURNE FL 32904	0.00	N/A	1
1	RCRAGN	BUCK-MANS AUTO CARE INC FLD984256800/VGN	7707 ELLIS RD MELBOURNE FL 32904	0.00	N/A	2
2	RCRAGN	IQ VALVES CO FLR000072272/VGN	425 W DR MELBOURNE FL 32904	0.01 NW	N/A	4
3	ERNS	WELDING, PIPEFITTING, AND FENC NRC-558967/STORAGE TANK	8000 ELLIS RD MELBOURNE FL 32904	0.01 NW	N/A	6
4	RCRANLR	DBA SYSTEMS INC FLD981924640/NLR	7301 ELLIS RD MELBOURNE FL 32904	0.02 SE	N/A	8
4	ERNS	BLN 413056/FIXED FACILITY	7301 ELLIS RD MELBOURNE FL 32904	0.02 SE	N/A	9
4	RCRAGN	DBA SYSTEMS INC FLD981924640/SGN	7301 ELLIS RD MELBOURNE FL 32904	0.02 SE	N/A	10
5	RCRAGN	PILOT FIBERS CORP FLD982081655/SGN	7789 ELLIS RD MELBOURNE FL 32904	0.02 SE	N/A	11
5	RCRANLR	PILOT FIBERS CORP FLD982081655/NLR	7789 ELLIS RD MELBOURNE FL 32904	0.02 SE	N/A	12
6	UST	TOM DAVIS CONSTRUCTION INC 058627943/CLOSED	7850 ELLIS RD MELBOURNE FL 32904	0.02 SE	N/A	13
6	RCRANLR	PENSKE TRUCK LEASING CO FLD982084691/NLR	7850 ELLIS RD MELBOURNE FL 32904	0.02 SE	N/A	14
7	ERNS	YOWELL TRANSPORTATION 8866/UNKNOWN	7805 ELLIS RD MELBOURNE FL 32904	0.02 SE	N/A	15
8	LUST	RAYCO ENTERPRISES INC 058732659/FACILITY CLOSED	8000 ELLIS RD MELBOURNE FL 32904	0.02 SE	N/A	16
8	UST	RAYCO ENTERPRISES INC 058732659/CLOSED	8000 ELLIS RD MELBOURNE FL 32904	0.02 SE	N/A	17
8	SPILLS	RAYCO ENTERPRISES INC 058732659/CLOSED	8000 ELLIS RD MELBOURNE FL 32904	0.02 SE	N/A	19
9	UST	CHAMPION CONTRACTING OF CENTRA 059802455/OPEN	9065 ELLIS RD MELBOURNE FL 32904	0.02 SE	N/A	21
10	UST	FL POWER and LIGHT BREVARD SRV 059800061/OPEN	7901 ELLIS RD MELBOURNE FL 32904	0.02 SE	N/A	23
11	RCRANLR	FPL BREVARD SERVICE CENTER FLR000011643/NLR	7901 ELLIS RD MELBOURNE FL 32904	0.03 SE	N/A	24
11	RCRAGN	FPL - BREVARD SERVICE CENTER FLR000011643/VGN	7901 ELLIS RD MELBOURNE FL 32904	0.03 SE	N/A	25
12	RCRANLR	HILLS INC FL0000904375/NLR	7785 ELLIS RD MELBOURNE FL 32904	0.03 SE	N/A	26
12	RCRAGN	HILLS INC FL0000904375/SGN	7785 ELLIS RD MELBOURNE FL 32904	0.03 SE	N/A	27

Tar	get Propert	y: I-95 @ ELLIS ROAD MELBOURNE FL 32904	JOB: R1	0012		
TOTAL:	201	GEOCODED: 160	NON GEOCODED: 41	SELE	CTED:	0
Map ID	DB Type	Site Name/ID/Status	Address	Dist/Dir	ElevDiff	Page No.
13	RCRAGN	HILLS INC FLD984177444/SGN	7775 ELLIS RD MELBOURNE FL 32904	0.03 SE	N/A	28
14	RCRAGN	TRANS PLUS INC FLR000048298/SGN	7615 ELLIS RD MELBOURNE FL 32904	0.03 SE	N/A	29
15	RCRAGN	WORLD CLASS INC FLD981757560/SGN	7815 ELLIS RD MELBOURNE FL 32904	0.03 SE	N/A	30
15	RCRANLR	WORLD CLASS INC FLD981757560/NLR	7815 ELLIS RD MELBOURNE FL 32904	0.03 SE	N/A	31
16	RCRAGN	YOWELL TRANSPORTATION SERVICES FLD055743850/TRANSPORTER	7805 ELLIS RD MELBOURNE FL 32904	0.03 SE	N/A	32
17	RCRANLR	BELLSOUTH MLBRFLMV 33053 FLD982103640/NLR	7747 ELLIS RD MELBOURNE FL 32904	0.04 SE	N/A	33
17	RCRAGN	BELLSOUTH MLBRFLMV 33053 FLD982103640/VGN	7747 ELLIS RD MELBOURNE FL 32904	0.04 SE	N/A	34
17	SPILLS80	SOUTHERN BELL 33053 058520408/CLOSED	7747 ELLIS RD MELBOURNE FL 32904	0.04 SE	N/A	36
17	LUST	SOUTHERN BELL 33053 058520408/FACILITY CLOSED	7747 ELLIS RD MELBOURNE FL 32904	0.04 SE	N/A	38
17	UST	SOUTHERN BELL 33053 058520408/CLOSED	7747 ELLIS RD MELBOURNE FL 32904	0.04 SE	N/A	40
18	UST	SUNRISE FOOD MART 43 058521094/CLOSED	450 S WICKHAM RD MELBOURNE FL 32904	0.04 SE	N/A	41
18	LUST	SUNRISE FOOD MART 43 058521094/FACILITY CLOSED	450 S WICKHAM RD MELBOURNE FL 32904	0.04 SE	N/A	43
18	RCRAGN	CIRCLE K 7505 FLD984254698/VGN	450 S WICKHAM RD MELBOURNE FL 32904	0.04 SE	N/A	44
18	SPILLS80	GRAB N GO FOOD STORES 058521094/OPEN	450 S WICKHAM RD MELBOURNE FL 32904	0.04 SE	N/A	46
18	RCRANLR	CIRCLE K 7505 FLD984254698/NLR	450 S WICKHAM RD MELBOURNE FL 32904	0.04 SE	N/A	48
19	RCRAGN	MEDICOMP INC FLD981471865/SGN	7845 ELLIS RD MELBOURNE FL 32904	0.04 SE	N/A	49
20	RCRANLR	FLORIDA DMA NATIONAL GUARD ARM FL0000360529/NLR	475 S JOHN RHODES BLVD MELBOURNE FL 32904	0.05 NW	N/A	50
20	RCRAGN	FLORIDA DMA NATIONAL GUARD ARM FL0000360529/VGN	475 S JOHN RHODES BLVD MELBOURNE FL 32904	0.05 NW	N/A	51
21	ERNS	NRC-821543/FIXED	7618 SILVERSANDS DR MELBOURNE FL 32904	0.06 NW	N/A	53
22	TRIS	SOLECTRON CORP. W. MELBOURNE 32904SLCTR7505T/OPEN	7505 TECHNOLOGY DR MELBOURNE FL 32904	0.07 SE	N/A	55

Targ	get Propert	y: I-95 @ ELLIS ROAD MELBOURNE FL 32904	JOB: R10	0012		
TOTAL:	201	GEOCODED: 160	NON GEOCODED: 41	SELE	CTED:	0
Map ID	DB Type	Site Name/ID/Status	Address	Dist/Dir	ElevDiff	Page No.
22	RCRAGN	MACK TECHNOLOGIES INC FLR000071324/SGN	7505 TECHNOLOGY DR MELBOURNE FL 32904	0.07 SE	N/A	56
23	RCRAGN	AMERTRON INC FLD981921158/SGN	7736 INDUSTRIAL RD MELBOURNE FL 32904	0.08 SE	N/A	57
23	RCRANLR	AMERTRON INC FLD981921158/NLR	7736 INDUSTRIAL RD MELBOURNE FL 32904	0.08 SE	N/A	58
24	RCRANLR	PLASTICS USA FLR000012211/NLR	360 STAN DR MELBOURNE FL 32904	0.08 NW	N/A	60
24	RCRAGN	PLASTICS USA FLR000012211/SGN	360 STAN DR MELBOURNE FL 32904	0.08 NW	N/A	61
25	ERNS	J and S CORVETTES 237672/FIXED FACILITY	7630 INDUSTRIAL ST MELBOURNE FL 32904	0.09 SE	N/A	62
25	RCRAGN	J and S CORVETTES FLD984229658/SGN	7630 INDUSTRIAL ST MELBOURNE FL 32904	0.09 SE	N/A	63
26	RCRAGN	MICRO-TECHNOLOGY OF BREVARD IN FLR000162008/SGN	255 WEST DR MELBOURNE FL 32904	0.09 NW	N/A	64
27	RCRANLR	KANTHAL AB GROUP FLD982113177/NLR	360 E DR MELBOURNE FL 32904	0.10 NW	N/A	65
28	ERNS	SALVAGE UNLIMITED 346008/HIGHWAY RELATED	7629 CORAL DR MELBOURNE FL 32904	0.11 NW	N/A	66
28	RCRANLR	AUTO SALVAGE UNLIMITED FLR000084301/NLR	7629 CORAL DR MELBOURNE FL 32904	0.11 NW	N/A	67
28	RCRAGN	AUTO SALVAGE UNLIMITED FLR000084301/VGN	7629 CORAL DR MELBOURNE FL 32904	0.11 NW	N/A	68
29	RCRANLR	FINISHMASTER FLR000068353/NLR	7025 INDUSTRIAL RD W MELBOURNE FL 32904	0.11 SE	N/A	69
29	RCRAGN	FINISHMASTER FLR000068353/VGN	7025 W INDUSTRIAL RD MELBOURNE FL 32904	0.11 SE	N/A	70
30	RCRAGN	SHARPES BODY SHOP INC FLD982161671/SGN	7731 INDUSTRIAL ST MELBOURNE FL 32904	0.11 SE	N/A	71
31	UST	MOXLEY CONSTRUCTION 058841220/CLOSED	7619 CORAL DR MELBOURNE FL 32904	0.11 NW	N/A	72
32	RCRAGN	FLORIDA SHEET METAL SPECIALIST FLD982174583/SGN	7791 INDUSTRIAL ST MELBOURNE FL 32904	0.12 SE	N/A	73
33	RCRANLR	COLOUR PRINTING FLD984263087/NLR	7608 CORAL DR MELBOURNE FL 32904	0.13 NW	N/A	74
33	RCRANLR	ALL PRO AUTO CENTER FLD984256818/NLR	7608 CORAL DR MELBOURNE FL 32904	0.13 NW	N/A	75
33	RCRAGN	ALL PRO AUTO CENTER FLD984256818/VGN	7608 CORAL DR MELBOURNE FL 32904	0.13 NW	N/A	76

Targ	get Propert	y: I-95 @ ELLIS ROAD MELBOURNE FL 32904	JOB: R10	0012		
TOTAL:	201	GEOCODED: 160	NON GEOCODED: 41	SELE	CTED: 0	
Map ID	DB Type	Site Name/ID/Status	Address	Dist/Dir	ElevDiff P	'age No.
34	TRIS	AMERTRON INC 32904MRTRN7800T/OPEN	7800 TECHNOLOGY DR MELBOURNE FL 32904	0.13 SE	N/A	77
35	RCRANLR	CNC CABINET COMPONENTS FLR000118448/NLR	395 STAN DR MELBOURNE FL 32904	0.15 NW	N/A	78
35	RCRAGN	CNC CABINET COMPONENTS FLR000118448/SGN	395 STAN DR MELBOURNE FL 32904	0.15 NW	N/A	79
36	RCRANLR	UNITED RECYCLERS INC FLR000010819/NLR	7350 TALONA UNIT AVE E MELBOURNE FL 32904	0.15 SE	N/A	80
37	UST	7-ELEVEN FOOD STORE 32372 059800886/OPEN	605 S WICKHAM RD MELBOURNE FL 32904	0.15 SE	N/A	82
38	UST	MELBOURNE CITY-GLOVER OIL CO I 058840315/CLOSED	HARPER COMPLEX RD MELBOURNE FL 32904	0.15 NW	N/A	84
39	TRIS	MSI OF CENTRAL FLORIDA INC 32904MSFCN7703T	7703 TECHNOLOGY DR MELBOURNE FL 32904	0.16 SE	N/A	85
40	RCRAGN	BODY DOCTORS FLD984207282/VGN	7609 TROPIC DR MELBOURNE FL 32904	0.17 NW	N/A	86
40	RCRANLR	BODY DOCTORS FLD984207282/NLR	7609 TROPIC DR MELBOURNE FL 32904	0.17 NW	N/A	87
41	RCRANLR	HARRIS SANITATION INC FLD981750565/NLR	7283 TALONA DR MELBOURNE FL 32904	0.17 SE	N/A	88
42	RCRAGN	VM SERVICES FLR000124073/VGN	305 EAST DR MELBOURNE FL 32904	0.18 NW	N/A	89
42	RCRANLR	PARAVANT COMPUTER SYSTEM INC FLD982125296/NLR	305 EAST DR MELBOURNE FL 32904	0.18 NW	N/A	90
42	RCRAGN	PARAVANT COMPUTER SYSTEM INC FLD982125296/SGN	305 EAST DR MELBOURNE FL 32904	0.18 NW	N/A	91
42	RCRANLR	VM SERVICES FLR000124073/NLR	305 EAST DR MELBOURNE FL 32904	0.18 NW	N/A	92
43	RCRAGN	SMART CHOICE RECYCLING FLR000076141/VGN	6963 W NASA BLVD MELBOURNE FL 32904	0.18 SE	N/A	93
43	RCRANLR	SMART CHOICE RECYCLING FLR000076141/NLR	6963 W NASA BLVD MELBOURNE FL 32904	0.18 SE	N/A	94
44	RCRANLR	TROPIC MACHINE INC FLR000012161/NLR	7630 TROPIC DR MELBOURNE FL 32904	0.18 NW	N/A	95
45	UST	G and C REPAIR CENTER INC 058840851/CLOSED	7615 TROPIC RD MELBOURNE FL 32904	0.19 NW	N/A	96
46	UST	MILLER CONSTRUCTION CO 058627784/CLOSED	6959 W NASA BLVD MELBOURNE FL 32904	0.19 SE	N/A	97
46	UST	MILLER CONSTRUCTION CO GLOVER 058840298/CLOSED	6959 W NASA BLVD MELBOURNE FL 32904	0.19 SE	N/A	99

Tar	get Propert	y: I-95 @ ELLIS ROAD MELBOURNE FL 32904	JOB: R1	0012		
TOTAL:	201	GEOCODED: 160	NON GEOCODED: 41	SELE	CTED:	0
Map ID	DB Type	Site Name/ID/Status	Address	Dist/Dir	ElevDiff	Page No.
47	RCRAGN	LOCKHEED MARTIN SERVICES INV FLD982092686/VGN	7700 TECHNOLOGY DR MELBOURNE FL 32904	0.20 SE	N/A	100
47	RCRANLR	LOCKHEED MARTIN SERVICES INV FLD982092686/NLR	7700 TECHNOLOGY DR MELBOURNE FL 32904	0.20 SE	N/A	101
48	RCRAGN	SILVER ENGINEERING INC FLD982156853/VGN	255 EAST DR MELBOURNE FL 32904	0.20 NW	N/A	102
49	RCRAGN	TARG IT TRONICS INC FLD984241877/SGN	7100 TECHNOLOGY DR MELBOURNE FL 32904	0.20 SE	N/A	103
49	RCRANLR	TARG IT TRONICS INC FLD984241877/NLR	7100 TECHNOLOGY DR MELBOURNE FL 32904	0.20 SE	N/A	104
50	RCRAGN	TRANS PLUS FLR000071886/SGN	265 S WICKHAM RD MELBOURNE FL 32904	0.21 NW	N/A	105
50	RCRANLR	TRANS PLUS FLR000071886/NLR	265 S WICKHAM RD MELBOURNE FL 32904	0.21 NW	N/A	106
51	RCRANLR	WASTE MANAGEMENT OF MELBOURNE FLD067838060/NLR	7382 TALONA DR MELBOURNE FL 32904	0.22 SE	N/A	107
51	RCRAGN	HARRIS SANITATION INC FLD067838060/SGN	7382 TALONA DR MELBOURNE FL 32904	0.22 SE	N/A	108
51	SPILLS80	HARRIS SANITATION, INC. 058518298/OPEN	7382 TALONA DR MELBOURNE FL 32904	0.22 SE	N/A	110
51	LUST	HARRIS SANITATION 058518298/FACILITY OPEN	7382 TALONA DR MELBOURNE FL 32904	0.22 SE	N/A	113
51	UST	HARRIS SANITATION 058518298/OPEN	7382 TALONA DR MELBOURNE FL 32904	0.22 SE	N/A	119
52	RCRAGN	NIDA CORP FLD981466683/SGN	300 S JOHN RODES BLVD MELBOURNE FL 32934	0.22 NW	N/A	123
53	UST	ENVIRONMENTAL MFG SOLUTIONS LL 059810603/OPEN	7705 PROGRESS CIR MELBOURNE FL 32904	0.24 SE	N/A	124
53	RCRAGN	ENVIRONMENTAL MANUFACTURING SO FLR000147983/VGN	7705 PROGRESS CIR MELBOURNE FL 32904	0.24 SE	N/A	125
54	RCRAGN	HIBISCUS SUBSTATION FLR000082586/VGN	635 S WICKHAM RD MELBOURNE FL 32904	0.24 SE	N/A	126
54	RCRANLR	HIBISCUS SUBSTATION FLR000082586/NLR	635 S WICKHAM RD MELBOURNE FL 32904	0.24 SE	N/A	127
54	UST	LIVECO CORP-GLOVER OIL CO 058842440/CLOSED	635 S WICKHAM RD MELBOURNE FL 32904	0.24 SE	N/A	128
55	RCRANLR	FLORIDA TRUCK and EQUIPMENT RE FL0000541250/NLR	7625 PROGRESS CIR MELBOURNE FL 32904	0.25 SE	N/A	129
55	RCRAGN	FLORIDA TRUCK and EQUIPMENT RE FL0000541250/VGN	7625 PROGRESS CIR MELBOURNE FL 32904	0.25 SE	N/A	130

Tar	get Propert	y: I-95 @ ELLIS ROAD MELBOURNE FL 32904	JOB: R1	0012		
TOTAL:	201	GEOCODED: 160	NON GEOCODED: 41	SELE	CTED:	0
Map ID	DB Type	Site Name/ID/Status	Address	Dist/Dir	ElevDiff	Page No.
56	RCRAGN	REGENCY COMMUNICATIONS INC FLD067857110/SGN	7505 TECHNOLOGY DR MELBOURNE FL 32904	0.26 SE	N/A	131
56	RCRANLR	REGENCY COMMUNICATIONS INC FLD067857110/NLR	7505 TECHNOLOGY DR MELBOURNE FL 32904	0.26 SE	N/A	132
57	SPILLS80	HARRIS CORP-INFORMATION SYSTEM 058622209/CLOSED	150 WICKHAM RD MELBOURNE FL 32904	0.27 NW	N/A	134
57	RCRANLR	HARRIS CORP ISD FLD981019375/NLR	150 WICKHAM RD MELBOURNE FL 32904	0.27 NW	N/A	135
57	LUST	HARRIS CORP-INFORMATION SYSTEM 058622209/FACILITY OPEN	150 WICKHAM RD MELBOURNE FL 32904	0.27 NW	N/A	137
57	RCRAGN	HARRIS CORP ISD FLD981019375/VGN	150 WICKHAM RD MELBOURNE FL 32904	0.27 NW	N/A	139
58	RCRAGN	ONYX ENVIRONMENTAL SERVICES LL FLD984262790/TRANSPORTER	4317 FORTUNE PL MELBOURNE FL 32904	0.28 SE	N/A	141
58	RCRANLR	ONYX ENVIRONMENTAL SERVICES LL FLD984262790/NLR	4317 FORTUNE PL MELBOURNE FL 32904	0.28 SE	N/A	142
58	RCRACOR	AERC COM INC FLD984262782/CA	4317 L FORTUNE PL MELBOURNE FL 32904	0.28 SE	N/A	143
58	RCRATSD	AERC COM INC FLD984262782/TSD	4317 L FORTUNE PL MELBOURNE FL 32904	0.28 SE	N/A	144
58	RCRAGN	MERCURY TECHNOLOGIES INT L P FLD984262782/LGN	4317 L FORTUNE PL MELBOURNE FL 32904	0.28 SE	N/A	145
59	RCRANLR	ATLANTIS LABORATORIES INC FLR000069948/NLR	700 S JOHN RODES BLVD MELBOURNE FL 32904	0.30 SE	N/A	146
59	RCRAGN	ATLANTIS LABORATORIES INC FLR000069948/VGN	700 S JOHN RODES BLVD MELBOURNE FL 32904	0.30 SE	N/A	147
60	RCRAGN	PRECISION SHEET METAL FLD984248195/SGN	4324 FORTUNE PL MELBOURNE FL 32904	0.30 SE	N/A	148
60	ERNS	SBS PRECISION SHEET METAL 254457/FIXED FACILITY	4324 FORTUNE PL MELBOURNE FL 32904	0.30 SE	N/A	149
61	ERNS	BURKE ASSOCIATES INC 61080/UNKNOWN	CONSIGNEE MC TEST SERVICE, MELBOURNE FL 32904	0.30 NW	N/A	150
62	RCRANLR	NEOS TECHNOLOGIES INC FLD984240259/NLR	4300 FORTUNE PL MELBOURNE FL 32904	0.31 SE	N/A	152
62	RCRAGN	NEOS TECHNOLOGIES INC FLD984240259/SGN	4300 FORTUNE PL MELBOURNE FL 32904	0.31 SE	N/A	153
63	RCRAGN	VEOLIA ES TECHNICAL SOLUTIONS FLR000114082/VGN	4301 FORTUNE PL MELBOURNE FL 32904	0.31 SE	N/A	154
63	RCRANLR	VEOLIA ES TECHNICAL SOLUTIONS FLR000114082/NLR	4301 FORTUNE PL MELBOURNE FL 32904	0.31 SE	N/A	155

Targ	get Propert	y: I-95 @ ELLIS ROAD MELBOURNE FL 32904	JOB: R10	0012		
TOTAL:	201	GEOCODED: 160	NON GEOCODED: 41	SELE	CTED:)
Map ID	DB Type	Site Name/ID/Status	Address	Dist/Dir	ElevDiff	Page No.
64	SPILLS	HUGHES SUPPLY INC- 17 058518426/CLOSED	2701 W NASA BLVD MELBOURNE FL 32904	0.32 SE	N/A	157
64	LUST	HUGHES SUPPLY INC- 17 058518426/FACILITY CLOSED	2701 W NASA BLVD MELBOURNE FL 32904	0.32 SE	N/A	158
64	RCRAGN	HD SUPPLY PLUMBING HVAC LTD H FLR000104208/VGN	2701 W NASA BLVD MELBOURNE FL 32904	0.32 SE	N/A	159
64	RCRANLR	HD SUPPLY ELECTRICAL HVAC LTD FLR000104208/NLR	2701 W NASA BLVD MELBOURNE FL 32904	0.32 SE	N/A	160
65	RCRAGN	DENNIS AUTO BODY INC FLR000075788/VGN	6945 SONNY DALE DR MELBOURNE FL 32904	0.33 SE	N/A	161
65	RCRANLR	DENNIS AUTO BODY INC FLR000075788/NLR	6945 SONNY DALE DR MELBOURNE FL 32904	0.33 SE	N/A	162
66	RCRAGN	POLYMER TECHNICS INC FLR000144998/LGN	6928 SONNY DALE DR MELBOURNE FL 32904	0.33 SE	N/A	163
66	RCRANLR	QUEST ENVIRONMENTAL PRODUCTS I FLR000050542/NLR	6928 SONNY DALE DR MELBOURNE FL 32904	0.33 SE	N/A	164
66	RCRANLR	POLYMER TECHNICS LLC FLR000144998/NLR	6928 SONNY DALE DR MELBOURNE FL 32904	0.33 SE	N/A	166
67	RCRAGN	AERC.COM INC FLR000122655/VGN	4301 WOODLAND PARK DR MELBOURNE FL 32904	0.37 SE	N/A	167
67	RCRANLR	AERC.COM INC FLR000122655/NLR	4301 WOODLAND PARK DR MELBOURNE FL 32904	0.37 SE	N/A	168
68	RCRAGN	PAPSCO INC FLR000046748/SGN	700 S JOHN RODES BLVD MELBOURNE FL 32904	0.41 SE	N/A	170
68	RCRANLR	PAPSCO INC FLR000046748/NLR	700 S JOHN RODES BLVD MELBOURNE FL 32904	0.41 SE	N/A	171
69	SPILLS	WARREN and SONS PLUMBING INC 058628430/CLOSED	2890 HARPER RD MELBOURNE FL 32901	0.41 NE	N/A	173
69	LUST	WARREN and SONS PLUMBING INC 058628430/FACILITY CLOSED	2890 HARPER RD MELBOURNE FL 32901	0.41 NE	N/A	174
70	RCRAGN	MELBOURNE, CITY OF FLD982085581/VGN	2901 HARPER RD MELBOURNE FL 32901	0.42 NE	N/A	175
70	RCRAGN	MELBOURNE FLEET MGMNT, CITY OF FLR000054908/VGN	2901 HARPER RD MELBOURNE FL 32901	0.42 NE	N/A	176
70	RCRANLR	MELBOURNE, CITY OF FLD982085581/NLR	2901 HARPER RD MELBOURNE FL 32901	0.42 NE	N/A	177
70	RCRANLR	MELBOURNE FLEET MGMNT, CITY OF FLR000054908/NLR	2901 HARPER RD MELBOURNE FL 32901	0.42 NE	N/A	178
71	RCRANLR	M C TEST SERVICES FLD982086746/NLR	200 E DE MELBOURNE FL 32904	0.42 NW	N/A	179

Targ	get Propert	y: I-95 @ ELLIS ROAD MELBOURNE FL 32904	JOB: R1	0012		
TOTAL:	201	GEOCODED: 160	NON GEOCODED: 41	SELE	CTED:	0
Map ID	DB Type	Site Name/ID/Status	Address	Dist/Dir	ElevDiff	Page No.
71	RCRAGN	TYCO-MELBOURNE FLD984212027/SGN	200 EAST DR MELBOURNE FL 32904	0.42 NW	N/A	180
71	RCRANLR	TYCO MELBOURNE FLD984212027/NLR	200 EAST DR MELBOURNE FL 32904	0.42 NW	N/A	181
72	ERNS	PRINTED CIRCUIT 373156/FIXED FACILITY	6915 VICKY CIR MELBOURNE FL 32904	0.43 SE	N/A	182
72	RCRAGN	PRINTED CIRCUITS TECHOLOGIES FLD982149122/SGN	6915 VICKIE CIR MELBOURNE FL 32904	0.43 SE	N/A	183
72	RCRANLR	HETRA COMPUTER and COMMUNICATI FLD981019250/NLR	6915 VICKIE CIR MELBOURNE FL 32904	0.43 SE	N/A	185
72	RCRAGN	HAMMOND KITCHEN and BATH INC FLD981019250/VGN	6915 VICKIE CIR MELBOURNE FL 32904	0.43 SE	N/A	186
72	RCRANLR	PRINTED CIRCUITS TECHNOLOGIES FLD982149122/NLR	6915 VICKIE CIR MELBOURNE FL 32904	0.43 SE	N/A	187
73	RCRANLR	FREDS AUTO BODY FLR000021006/NLR	6945 VICKY CIR MELBOURNE FL 32904	0.44 SE	N/A	188
73	RCRAGN	CRAFTMASTER AUTOBODY OF WEST M FLR000049692/SGN	6933 VICKIE CIR MELBOURNE FL 32904	0.44 SE	N/A	189
73	RCRAGN	FREDS AUTO BODY FLR000021006/SGN	6945 VICKY CIR MELBOURNE FL 32904	0.44 SE	N/A	190
74	RCRANLR	ASTRO MARKETING INC FLR000030924/NLR	6939 VICKI CIR MELBOURNE FL 32904	0.45 SE	N/A	191
75	SPILLS	MELBOURNE CITY-PUBLIC WORKS 058520506/OPEN	2901 HARPER RD MELBOURNE FL 32901	0.45 NE	N/A	193
75	LUST	MELBOURNE CITY-PUBLIC WORKS 058520506/FACILITY OPEN	2901 HARPER RD MELBOURNE FL 32901	0.45 NE	N/A	195
76	RCRAGN	RUNNELS MANUFACTURING FLR000012179/SGN	6934 VICKIE CIR MELBOURNE FL 32904	0.46 SE	N/A	200
76	RCRANLR	RUNNELS MANUFACTURING FLR000012179/NLR	6934 VICKIE CIR MELBOURNE FL 32904	0.46 SE	N/A	201
77	RCRANLR	UNITED RECYCLERS INC FLD984234815/NLR	105 EAST DR MELBOURNE FL 32904	0.46 NW	N/A	202
78	ERNS	SUN PLUMING INC 277962/UNKNOWN	6935 VICKIE CIR MELBOURNE FL 32904	0.46 SE	N/A	203
79	RCRAGN	MSI OF CENTRAL FLORIDA INC FLR000035675/VGN	345 EAST DR MELBOURNE FL 32904	0.48 NW	N/A	204
79	RCRANLR	MSI OF CENTRAL FLORIDA INC FLR000035675/NLR	345 EAST DR MELBOURNE FL 32904	0.48 NW	N/A	205

Targ	get Property	y: I-95 @ ELLIS ROAD MELBOURNE FL 32904	JOB: R10	0012		
TOTAL:	201	GEOCODED: 160	NON GEOCODED: 41	SELE	CTED:	0
Map ID	DB Type	Site Name/ID/Status	Address	Dist/Dir	ElevDiff	Page No.
	SPILLS80	SHELL-EAST CENTRAL FLORIDA ENE 058521068/OPEN	370 WICKHAM RD MELBOURNE FL 32904	NON GC	N/A	N/A
	SPILLS	RINKER TRUCK SPILL 059806602/CLOSED	I-95 SOUTHBOUND AT GARDEN MELBOURNE FL 32934	NON GC	N/A	N/A
	SPILLS	TRUCK SPILL 059806632/CLOSED	I-95 SOUTHBOUND and GARDEN MELBOURNE FL 32901	NON GC	N/A	N/A
	LUST	RINKER TRUCK SPILL 059806602/FACILITY CLOSED	I-95 SOUTHBOUND AT GARDEN MELBOURNE FL 32934	NON GC	N/A	N/A
	UST	KINDRED HOSPITAL MELBOURNE 059810971/OPEN	765 W NASA BLVD MELBOURNE FL 32901	NON GC	N/A	N/A
	SPILLS	ESTES EXPRESS LINE TRUCK SPILL 059802001/CLOSED	I-95 and MILE MARKER 186 ME MELBOURNE FL	NON GC	N/A	N/A
	SPILLS	GULF STREAM EXPRESS 059805618/CLOSED	BRANDYWINE and I-95 RD MELBOURNE FL 32904	NON GC	N/A	N/A
	UST	SAM DISCOUNT BEVERAGE 058521068/OPEN	370 WICKHAM RD MELBOURNE FL 32904	NON GC	N/A	N/A
	UST	ESTES EXPRESS LINE TRUCK SPILL 059802001/CLOSED	I-95 AT MILE MARKER 186 MED MELBOURNE FL	NON GC	N/A	N/A
	UST	GULF STREAM EXPRESS 059805618/CLOSED	BRANDYWINE and I-95 RD MELBOURNE FL	NON GC	N/A	N/A
	UST	RACETRAC 456 059812184/OPEN	4535 WEST NEW HAVEN AVE WEST MELBOURNE FL 32901	NON GC	N/A	N/A
	UST	TRUCK SPILL 059806632/CLOSED	I-95 SOUTHBOUND AT GARDEN MELBOURNE FL 32901	NON GC	N/A	N/A
	UST	RINKER TRUCK SPILL 059806602/CLOSED	I-95 SOUTHBOUND AT GARDEN MELBOURNE FL 32934	NON GC	N/A	N/A
	LUST	FL INSTITUTE OF TECHNOLOGY-LIN 059812221/FACILITY ABANDONED	2930 SCIENCE CIR MELBOURNE FL	NON GC	N/A	N/A
	LUST	GULF STREAM EXPRESS 059805618/FACILITY CLOSED	BRANDYWINE and I-95 RD MELBOURNE FL 32904	NON GC	N/A	N/A
	TRIBALLAND	BUREAU OF INDIAN AFFAIRS CONTA BIA-32904	UNKNOWN FL 32904	NON GC	N/A	N/A
	TRIBALLAND	BUREAU OF INDIAN AFFAIRS CONTA BIA-32901	UNKNOWN FL 32901	NON GC	N/A	N/A
	LUST	SAM DISCOUNT BEVERAGE 058521068/FACILITY OPEN	370 WICKHAM RD MELBOURNE FL 32904	NON GC	N/A	N/A
	RCRANLR	SUNTREE SUBSTATION FLR000085456/NLR	7855 WICKHAM RD WEST MELBOURNE FL 32904	NON GC	N/A	N/A
	TRIBALLAND	BUREAU OF INDIAN AFFAIRS CONTA BIA-32934	UNKNOWN FL 32934	NON GC	N/A	N/A

Targ	get Property	y: I-95 @ ELLIS ROAD MELBOURNE FL 32904	JOB: R10	012		
TOTAL:	201	GEOCODED: 160	NON GEOCODED: 41	SELE	CTED: ()
Map ID	DB Type	Site Name/ID/Status	Address	Dist/Dir	ElevDiff	Page No.
	NFRAP	HIBISCUS BLVD SLUDGE SITE FLD984171017/NFRAP-N	HIBISCUS BLVD MELBOURNE FL 32901	NON GC	N/A	N/A
	NFRAP	MASIER S PROPERTY FLD980556476/NFRAP-N	OFF EBER BLVD MELBOURNE FL 32901	NON GC	N/A	N/A
	RCRAGN	DEMACO FLR000098285/VGN	4401 FORTUNE PL MELBOURNE FL 32904	NON GC	N/A	N/A
	RCRAGN	DETROIT TESTING LABORATORY INC FLR000160325/SGN	7852 ELLIS RD MELBOURNE FL 32904	NON GC	N/A	N/A
	RCRAGN	FPL SUNTREE SUBSTATION FLR000085456/VGN	7855 WICKHAM RD WEST MELBOURNE FL 32904	NON GC	N/A	N/A
	RCRAGN	HD SUPPLY CONSTRUCTION SUPPLY FLR000155598/SGN	600 DISTRIBUTION DR MELBOURNE FL 32904	NON GC	N/A	N/A
	RCRAGN	KITCHEN DESIGNS BY JOAN E ROBB FLR000056424/VGN	7690 INDUSTRIAL ST WEST MELBOURNE FL 32904	NON GC	N/A	N/A
	RCRAGN	RING MANUFACTURING FLR000149872/VGN	99 EAST DR MELBOURNE FL 32904	NON GC	N/A	N/A
	RCRANLR	LOCKHEED MARTIN IS and GS DEFE FLR000098285/NLR	4401 FORTUNE PL MELBOURNE FL 32904	NON GC	N/A	N/A
	RCRANLR	KITCHEN DESIGNS BY JOAN E ROBB FLR000056424/NLR	7690 INDUSTRIAL ST WEST MELBOURNE FL 32904	NON GC	N/A	N/A
	ERNS	112496/UNKNOWN	I-95 MILE 182 SOUTHBOUND MELBOURNE FL	NON GC	N/A	N/A
	ERNS	7-11 CONVENIENCE STORE 8875/UNKNOWN	IN TRUNK OF CAR IN STORE PA MELBOURNE FL	NON GC	N/A	N/A
	ERNS	FLORIDA EAST COAST RAILROAD NRC-876135/RAILROAD NON-RELEASE	FLORIDA EAST COAST RAILROAD MELBOURNE FL	NON GC	N/A	N/A
	ERNS	I-95 NORTHBOUND MILEPOST 180 NRC-916565/MOBILE	I-95 NORTHBOUND MILEPOST 18 MELBOURNE FL	NON GC	N/A	N/A
	ERNS	I-95 SOUTHBOUND NRC-933516/MOBILE	I-95 SOUTHBOUND MELBOURNE FL	NON GC	N/A	N/A
	ERNS	UNKNOWN 9382/UNKNOWN	HWY 192, WEST OF MELBOURNE MELBOURNE FL 32904	NON GC	N/A	N/A
	ERNS	NRC-518173/PIPELINE	NEAR HWY 192 AND I-95 MELBOURNE FL	NON GC	N/A	N/A
	ERNS	NRC-854081/STORAGE TANK	SEBASTIAN INLET STATE PARK MELBOURNE FL	NON GC	N/A	N/A
	ERNS	5775/UNKNOWN	PINEDA AND US AVE MELBOURNE FL	NON GC	N/A	N/A
	ERNS	499370/UNKNOWN	ACROSS FROM VON STEEL PARK MELBOURNE FL	NON GC	N/A	N/A

Target Propert	ty: I-95 @ ELLIS ROAD MELBOURNE FL 32904	JOB: R	10012	
TOTAL: 201	GEOCODED: 160	NON GEOCODED: 41	SELECTED: 0	
Map ID DB Type	Site Name/ID/Status	Address	Dist/Dir ElevDiff Page No).
RCRANLR	AVASAR CORP FLR000169615/NLR	435 WEST DR MELBOURNE FL 32904	NON GC N/A N/A	

Target Property:	I-95 @ ELLIS ROAD MELBOURNE FL 32904	·	JOB: R1001	2	
	R	CRANLR			
SEARCH ID: 71	DIST/DIR: 0.00	ELEVATION:	26	MAP ID:	1
NAME: BUCKMANS AUT ADDRESS: 7707 ELLIS RD MELBOURNE FL : BREVARD CONTACT: JIM TUCMAN SOURCE: EPA		REV: ID1: ID2: STATUS: PHONE:	6/6/06 FLD984256800 NLR 4077241890		
<u>SITE INFORMATION</u>					
CONTACT INFORMATION:	JIM TUCMAN 7707 ELLIS RD MELBOURNE FL 329010				
PHONE:	4077241890				
UNIVERSE INFORMATION:					
NAIC INFORMATION					
ENFORCEMENT INFORMATI	<u>ON:</u>				
VIOLATION INFORMATION:					

Target Property:	I-95 @ ELLIS ROAD MELBOURNE FL 32904	JOB:	R10012
		RCRAGN	
EARCH ID: 10	DIST/DIR: 0.00	ELEVATION: 26	MAP ID: 1
AME: BUCK-MANS AU DDRESS: 7707 ELLIS RD MELBOURNE FI BREVARD ONTACT: OURCE: EPA		REV: 3/10/11 ID1: FLD984 ID2: STATUS: STATUS: VGN PHONE: VGN	4256800
ITE INFORMATION			
NIVERSE TYPE: EG - CONDITIONALLY EXEM 'ASTE	MPT SMALL QUANTITY GENERATOR	S: GENERATES LESS THAN 100 KG/I	MONTH OF HAZARDOUS
IC INFORMATION:			
)11 - DISCONTINUED, CHAN)11 - DISCONTINUED, CHAN	IGED, OR UNKNOWN IGED, OR UNKNOWN		
NFORCEMENT INFORMAT	CION:		
IOLATION INFORMATION	<u>:</u>		

Target Property:	I-95 @ ELLIS ROAI MELBOURNE FL 32		·	JOB: R100	12	
		RCRAGN				
SEARCH ID: 30	DIST/DIR: 0.01	NW ELEVA	ATION:	24	MAP ID:	2
NAME: IQ VALVES CO ADDRESS: 425 W DR MELBOURNE FL BREVARD CONTACT: SOURCE: EPA	32904		REV: ID1: ID2: STATUS: PHONE:	3/10/11 FLR000072272 VGN		
<u>SITE INFORMATION</u> CONTACT INFORMATION:	SAM KUMAR 425 W DR MELBOURNE FL	. 32904				
PHONE:	3217299634					
UNIVERSE INFORMATION: NAIC INFORMATION						
ENFORCEMENT INFORMATI	<u>on:</u> s - state	DATE:	5	5/15/2002		
TYPE: AGENCY:	123 - DEP NON-C S - STATE	COMPLIANCE LETTER		5/15/2002		
TYPE:	123 - DEP NON-C	COMPLIANCE LETTER				
VIOLATION INFORMATION: VIOLATION NUMBER: DETERMINED: CITATION: RESOLVED: TYPE:	0001 12/12/2001 262.11 9/24/2002 GENERATOR-OT	RESPONSIBLE: DETERMINED BY: THER REQUIREMENTS		5 - STATE 5 - STATE		
VIOLATION NUMBER: DETERMINED: CITATION: RESOLVED: TYPE:	0002 12/12/2001 262.34 A 2 9/24/2002 GENERATOR-OT	RESPONSIBLE: DETERMINED BY: THER REQUIREMENTS		5 - STATE 5 - STATE		
VIOLATION NUMBER: DETERMINED: CITATION: RESOLVED: TYPE:	0003 12/12/2001 262.34 A 3 9/24/2002 GENERATOR-OT	RESPONSIBLE: DETERMINED BY: THER REQUIREMENTS		5 - STATE 5 - STATE		
VIOLATION NUMBER: DETERMINED: CITATION: RESOLVED: TYPE:	0004 12/12/2001 262.34 D 2 9/24/2002 GENERATOR-OT	RESPONSIBLE: DETERMINED BY: THER REQUIREMENTS		5 - STATE 5 - STATE		
VIOLATION NUMBER: DETERMINED: CITATION: RESOLVED:	0005 12/12/2001 9/24/2002	RESPONSIBLE: DETERMINED BY:		S - STATE S - STATE		
			- C	ontinued on ne	ext page -	

	I-95 @ ELLIS ROAD IELBOURNE FL 32904	JOE	R 10012
	RC	CRAGN	
SEARCH ID: 30	DIST/DIR: 0.01 NW	ELEVATION: 24	MAP ID: 2
NAME: IQ VALVES CO ADDRESS: 425 W DR MELBOURNE FL 3290 BREVARD CONTACT: SOURCE: EPA	4	ID1: FI ID2:	10/11 LR000072272 GN
FYPE: VIOLATION NUMBER: DETERMINED: CITATION: RESOLVED: FYPE:	GENERATOR-OTHER REQUIR 0006 RESPON 12/12/2001 DETERM 262.34 D 5 III 9/24/2002 GENERATOR-OTHER REQUIR	SIBLE: S - ST IINED BY: S - ST	
VIOLATION NUMBER: DETERMINED: CITATION: RESOLVED: TYPE:	0007 RESPON 12/12/2001 DETERM 268.3 A 9/24/2002 USED OIL RECYCLING	SIBLE: S - ST IINED BY: S - ST	

	5 @ ELLIS ROAI LBOURNE FL 32		JOB:	R10012		
		ERNS				
SEARCH ID: 124 D	IST/DIR: 0.01	NW ELEVAT	TION: 24	MAP ID:	3	
NAME: WELDING, PIPEFITTING ADDRESS: 8000 ELLIS RD WEST MELBOURNE FL BREVARD CONTACT: SOURCE: NRC	, AND FENCING BUI]] {	D2:	01 558967 AGE TANK		
SITE INFORMATION						
THIS INFORMATION WAS OBTAINE	D FROM THE NAT	IONAL RESPONSE CENT	ER			
DATE RECEIVED:	3/8/2001 3:25:36 PM			TE COMPLETE:	3/8/2001	
3:50:59 PM CALL TAKER:		CALL TYPE:				
RESPONSIBLE PARTY: PHONE 1: PHONE 2: PHONE 3:						
RESPONSIBLE COMPANY: ORGANIZATION TYPE:	STEPHENS PIPE AND STEEL PRIVATE ENTERPRISE					
ADDRESS:	WEST MELBO	URNE FL				
SOURCE:	TELEPHONE					
INCIDENT INFORMATION INCIDENT DESCRIPTION: THE CAN AND HAS FOUND THAT THIS HAS BE			. THE CALLER HAS	TALKED TO LOCAL I	PEOPLE	
INCIDENT TYPE: INCIDENT DATE: DISCOVERED	STORAGE TANK INCIDENT CAUSE: 3/6/2001 11:00:00 AM			KNOWN IDENT DATE DESC:		
DISTANCE FROM CITY: DIRECTION FROM CITY: LOCATION TOWNSHIP:		DISTANCE UNITS: LOCATION SECTION LOCATION RANGE:	1:			
AIRCRAFT TYPE: AIRCRAFT ID: AIRCRAFT FUEL CAPACITY UNITS: AIRCRAFT FUEL ON BOARD UNITS: AIRCRAFT HANGER: ROAD MILE MARKER: TYPE OF FIXED OBJECT:		AIRCRAFT MODEL: AIRCRAFT FUEL CA AIRCRAFT FUEL ON AIRCRAFT SPOT NU AIRCRAFT RUNWAY BUILDING ID: POWER GEN FACILI	BOARD: MBER: / NUM:	KNOWN		
GENERATING CAPACITY: NPDES: PIPELINE TYPE:		TYPE OF FUEL: NPDES COMPLIANC DOT REGULATED:	E: UNI UNI	KNOWN KNOWN		
PIPELINE ABOVE GROUND: PIPELINE COVERED: LOCATION SUBDIVISION: TYPE VEHICLE INVOLVED: DEVICE OPERATIONAL:	ABOVE UNKNOWN	EXPOSED UNDERWA GRADE CROSSING: RAILROAD MILEPO CROSSING DEVICE	NO ST:			
DEVICE OPERATIONAL:	YES					
DOT CROSSING NUMBER:	ABOVE	BRAKE FAILURE: TRANSPORTABLE C				
TANK ABOVE GROUND:		TANK DRATH ATTEN	/ N/ A			
TANK REGULATED: TANK ID:	UNKNOWN UNKNOWN	TANK REGULATED				
TANK REGULATED:		CAPACITY OF TANK ACTUAL AMOUNT:	500	TFORM RIG NAME:		

4 DIST/DI G, PIPEFITTING, AND FI IS RD ELBOURNE FL D		ERNS ELEVATION: SS REV: ID1: ID2: STATUS: PHONE:	24 MAP ID: 3 12/31/01 NRC-558967 STORAGE TANK
G, PIPEFITTING, AND FI IS RD ELBOURNE FL D	ENCING BUISNES	S REV: ID1: ID2: STATUS:	12/31/01 NRC-558967
IS RD ELBOURNE FL D		ID1: ID2: STATUS:	NRC-558967
	L		
		OCATION AREA ID:	
NK: DI	IESEL STORAGE	TANK	
R: ASE NUM: N(P C O T S E S C C	CONTIN RELEASE TYPE: CONT RELEASE PERMIT: YPE OF STRUCTURE: TRUCT OPERATIONAL: DATE NORMAL SERVICE: ERVICE DISRUPT UNITS: CR BEGIN DATE:	UNKNOWN
N(ZED: S:	O N F O N A A A	IUMBER EVACUATED: ADIUS OF EVACUATION: IUMBER INJURED: NY FATALITIES: NY DAMAGES: IR CORRIDOR CLOSED:	UNKNOWN NO NO NO
): NO RE TIME:	O V R R	VATERWAY DESC: COAD CLOSED: COAD CLOSURE TIME:	NO NO
ME: W RIVER E MARK:	ATER A ETENTION POND	MEDIA INTEREST: ADDTL MEDIUM INFO: > CREEKS > CANALS RELEASE SECURED:	NONE RETENTION POND > CREEKS > TRIBUTARY OF: ST JOHNS RIVER NO
A: DNS: P4 25 TAM: No IPTION:	S ARTLY CLOUDY 5 V 0 S E V V	T AGENCY ON SCENE: DTHER AGENCY NOTIFIED: VIND DIRECTION: HEEN SIZE: DIR OF SHEEN TRAVEL: VAVE CONDITION:	AIR TEMPERATURE: 70 WNW N 0 CALM N
	O CORRECTIVE A	ACTION SEEN.	
T: N(S: 'Y: TS: ED:	P O V C T S S S S S	ASS FATALITY: VIND SPEED UNITS: ASSENGER INJURIES: 2URRENT SPEED UNITS: RACK CLOSURE UNITS: TATE AGENCY NOTIFIED: ÆAREST RIVER MILE MARK HEEN SIZE LENGTH UNITS: HEEN SIZE WIDTH UNITS:	MPH S:
	IME: IZED: S: C: D: N: ME: N: ME: WRIVER RIVER	ER: PR R: ASE NUM: NO ASE NUM: NO ME: S C C NO NO NO NO NO NO NO NO NO NO NO NO NO	ER: PIER DOCK NUMBER: R: CONTIN RELEASE TYPE: ASE NUM: OCNT RELEASE PTMIT: NO TYPE OF STRUCTURE: STRUCT OPERATIONAL: DATE NORMAL SERVICE: IME: CR CHANGE DATE: NO FIRE EXTINGUISHED: NO NUMBER EVACUATED: RADIUS OF EVACUATION: NO NUMBER INJURED: S: ANY DAMAGES: AIR CORRIDOR CLOSED: C: AIR CLOSURE TIME: NO WATERWAY DESC: RC ANY DAMAGES: AIR CLOSURE TIME: NO WATERWAY DESC: RC ADD CLOSED: RC ADD CLOSED: NO WATERWAY DESC: RC ADD CLOSED: RC ADD CLOSED: RC ADD CLOSED: RC ADD CLOSED: NO WATERWAY DESC: RC ADD CLOSED: RC ADD CLOSED: NO WATERWAY DESC: RC ADD CLOSED: RC RC RC ADD CLOSED: RC RC RETENTION FOND > CREEKS > CANALS RE RELEASE RATE: ST A GENCY NOTIFIED: DIR OF SHEEN SIZE: PASSENCER INJURES: SC PASSENCER INJURES: SC PASSENCER INJURES: SC PASSENCER INJURES: SC PASSENCER INJURES: SC PASSENCER INJURES: SC RC CURRENT SEED UNITS: SC RC ACCLOSURE UNITS: SC RC RC CLOSURE UNITS: SC RC RC CLOSURE UNITS: SC RC RC CLOSURE UNITS: SC RC

Target Property:	I-95 @ ELLIS ROAD MELBOURNE FL 32904		JOB: R10012		
		ERNS			
SEARCH ID: 124	DIST/DIR: 0.01 NW	ELEVATION:	24 N	IAP ID:	3
NAME: WELDING, PIPEFT ADDRESS: 8000 ELLIS RD WEST MELBOURN BREVARD CONTACT: SOURCE: NRC	TTING, AND FENCING BUISNESS NE FL	REV: ID1: ID2: STATUS: PHONE:	12/31/01 NRC-558967 STORAGE TANK		
RELEASE RATE UNIT:		ASE RATE RATE:			OL ODED
ADDITIONAL INFO: DUE TO YEARS OF LEAKING. T DOWN A DIRT ROAD.	THE CALLER STATED I THE SUSPECTED RESPONSIBLE PAR	ΉΑΤ ΤΗΕ SOIL AROUND ΓΥ ALSO USES WATER FI			
MATERIAL INFORMATION					
CHRIS CODE: UN NUMBER:		NUMBER: HED WATER:	000000-00-0 YES		
NAME OF MATERIAL: AMOUNT OF MATERIAL: AMOUNT IN WATER:	OIL, FUEL: NO. 2-D 0 UNKNOWN AMOUNT 0 UNKNOWN AMOUNT				
OTHER MATERIAL INFORMA	TION				
MOBILE DETAILS INFORMAT	TON				
<u>TRAIN INFORMATION</u> VESSEL INFORMATION					
VESSEE INFORMATION					

	I-95 @ ELLIS F AELBOURNE F			JOB: R1	.0012	
]	RCRANLR			
SEARCH ID: 75	DIST/DIR:	0.02 SE	ELEVATION:	26	MAP ID:	4
NAME: DBA SYSTEMS INC ADDRESS: 7301 ELLIS RD WEST MELBOURNE BREVARD	FL 32904		REV: ID1: ID2: STATUS:	3/10/11 FLD981924 NLR	4640	
CONTACT: SOURCE: EPA			PHONE:			
<u>SITE INFORMATION</u> CONTACT INFORMATION:	GARY PER 7301 ELLIS WEST MEI		9041148			
PHONE:	30572706		, , , , , , , , , , , , , , , , , , ,			
UNIVERSE INFORMATION: SUBJECT TO CORRECTIVE ACTIO	ON (SUBJCA)					
SUBJCA: SUBJCA TSD 3004: SUBJCA NON TSD: SIGNIFICANT NON-COMPLIANC BEGINNING OF THE YEAR SNC: PERMIT WORKLOAD: CLOSURE WORKLOAD: POST CLOSURE WORKLOAD: PERMITTING /CLOSURE/POST-C	CLOSURE PROGR		0 0 0			
CORRECTIVE ACTION WORKLO GENERATOR STATUS: INSTITUTIONAL CONTROL: HUMAN EXPOSURE: GW CONTROLS: LAND TYPE:	JAD:	N - N N N P	0			
NAIC INFORMATION		1				
ENFORCEMENT INFORMATION	<u>:</u>					

Target Property:	I-95 @ ELLIS MELBOURNE				JOB: R10	012	
			ERNS				
SEARCH ID: 117	DIST/DIR:	0.02 SE	ELEVAT	ION:	26	MAP ID:	4
NAME: BLN ADDRESS: 7301 ELLIS RD WEST MELBOUR BREVARD CONTACT: SOURCE: EPA	2NE FL 32904		II II S'	EV: D1: D2: TATUS: HONE:	10/20/1994 413056 FIXED FACE	LITY	
SPILL INFORMATION DATE OF SPILL:	10/20/1994	TIME OF SPIL	L: 1000				
PRODUCT RELEASED (1): QUANTITY (1): U <u>CAUSE OF RELEASE</u> DUMPING:	SODIUM HYPOC 150 NO	HLORITE EQUIPMENT	FAILUDE.	1	NO		
NATURAL PHENOMENON: OTHER CAUSE:	NO	OPERATOR E			NO		

Target Property:	I-95 @ ELLIS MELBOURNE			JOB: R1001	2	
			RCRAGN			
SEARCH ID: 14	DIST/DIR:	0.02 SE	ELEVATION:	26	MAP ID:	4
NAME: DBA SYSTEMS IN ADDRESS: 7301 ELLIS RD WEST MELBOURN BREVARD CONTACT: GARY PERKINS SOURCE: EPA			REV: ID1: ID2: STATUS: PHONE:	11/13/08 FLD981924640 SGN 3057270660		
SITE INFORMATION						
CONTACT INFORMATION:	PERKINS 7301 ELL WEST MI		29010			
PHONE:	305727	0660				
UNIVERSE INFORMATION:						
NAIC INFORMATION						
ENFORCEMENT INFORMATIO	DN:					
VIOLATION INFORMATION:						

Target Property:	I-95 @ ELLIS ROAD MELBOURNE FL 32904		JOB: R1001	2	
EARCH ID: 45	DIST/DIR: 0.02 SE	ELEVATION:	26	MAP ID:	5
AME: PILOT FIBERS COI DDRESS: 7789 ELLIS RD WEST MELBOURN BREVARD ONTACT: JACK LENETT OURCE: EPA		REV: ID1: ID2: STATUS: PHONE:	11/13/08 FLD982081655 SGN 4077278007		
<u>ITE INFORMATION</u> ONTACT INFORMATION:	LENETT JACK 7789 ELLIS RD WEST MELBOURNE FL 329	9040			
HONE:	4077278007				
NIVERSE INFORMATION: AIC INFORMATION					
NFORCEMENT INFORMATIC	<u>DN:</u>				
IOLATION INFORMATION:					

Target Property:	I-95 @ ELLIS I MELBOURNE F			JOB: R100	12	
			RCRANLR			
SEARCH ID: 99	DIST/DIR:	0.02 SE	ELEVATION:	26	MAP ID:	5
NAME: PILOT FIBERS CORI ADDRESS: 7789 ELLIS RD WEST MELBOURNE BREVARD CONTACT:			REV: ID1: ID2: STATUS: PHONE:	3/10/11 FLD982081655 NLR	i	
SOURCE: EPA						
<u>SITE INFORMATION</u> CONTACT INFORMATION:	JACK LEN 7789 ELLIS					
	WEST MEI	LBOURNE FL 32	29041105			
PHONE:	4077278	007				
UNIVERSE INFORMATION:						
SUBJECT TO CORRECTIVE ACTI SUBJCA:	'ON (SUBJCA)	N - N	0			
SUBJCA TSD 3004:		N - N	0			
SUBJCA NON TSD: SIGNIFICANT NON-COMPLIAN		N - N N - N				
BEGINNING OF THE YEAR SNC PERMIT WORKLOAD:	*					
CLOSURE WORKLOAD: POST CLOSURE WORKLOAD:						
PERMITTING /CLOSURE/POST- CORRECTIVE ACTION WORKL		N - N	0			
GENERATOR STATUS: INSTITUTIONAL CONTROL:		N N				
HUMAN EXPOSURE: GW CONTROLS:						
LAND TYPE:		Р				
NAIC INFORMATION						
	NT-					
ENFORCEMENT INFORMATIO	<u>n:</u>					
VIOLATION INFORMATION:						
HAZARDOUS WASTE INFORMA	ATION:					
D001 - Ignitable waste D002 - Corrosive waste						

		UST		
SEARCH ID: 152	DIST/DIR: 0.02 SE	ELEVATION	26 MA	P ID: 6
ADDRESS: 7850 ELLIS	NE FL 32904	REV: ID1: ID2: STATU PHONI		
SITE INFORMATION				
FOTAL NUMBER OF TA	ANKS: 3			
FACILITY TYPE: DEP CO:	C - FUEL USER/NON N	-RETAIL		
TANK INFORMATION				
FANK ID: FVI: NSTALLED:	09A TANK 01-JUL-1985	STATUS: DEP CO: STAT DATE:	CLOSED N 24-JUN-1994	
IK STAT: CAPACITY(GAL): CONTENT: PLACE: IYPE:	B - REMOVED 10000 D - VEHICULAR DIE UNDERGROUND C - FUEL USER/NON			
FANK ID: FVI: INSTALLED:	2 TANK 01-JUL-1985	STATUS: DEP CO: STAT DATE:	CLOSED N 31-MAR-1990	
IK STAT: CAPACITY(GAL): CONTENT: PLACE: IYPE:	B - REMOVED 500 L - WASTE OIL ABOVEGROUND C - FUEL USER/NON	-RETAIL		
FANK ID: FVI: INSTALLED:	3 TANK 01-JUL-1985	STATUS: DEP CO: STAT DATE:	CLOSED N 24-JUN-1994	
FK STAT: CAPACITY(GAL): CONTENT: PLACE: FYPE:	B - REMOVED 1000 L - WASTE OIL UNDERGROUND C - FUEL USER/NON	-RETAIL		

Target Property:	I-95 @ ELLIS ROAD MELBOURNE FL 32904		JOB: R1001	2	
	R	CRANLR			
SEARCH ID: 98	DIST/DIR: 0.02 SE	ELEVATION:	26	MAP ID:	6
NAME: PENSKE TRUCK L ADDRESS: 7850 ELLIS RD WEST MELBOURN BREVARD CONTACT: SOURCE: EPA		REV: ID1: ID2: STATUS: PHONE:	3/10/11 FLD982084691 NLR		
SITE INFORMATION					
CONTACT INFORMATION:	MATCHETT ANDY 2177 W LANDSTREET RD ORLANDO FL 328090				
PHONE:	4078574194				
UNIVERSE INFORMATION: NAIC INFORMATION					
ENFORCEMENT INFORMATIO	<u>ON:</u>				
VIOLATION INFORMATION:					

Target	Property:	I-95 @ ELLIS MELBOURNE				JOB: R100)12	
				ERNS				
SEARCH ID): 125	DIST/DIR:	0.02 SE	ELEV	ATION:	26	MAP ID:	7
ADDRESS: 78 W B CONTACT:	OWELL TRANSPO 305 ELLIS RD VEST MELBOURN REVARD PA				REV: ID1: ID2: STATUS: PHONE:	01-20-98 8866 UNKNOWN		
MAT:	SODIUM HYDR	OXIDE	QUANT:	20	GALLONS			
LOCATION: CITY:	7805 ELLIS ROA WEST PALM BE		REPORTED:	07-30-87				
SOURCE: CAUSE:	UNKNOWN WHILE OFFLOA UNKNOWN THE DRUM	ADING A 55 GALLO	MEDIUM: DN DRUM FROM A	LAND TRACTOR T	RAILER THE	E FORKS PUNCTU	JRED	
ACT: BY:	COUNTY HAZM	IAT TEAM RESPO	NDED AND DISSOL	VED THE SI	PILL WITH S.	AW DU		

		LUST		
SEARCH ID: 157	DIST/DIR: 0.02 SE	ELEVATION:	25 MAP I	D: 8
NAME: RAYCO ENTERPRISE ADDRESS: 8000 ELLIS RD MELBOURNE FL 3290 BREVARD CONTACT: SOURCE: FL DEP		REV: ID1: ID2: STATUS: PHONE:	4/4/11 058732659 8732659.00 FACILITY CLOSED (407) 723-5475	
DISCHARGE INFORMATION				
DISCHARGE DATE: COMBINED: CORE: CORE DATE: CLEANUP REQUIRED: WORK STATUS: DISCHARGE CLEANUP STATUS: NFO SOURCE: OTHER SOURCE: ITE MANAGER: MANAGER END DATE: CANK OFFICE:	08/23/1991 6 07/23/2004 R - CLEANUP REQUIR COMPLETED NFA - NFA COMPLETE D - DISCHARGE NOTII	2		
JST INFORMATION				
TOTAL NUMBER OF TANKS:	2			
ACILITY TYPE: DEP CO:	M - AGRICULTURAL N			
ANK INFORMATION				
TANK ID: TVI: NSTALLED:	1 TANK 01-JUL-1982	STATUS: DEP CO: STAT DATE:	CLOSED N 31-AUG-1991	
TK STAT: CAPACITY(GAL): CONTENT: PLACE: TYPE:	B - REMOVED 750 D - VEHICULAR DIESE ABOVEGROUND M - AGRICULTURAL	EL.		
TANK ID: TVI: NSTALLED:	2 TANK	STATUS: DEP CO: STAT DATE:	CLOSED N 01-MAY-1992	
TK STAT: CAPACITY(GAL): CONTENT: LACE:	B - REMOVED 550 D - VEHICULAR DIESE ABOVEGROUND M - AGRICULTURAL	EL		

	MELBOURNE FL 32904			
		UST		
SEARCH ID: 149	DIST/DIR: 0.02 SE	ELEVATION:	25 MAP ID :	8
NAME: RAYCO ENTERPRI ADDRESS: 8000 ELLIS RD MELBOURNE FL 3 BREVARD CONTACT: JOSEPH H GLOVEF SOURCE:	2904	REV: ID1: ID2: STATUS: PHONE:	4/4/11 058732659 8732659.00 CLOSED KEN MARSHALL	
SITE INFORMATION				
TOTAL NUMBER OF TANKS:	2			
FACILITY TYPE: DEP CO:	M - AGRICULTURAL N			
TANK INFORMATION				
FANK ID: FVI: NSTALLED:	1 TANK 01-JUL-1982	STATUS: DEP CO: STAT DATE:	CLOSED N 31-AUG-1991	
FK STAT: CAPACITY(GAL): CONTENT: PLACE: FYPE:	B - REMOVED 750 D - VEHICULAR DIESEL ABOVEGROUND M - AGRICULTURAL			
TANK ID: TVI: NSTALLED:	2 TANK	STATUS: DEP CO: STAT DATE:	CLOSED N 01-MAY-1992	
FK STAT: CAPACITY(GAL): CONTENT: PLACE: FYPE:	B - REMOVED 550 D - VEHICULAR DIESEL ABOVEGROUND M - AGRICULTURAL			

		SPILLS			
SEARCH ID: 132	DIST/DIR: 0.02 S	E ELEVATION:	25	MAP ID:	8
NAME: RAYCO ENTERPRISES ADDRESS: 8000 ELLIS RD MELBOURNE FL 32904 BREVARD CONTACT: JOSEPH H GLOVER III SOURCE: FL DEP	ł	REV: ID1: ID2: STATUS: PHONE:	8/1/08 058732659 8732659.00 CLOSED		
SITE INFORMATION					
OPERATOR: NAME UPDATED: ADDR UPDATED: BAD ADDR INDICATOR:	CHRIS MARSHAL 06-01-1999 N	L			
CLEAN UP STATUS: CLEANUP STATUS DATE: RANK:	DNR - DISCHARG 10-09-2000 12937	E NOTIFICATION RECEIVED			
RP ID: RP ROLE: RP BEGIN: NAME:	8514 ACCOUNT OWNE 09-12-1991 GLOVER OIL CO I PO BOX 790 ATTY MELBOURNE FL 3	NC 3: KEN MARSHALL			
PHONE:	(321) 723-3953				
DISCHARGE INFORMATION					
DISCHARGE DATE: COMBINED: SCORE DATE: DRINK WELLS AFFECTED: SOIL AFFECTED: G WATER AFFECTED: CLEANUP REQUIRED: WORK STATUS: INFO SOURCE: OTHER SOURCE: SITE MANAGER: MANAGER END DATE:	08-23-1991 07-23-2004 0 Y N R - CLEANUP REQ INACTIVE D - DISCHARGE N	-			
FANK OFFICE: <u>SRC</u>	-				
ACTION TYPE: REVIEW DATE: COMPLETION DATE: COMPLETION STATUS: COMME SA	-	SUBMIT DATE: ISSUE DATE:			
ID NUMBER: COMPLETION DATE: ACTUAL COST:		CLEANUP RESP: PAYMENT DATE:	-		
RAP					

Target Property:	I-95 @ ELLIS ROAD MELBOURNE FL 32904		JOB: R100)12	
		SPILLS			
SEARCH ID: 132	DIST/DIR: 0.02 SE	ELEVATION:	25	MAP ID:	8
NAME: RAYCO ENTERPR ADDRESS: 8000 ELLIS RD MELBOURNE FL 3 BREVARD CONTACT: JOSEPH H GLOVE SOURCE: FL DEP	32904	REV: ID1: ID2: STATUS: PHONE:	8/1/08 058732659 8732659.00 CLOSED		
RA					
FASK ID NUMBER: ACTUAL COST: F ELIGIBILITY TYPE:		CLEANUP RESP: YEARS TO COMP:	-		
<u>SR</u> D NUMBER:		CI E ANUD DECD.			
DRAL DATE:		CLEANUP RESP: WRITTEN DATE:	-		
FREE PROD REMOVAL: FONNAGE REMOVED: OTHER TREATMENT:		SOIL REMOVAL: TREATMENT:			
COMPLETION DATE: ACTUAL COST: SR ALTERNATE PROCEDURE SR ALTERNATE PROCEDURE SR ALTERNATE PROCEDURE SR ALTERNATE PROCEDURE	STATUS: STATUS DATE:	PAYMENT DATE:			

	I-95 @ ELLIS ROAD ⁄IELBOURNE FL 32904		JOB: R1001	12
		UST		
SEARCH ID: 139	DIST/DIR: 0.02 SE	ELEVATION:	20	MAP ID: 9
NAME: CHAMPION CONTRA ADDRESS: 9065 ELLIS RD MELBOURNE FL 3290 BREVARD CONTACT: DAVID SCHUIJT SOURCE: FL DEP	ACTING OF CENTRAL FLORIDA 04	REV: ID1: ID2: STATUS: PHONE:	4/4/11 059802455 9802455.00 OPEN (321) 726-9100	
SITE INFORMATION				
TOTAL NUMBER OF TANKS:	2			
FACILITY TYPE: DEP CO:	C - FUEL USER/NON-RETA N	IL		
TANK INFORMATION				
TANK ID: TVI: INSTALLED:	1 TANK 01-JAN-1998	STATUS: DEP CO: STAT DATE:	OPEN N 01-JAN-1998	
TK STAT: CAPACITY(GAL): CONTENT: PLACE: TYPE:	U - IN SERVICE 2000 B - UNLEADED GAS ABOVEGROUND C - FUEL USER/NON-RETA	IL		
TANK ID: TVI: INSTALLED:	2 TANK 01-JAN-1998	STATUS: DEP CO: STAT DATE:	OPEN N 01-JAN-1998	
TK STAT: CAPACITY(GAL): CONTENT: PLACE: TYPE:	U - IN SERVICE 2000 D - VEHICULAR DIESEL ABOVEGROUND C - FUEL USER/NON-RETA	IL		
1 1 1 2 2 2 2	C - STEEL N - FLOW SHUT-OFF R - DOUBLE WALL - TANK C - STEEL N - FLOW SHUT-OFF R - DOUBLE WALL - TANK			
PIPING INFORMATION				
<u>TANK ID:</u> 1 2 2	DESCRIPTION: A - ABV, NO SOIL CONTAC B - STEEL/GALVANIZED M A - ABV, NO SOIL CONTAC B - STEEL/GALVANIZED M	IETAL CT		
MONITORING INFORMATION				
<u>TANK ID:</u> 1 1 1 1	DESCRIPTION: 4 - VISUAL INSPECT DISP 6 - EXTERNAL PIPING MOI F - MONITOR DBL WALL T Q - VISUAL INSPECTION C	NITORING TANK SPACE		
		- (Continued on ne	ext page -

	4/11 9802455 02455.00 PEN 21) 726-9100	MAP ID:	9
NAME: CHAMPION CONTRACTING OF CENTRAL FLORIDA REV: 4/4	9802455 802455.00 PEN	MAP ID:	9
NAME: CHAMPION CONTRACTING OF CENTRAL FLORIDA REV: 4/4	9802455 802455.00 PEN		
MELBOURNE FL 32904 ID2: 98 BREVARD STATUS: OI)	
SOURCE: F. DEP 1 R - MONITOR TANK BOTTOM SPACE 2 4 - VISUAL INSPECT DISPENSER LINERS 2 6 - EXTERNAL PIPING MONITORING 2 7 - MONITOR DBL WALL TANK SPACE 2 0 - VISUAL INSPECTION OF ASTS 2 R - MONITOR TANK BOTTOM SPACE			

Target Property:	I-95 @ ELLIS ROAD MELBOURNE FL 32904		JOB: R1001	12	
		UST			
SEARCH ID: 141	DIST/DIR: 0.02 SE	ELEVATION:	26	MAP ID:	10
NAME: FL POWER and LIGH ADDRESS: 7901 ELLIS RD WEST MELBOURNI BREVARD CONTACT: TONY CEVALLOS SOURCE: FL DEP	HT BREVARD SRVC CTR E FL 32904	REV: ID1: ID2: STATUS: PHONE:	4/4/11 059800061 9800061.00 OPEN (561) 845-4973		
SITE INFORMATION					
TOTAL NUMBER OF TANKS:	2				
FACILITY TYPE: DEP CO:	C - FUEL USER/NON-RE N	TAIL			
TANK INFORMATION					
TANK ID: TVI: INSTALLED:	1 TANK 01-DEC-1997	STATUS: DEP CO: STAT DATE:	OPEN N 01-DEC-1997		
TK STAT: CAPACITY(GAL): CONTENT: PLACE: TYPE:	U - IN SERVICE 1000 B - UNLEADED GAS ABOVEGROUND C - FUEL USER/NON-RE	TAIL			
TANK ID: TVI: INSTALLED:	2 TANK 01-DEC-1997	STATUS: DEP CO: STAT DATE:	OPEN N 01-DEC-1997		
TK STALLED. TK STAT: CAPACITY(GAL): CONTENT: PLACE: TYPE:	U - IN SERVICE 1500 D - VEHICULAR DIESEI ABOVEGROUND C - FUEL USER/NON-RE	- -	01-DEC-1997		
1 1 1 1 1 1 1 2 2 2 2 2 2 2 2 2 2 2 2 2	C - STEEL I - DOUBLE WALL K - AST CONTAINMENT M - SPILL CONTAINMENT N - FLOW SHUT-OFF O - TIGHT FILL P - LEVEL GAUGES/AL/ C - STEEL I - DOUBLE WALL K - AST CONTAINMENT M - SPILL CONTAINMENT N - FLOW SHUT-OFF O - TIGHT FILL P - LEVEL GAUGES/AL/	NT BUCKET ARMS F NT BUCKET			
PIPING INFORMATION					
TANK ID: 1 1 1 2 2	<u>DESCRIPTION:</u> A - ABV, NO SOIL CONT B - STEEL/GALVANIZEJ I - SUCTION PIPING SYS A - ABV, NO SOIL CONT B - STEEL/GALVANIZEJ	D METAL STEM ΓΑCT			
		-	Continued on ne	xt page -	

Targ	et P	roperty:	I-95 @ ELLIS MELBOURNE				JOB: R1001	12	
					UST				
SEARCH	ID:	141	DIST/DIR:	0.02 SE	ELEVA	TION:	26	MAP ID:	10
	7901 WES BRE TON	ELLIS RD T MELBOURI VARD Y CEVALLOS		/C CTR		REV: ID1: ID2: STATUS: PHONE:	4/4/11 059800061 9800061.00 OPEN (561) 845-4973		
2 SOURCE:	FL D	EP	I - SUCTI	ON PIPING SYS	TEM				
ΜΟΝΙΤΟΡΙ	NC IN	FORMATION	N						
TANK ID: 1 1 1 2 2 2 2 2			DESCRII 1 - CONT 6 - EXTEJ F - MONI Q - VISU. 1 - CONT 6 - EXTEJ	INUOUS ELECT RNAL PIPING M TOR DBL WALI AL INSPECTION	L TANK SPACE I OF ASTS RONIC SENSING ONITORING				

Target Property:	I-95 @ ELLIS ROAD MELBOURNE FL 3290	14	JOB: R100	12	
		RCRANLR			
SEARCH ID: 80	DIST/DIR: 0.03 SE	E ELEVATION:	26	MAP ID:	11
NAME: FPL BREVARD SEI ADDRESS: 7901 ELLIS RD MELBOURNE FL 3 BREVARD CONTACT: KENNETH SIMMC SOURCE: EPA	2904	REV: ID1: ID2: STATUS PHONE:	6/6/06 FLR000011643 : NLR 4078453366		
SITE INFORMATION					
CONTACT INFORMATION:	KENNETH SIMMO 2455 PORT W BLVI WEST PALM BEAC	D			
PHONE:	4078453366				
UNIVERSE INFORMATION:					
NAIC INFORMATION					
ENFORCEMENT INFORMATIO	<u>DN:</u>				
VIOLATION INFORMATION:					

NAME: FPL - BREVARD SERVICE CENTER REV: 3/10/11 ADDRESS: 7901 ELLIS RD ID1: FLR000011643 MELBOURNE FL 32904 ID2: BREVARD STATUS: VGN CONTACT: PHONE: SOURCE: EPA SITE INFORMATION UNIVERSE TYPE: CEG - CONDITIONALLY EXEMPT SMALL QUANTITY GENERATORS: GENERATES LESS THAN 100 KG/MONTH OF HAZARDOUS	Target Property:	I-95 @ ELLIS ROAD MELBOURNE FL 3290	4	JOB: R1001	2	
NAME: FPL - BREVARD SERVICE CENTER REV: 3/10/11 ADDRESS: 7901 ELLIS RD D1: FLR000011643 MELBOURNE FL 32904 D2: BREVARD STATUS: VGN CONTACT: VGN SOURCE: EPA STTE INFORMATION JNIVERSE TYPE: CEG - CONDITIONALLY EXEMPT SMALL QUANTITY GENERATORS: GENERATES LESS THAN 100 KG/MONTH OF HAZARDOUS WASTE SEC INFORMATION: 0011 - DISCONTINUED, CHANGED, OR UNKNOWN 0011 - DISCONTINUED, CHANGED, OR UNKNOWN 0011 - DISCONTINUED, CHANGED, OR UNKNOWN			RCRAGN			
ADDRESS: 7901 ELLIS RD IDI: FLR000011643 MELBOURNE FL 32904 BREVARD STATUS: VGN CONTACT: PHONE: SOURCE: EPA SITE INFORMATION INIVERSE TYPE: CEG - CONDITIONALLY EXEMPT SMALL QUANTITY GENERATORS: GENERATES LESS THAN 100 KG/MONTH OF HAZARDOUS WASTE SIC INFORMATION: 0011 - DISCONTINUED, CHANGED, OR UNKNOWN 1011 - DISCONTINUED, CHANGED, OR UNKNOWN ENFORCEMENT INFORMATION:	SEARCH ID: 21	DIST/DIR: 0.03 SE	ELEVATION:	26	MAP ID:	11
JNIVERSE TYPE: CEG - CONDITIONALLY EXEMPT SMALL QUANTITY GENERATORS: GENERATES LESS THAN 100 KG/MONTH OF HAZARDOUS WASTE SIC INFORMATION: 1011 - DISCONTINUED, CHANGED, OR UNKNOWN 1011 - DISCONTINUED, CHANGED, OR UNKNOWN	ADDRESS: 7901 ELLIS RD MELBOURNE FL 3 BREVARD CONTACT:		ID1: ID2: STATUS:	FLR000011643		
CEG - CONDITIONALLY EXEMPT SMALL QUANTITY GENERATORS: GENERATES LESS THAN 100 KG/MONTH OF HAZARDOUS WASTE SIC INFORMATION: 1011 - DISCONTINUED, CHANGED, OR UNKNOWN 1011 - DISCONTINUED, CHANGED, OR UNKNOWN ENFORCEMENT INFORMATION:	<u>SITE INFORMATION</u>					
WASTE SIC INFORMATION: 0011 - DISCONTINUED, CHANGED, OR UNKNOWN 0011 - DISCONTINUED, CHANGED, OR UNKNOWN ENFORCEMENT INFORMATION:	<u>UNIVERSE TYPE:</u>					
0011 - DISCONTINUED, CHANGED, OR UNKNOWN 0011 - DISCONTINUED, CHANGED, OR UNKNOWN ENFORCEMENT INFORMATION:	CEG - CONDITIONALLY EXEMI WASTE	PT SMALL QUANTITY GENEI	RATORS: GENERATES LESS THA	AN 100 KG/MONTH	OF HAZARD	OUS
0011 - DISCONTINUED, CHANGED, OR UNKNOWN 0011 - DISCONTINUED, CHANGED, OR UNKNOWN ENFORCEMENT INFORMATION:	SIC INFORMATION.					
	0011 - DISCONTINUED, CHANG	ED, OR UNKNOWN ED, OR UNKNOWN				
	ENFORCEMENT INFORMATIO	<u>ON:</u>				
	VIOLATION INFORMATION:					

Target Property:	I-95 @ ELLIS MELBOURNE	ROAD FL 32904		JOB: R1002	12	
		R	CRANLR			
SEARCH ID: 87	DIST/DIR:	0.03 SE	ELEVATION:	26	MAP ID:	12
NAME: HILLS INC ADDRESS: 7785 ELLIS RD WEST MELBOURN BREVARD CONTACT: SOURCE: EPA	NE FL 32904		REV: ID1: ID2: STATUS: PHONE:	6/6/06 FL0000904375 NLR		
<u>SITE INFORMATION</u> CONTACT INFORMATION:	TONY R 7785 ELL WEST MI	AT IS RD ELBOURNE FL 329	040			
PHONE:	407724	2370				
UNIVERSE INFORMATION: NAIC INFORMATION						
ENFORCEMENT INFORMATIO	<u>ON:</u>					
VIOLATION INFORMATION:						

Target Property:	I-95 @ ELLIS ROAD MELBOURNE FL 32904	J	IOB: R1001	.2	
		RCRAGN			
SEARCH ID: 28	DIST/DIR: 0.03 SE	ELEVATION:	26	MAP ID:	12
NAME: HILLS INC ADDRESS: 7785 ELLIS RD WEST MELBOURI BREVARD CONTACT: SOURCE: EPA	NE FL 32904	REV: ID1: ID2: STATUS: PHONE:	3/10/11 FL0000904375 SGN		
SITE INFORMATION					
CONTACT INFORMATION:	TONY RAT 7785 ELLIS RD WEST MELBOURNE FL 32	9040			
PHONE:	4077242370				
UNIVERSE INFORMATION:					
SNC: BOYSNC: GPRA PERMIT: GPRA POSTCLOSURE: GPRA CA: GPRA CME: PERM PROG:	N - NO N - NO N - NO N - NO N - NO N - NO				
PREM WRKLD: CLOSURE WRKLD: P C WRKLD: SUBJCA: SUBJCA TSD 3004:	 N - NO N - NO				
SUBJCA NON TSD: CA WRKLD: GEN STATUS:	N - NO N - NO SQG				
NAIC INFORMATION					
ENFORCEMENT INFORMATIO	<u>ON:</u>				
VIOLATION INFORMATION:					

Target Property:	I-95 @ ELLIS MELBOURNE			JOB: R100	12	
			RCRAGN			
SEARCH ID: 29	DIST/DIR:	0.03 SE	ELEVATION:	25	MAP ID:	13
NAME: HILLS INC ADDRESS: 7775 ELLIS RD WEST MELBOURN BREVARD CONTACT: WILLIAM HAYES SOURCE: EPA			REV: ID1: ID2: STATUS: PHONE:	6/6/06 FLD98417744 SGN 4077242370	4	
<u>SITE INFORMATION</u> CONTACT INFORMATION:		IS RD ELBOURNE FL 32	9070			
PHONE:	407724	2370				
UNIVERSE INFORMATION: NAIC INFORMATION						
ENFORCEMENT INFORMATIO	ON:					
VIOLATION INFORMATION:						

Target Propert	y: I-95 @ ELLIS ROAD MELBOURNE FL 32904		JOB: R1001	2	
		RCRAGN	N		
SEARCH ID: 57	DIST/DIR: 0.03 SE	ELEVATION:	26	MAP ID:	14
BREVARD		REV: ID1: ID2: STATUS:	3/10/11 FLR000048298 SGN		
CONTACT: SOURCE: EPA		PHONE:			
<u>SITE INFORMATION</u> CONTACT INFORMATION	N: TIMOTHY GODBEN 7615 ELLIS RD 106				
BUONE	WEST MELBOURNE FL 32	904			
PHONE:	4079563336				
<u>UNIVERSE INFORMATIO</u> NAIC INFORMATION	<u>N:</u>				
ENFORCEMENT INFORM	IATION:				
VIOLATION INFORMATIO	<u>ON:</u>				

Target Property:	I-95 @ ELLIS ROAI MELBOURNE FL 329) 104		JOB: R100	12	
		RCRAGN	1			
SEARCH ID: 61	DIST/DIR: 0.03 S	E ELEV	VATION:	26	MAP ID:	15
NAME: WORLD CLASS IN ADDRESS: 7815 ELLIS RD MELBOURNE FL 3 BREVARD CONTACT: SOURCE: EPA			REV: ID1: ID2: STATUS: PHONE:	2/16/10 FLD981757560 SGN		
<u>SITE INFORMATION</u> CONTACT INFORMATION:	JASPERS ROBER 7815 ELLIS RD MELBOURNE FL					
PHONE:	3057837306					
<u>UNIVERSE INFORMATION:</u> NAIC INFORMATION						
ENFORCEMENT INFORMATIO	<u>DN:</u>					
VIOLATION INFORMATION:						

Target Property:	I-95 @ ELLIS RO MELBOURNE FL			JOB: R100	12	
		RC	CRANLR			
SEARCH ID: 116	DIST/DIR: 0.	03 SE	ELEVATION:	26	MAP ID:	15
NAME: WORLD CLASS IN(ADDRESS: 7815 ELLIS RD MELBOURNE FL 32 BREVARD CONTACT: SOURCE: EPA			REV: ID1: ID2: STATUS: PHONE:	3/10/11 FLD98175756(NLR)	
<u>SITE INFORMATION</u> CONTACT INFORMATION:	ROBERT JAS 7815 ELLIS R MELBOURNI					
PHONE:	305783730	6				
<u>UNIVERSE INFORMATION:</u> SUBJECT TO CORRECTIVE ACT	ION (SUBJCA)					
SUBJCA: SUBJCA TSD 3004: SUBJCA NON TSD: SIGNIFICANT NON-COMPLIAN BEGINNING OF THE YEAR SNO PERMIT WORKLOAD: CLOSURE WORKLOAD: POST CLOSURE WORKLOAD: PERMITTING /CLOSURE/POST CORRECTIVE ACTION WORK GENERATOR STATUS:	C: Y-CLOSURE PROGRE	N - NO N - NO N - NO N - NO SS: N - NO N				
INSTITUTIONAL CONTROL: HUMAN EXPOSURE: GW CONTROLS: LAND TYPE:		N P				
NAIC INFORMATION						
ENFORCEMENT INFORMATIO	<u>N:</u>					
VIOLATION INFORMATION:						
HAZARDOUS WASTE INFORM	ATION:					
D001 - Ignitable waste						

Target Property:	I-95 @ ELLIS ROAD MELBOURNE FL 32904		JOB: R10012	
		RCRAGN		
SEARCH ID: 62	DIST/DIR: 0.03 SE	ELEVATION:	26 MAP ID:	16
NAME: YOWELL TRANSP ADDRESS: 7805 ELLIS RD MELBOURNE FL 3 BREVARD CONTACT: SOURCE: EPA	PORTATION SERVICES	REV: ID1: ID2: STATUS: PHONE:	3/10/11 FLD055743850 TRANSPORTER	
SITE INFORMATION				
CONTACT INFORMATION:	CANTILLON BILL 7805 ELLIS RD MELBOURNE FL 329040			
PHONE:	4077253611			
UNIVERSE INFORMATION:				
NAIC INFORMATION				
ENFORCEMENT INFORMATION:	<u>UN:</u>			

Target Property:	I-95 @ ELLIS ROAD MELBOURNE FL 32904		JOB: R1001	2	
	F	RCRANLR			
SEARCH ID: 69	DIST/DIR: 0.04 SE	ELEVATION:	26	MAP ID:	17
NAME: BELLSOUTH MLB ADDRESS: 7747 ELLIS RD MELBOURNE FL 3 BREVARD CONTACT: RICK GABHART SOURCE: EPA		REV: ID1: ID2: STATUS: PHONE:	6/6/06 FLD982103640 NLR 4078919342		
SITE INFORMATION					
CONTACT INFORMATION:	RICK GABHART 7825 RED TOP RD MACCLENNY FL 320630				
PHONE:	4078919342				
UNIVERSE INFORMATION:					
NAIC INFORMATION					
ENFORCEMENT INFORMATIO	DN:				
VIOLATION INFORMATION:					

Target Property:	I-95 @ ELLIS ROAD MELBOURNE FL 32904	JOB:	R10012
		RCRAGN	
SEARCH ID: 8	DIST/DIR: 0.04 SE	ELEVATION: 26	MAP ID: 17
NAME: BELLSOUTH MLI ADDRESS: 7747 ELLIS RD MELBOURNE FL BREVARD CONTACT: GOURCE: EPA		REV: 3/10/11 ID1: FLD982 ID2: STATUS: STATUS: VGN PHONE: VGN	2103640
TITE INFORMATION			
J NIVERSE TYPE: ZEG - CONDITIONALLY EXEM VASTE	IPT SMALL QUANTITY GENERATOR	S: GENERATES LESS THAN 100 KG/	MONTH OF HAZARDOUS
IC INFORMATION:			
011 - DISCONTINUED, CHANG 011 - DISCONTINUED, CHANG	GED, OR UNKNOWN GED, OR UNKNOWN		
NFORCEMENT INFORMATI	ION:		
IOLATION INFORMATION:			
IOLATION INFORMATION:			

I diget i opere, t	-95 @ ELLIS ELBOURNE			JOB: R10	0012	
		:	SPILLS80			
SEARCH ID: 137	DIST/DIR:	0.04 SE	ELEVATION	N: 26	MAP ID:	17
NAME: SOUTHERN BELL 330 ADDRESS: 7747 ELLIS RD MELBOURNE FL 3290 BREVARD CONTACT: SOURCE:			REV: ID1: ID2: STAT PHON	058520408 8520408 US: CLOSED		
SITE INFORMATION						
RELATED PARTY:						
ID NUMBER: ROLE: BEGIN:	Р	8830 ROPERTY OWNER '28/97				
NAME:		RP MGMT CORP 1400 W OLYMPIC E	3LVD 700			
	L	OS ANGELES CA 9	0064 1507			
PHONE:	2	134794004				
BAD ADDR INDICATOR: FAC CONTAM ID: CLEAN UP STATUS: SCORE: RANK:	C 6	597 NGO				
DISCHARGE INFORMATION						
DATE OF DISCHARGE: DATE OF INSPECTION: CLEANUP WORK STATUS: LEAD AGENCY: SUBSTANCE DISCHARGED: AMOUNT DISCHARGED: SCORE:	1. A L	27/87 /5/88 CTIVE P-LOCAL PROGRA -UNLEADED GAS	М			
SCORE DATE: INFORMATION SOURCE: DNR STATUS: CLEANUP REQUIRED:	1. E R	/6/98 -EDI (EARLY DETH	ECTION INITIATIVE) ION CLEANUP ACTI EQUIRED	VITY IN PROGRESS		
SOIL AFFECTED: SURFACE WATER AFFECTED: NUM OF DRINKING WELLS AFFE GROUNDWATER AFFECTED: MONITOR WELLS:	Y N CCTED: 0 Y Y					
TASK INFORMATION						
RAP						
TASK ID NUMBER: ORDER COMPLETION: PAYMENT DATE:	16162 9/30/96		CLEANUP RESP: ACTUAL COMPLE ACTUAL COST:	FION: 9/30/96		
RA						
TASK ID NUMBER: ACTUAL COST:			CLEANUP RESP: YEARS TO COMP:			
<u>SRC</u>				- Continued on	next nage -	
				- commuta on	neni puze -	

	I-95 @ ELLIS ROAD MELBOURNE FL 32904		JOB: R100	012	
		SPILLS80			
SEARCH ID: 137	DIST/DIR: 0.04 SE	ELEVATION:	26	MAP ID:	17
NAME: SOUTHERN BELL 33 ADDRESS: 7747 ELLIS RD MELBOURNE FL 329 BREVARD CONTACT: SOURCE:		REV: ID1: ID2: STATUS: PHONE:	9/01/01 058520408 8520408 CLOSED		
ACTION TYPE: REVIEW DATE: COMMENT:		SUBMIT DATE: ISSUE DATE:			
<u>5A</u> D NUMBER: COMPLETION DATE: ACTUAL COST:	16161 1/17/95	CLEANUP RESP: PAYMENT DATE:	ST		
<u>SR</u>					
D NUMBER: ORAL DATE:	16160	CLEANUP RESP: WRITTEN DATE:	RP 11/12/93		
FREE PROD REMOVAL: FONNAGE REMOVED: OTHER TREATMENT:		SOIL REMOVAL: TREATMENT:	Y Y		
SR ALTERNATE PROCEDURE RI SR ALTERNATE PROCEDURE ST SR COMPLETION STATUS: SR ALTERNATE PROCEDURE CO	TATUS DATE:				

MELBOURNE FL 32904						
			LUST			
SEARCH ID: 158 DI	ST/DIR:	0.04 SE	ELEVATIO	N: 26	MAP ID:	17
NAME: SOUTHERN BELL 33053 ADDRESS: 7747 ELLIS RD MELBOURNE FL 32901 BREVARD CONTACT: SOURCE: FL DEP			REV ID1: ID2: STA PHC	058520 852040 TUS: FACIL	0408	
DISCHARGE INFORMATION						
DISCHARGE DATE: COMBINED: SCORE: SCORE DATE: CLEANUP REQUIRED: WORK STATUS: DISCHARGE CLEANUP STATUS: INFO SOURCE: OTHER SOURCE: SITE MANAGER: MANAGER END DATE: TANK OFFICE: POLLUTANT: GALLONS DISCHARGED: DRINK WELLS AFFECTED: MONITORING WELLS: SOIL AFFECTED:	COMPLE SRCR - SI E - EDI CIVIL_M 02/05/200 PCLP5 - F B - UNLE 0 YES YES	7 NUP REQUIRE TED RCR COMPLET T 9		OURCES		
S WATER AFFECTED: G WATER AFFECTED: OTHER DESCRIPTION:	NO YES					
<u>UST INFORMATION</u> TOTAL NUMBER OF TANKS:	5					
FACILITY TYPE: DEP CO:		USER/NON-RE	TAIL			
TANK INFORMATION						
TANK ID: TVI: INSTALLED: TK STAT: CAPACITY(GAL):	1 TANK 01-JAN-1 B - REMO 12000		STATUS: DEP CO: STAT DATE:	Ν	SED .UG-1993	
CONTENT: PLACE: TYPE:	UNDERG	ADED GAS ROUND USER/NON-RE	TAIL			
TANK ID: TVI: INSTALLED:	2 TANK 01-JAN-1	976	STATUS: DEP CO: STAT DATE:	Ν	SED EP-1991	
TK STAT: CAPACITY(GAL): CONTENT: PLACE: TYPE:	B - REMO 550 L - WAST UNDERG C - FUEL	'E OIL	TAIL			
				Contin	d on next page -	

TVI: TANK DEP CO: N INSTALLED: STAT DATE: 31-AUG-1993 TK STAT: B - REMOVED CAPACITY(GAL): 55 CONTENT: Z - OTHER NON REGULATED PLACE: UNDERGROUND				LUST				
ADDRESS: 747 FLLIS RD MELBOURNE FL 32901 BREVARD BREVARD STATUS: 520408.00 STATUS: 520408.00 STATUS: FACLITY CLOSED PHONE: (407) 277-1568 STATUS: CLOSED TVI: TANK DEP CO: N INSTALLED: STAT DATE: 31-AUG-1993 TK STAT: B - REMOVED CAPACITY(GAL): 55 CONTENT: Z - OTHER NON REGULATED PLACE: ABOVEGOUND TYPE: C - FUEL USER/NON-RETAIL TANK ID: 4 STATUS: CLOSED TVI: STAT: B - REMOVED CAPACITY(GAL): 65 TANK DEP CO: N INSTALLED: TANK DEP CO: N INSTALLED: C - FUEL USER/NON-RETAIL TANK ID: 4 STAT DATE: 31-AUG-1993 TK STAT: B - REMOVED CAPACITY(GAL): 65 TANK DEP CO: N INSTALLED: TANK DEP CO: N INSTALLED: STAT DATE: 31-AUG-1993 TK STAT: CLOSED TYPE: C - FUEL USER/NON-RETAIL TANK ID: CLOSED TYPE: C - FUEL USER/NON-RETAIL TANK DEP CO: N INSTALLED: STATUS: CLOSED TK STAT: B - REMOVED CAPACITY(GAL): 65 TANK DEP CO: N INSTALLED: STATUS: STATUS: SLOSED TYPE: C - FUEL USER/NON-RETAIL TANK DEP CO: N INSTALLED: STATUS: STATUS: SLOSED TYPE: C - FUEL USER/NON-RETAIL TANK DE SAUGUND TYPE: C - FUEL USER/NON-RETAIL TANK DE SAUGUND TYPE: STATUS: STATUS: SLOSED TYPE: STATUS: STATUS: SLOSED TYPE: STATUS: STATUS: SLOSED TYPE: STATUS: SLOSED TYPE: STATUS: STATUS: SLOSED TYPE: STATUS: SLOSED TYPE: STATUS: SLOSED TYPE: STATUS: SLOSED TYPE: SLOSED TYPE	SEARCH ID: 158 DIS	T/DIR:	0.04 SE	ELEVA	TION:	26	MAP ID:	17
TANK ID:3STATUS:CLOSEDTVI:TANKDEP CO:NINSTALLED:TANKDEP CO:NINSTALLED:B - REMOVEDSTAT DATE:31-AUG-1993TK STAT:B - REMOVEDCAPACITY(GAL):55CONTENT:Z - OTHER NON REGULATEDPLACE:ABOVEGROUNDTVFE:C - FUEL USER/NON-RETAILTANK ID:4TANKDEP CO:NINSTALLED:TANKDEP CO:NINSTALLED:B - REMOVEDCAPACITY(GAL):65CONTENT:Z - OTHER NON REGULATEDPLACE:UNDERGROUNDUNDERGROUNDC - FUEL USER/NON-RETAILTANK ID:5TANKSTATUS:C - FUEL USER/NON-RETAILTANK ID:5TANKDEP CO:TANKDEP CO:NSTAT DATE:STAT DATE:STATUS:CLOSEDTVI:TANKDEP CO:NSTAT DATE:STAT DATE:STAT DATE:STAT DATE:STATUS:CONTENT:Z - OTHER NON REGULATEDCAPACITY(GAL):STATSTAT DATE:STATUS: </td <td>ADDRESS: 7747 ELLIS RD MELBOURNE FL 32901 BREVARD CONTACT:</td> <td></td> <td></td> <td></td> <td>ID1: ID2: STATUS:</td> <td>058520408 8520408.00 FACILITY CLO</td> <td>DSED</td> <td></td>	ADDRESS: 7747 ELLIS RD MELBOURNE FL 32901 BREVARD CONTACT:				ID1: ID2: STATUS:	058520408 8520408.00 FACILITY CLO	DSED	
CAPACITY(GAL): 55 CONTENT: Z - OTHER NON REGULATED PLACE: ABOVEGROUND TYPE: C - FUEL USER/NON-RETAIL TANK ID: 4 STATUS: CLOSED TVI: TANK DEP CO: N INSTALLED: 65 CONTENT: C - OTHER NON REGULATED PLACE: UNDERGROUND TYPE: C - FUEL USER/NON-RETAIL TANK ID: 5 STAT DATE: 31-AUG-1993 TK STAT: CLOSED UNDERGROUND TYPE: C - FUEL USER/NON-RETAIL TANK ID: 5 STAT DATE: 31-AUG-1993 TK STAT: B - REMOVED TANK DEP CO: N INSTALLED: 5 STAT DATE: 31-AUG-1993 TK STAT: B - REMOVED CAPACITY(GAL): 55 CONTENT: 31-AUG-1993	TANK ID: TVI:		1	DEP CO:		Ν		
TVI: INSTALLED:TANKDEP CO: STAT DATE:N 31-AUG-1993TK STAT: CAPACITY(GAL):B - REMOVED 65CONTENT: PLACE: TYPE:Z - OTHER NON REGULATED UNDERGROUND C - FUEL USER/NON-RETAILTANK ID: TYPE:5 TANKTANK ID: NSTALLED:5 TANKTANK ID: TYP:5 TANKTANK ID: NSTALLED:5 TANKTANK ID: DEP CO: STAT DATE:31-AUG-1993TK STAT: CAPACITY(GAL):B - REMOVED 55 CONTENT: UNDERGROUNDTK STAT: PLACE:B - REMOVED STAT DATE:TANC: DATE:S1-AUG-1993	CAPACITY(GAL): CONTENT: PLACE:	55 Z - OTHEI ABOVEGI	R NON REGULATE ROUND					
CAPACITY(GAL): 65 CONTENT: Z - OTHER NON REGULATED PLACE: UNDERGROUND TYPE: C - FUEL USER/NON-RETAIL TANK ID: 5 STATUS: CLOSED TVI: TANK DEP CO: N INSTALLED: TANK DEP CO: N INSTALLED: S - REMOVED CAPACITY(GAL): 55 CONTENT: Z - OTHER NON REGULATED PLACE: UNDERGROUND	TVI:		1	DEP CO:		Ν		
TVI: TANK DEP CO: N INSTALLED: STAT DATE: 31-AUG-1993 TK STAT: B - REMOVED CAPACITY(GAL): 55 CONTENT: Z - OTHER NON REGULATED PLACE: UNDERGROUND	CAPACITY(GAL): CONTENT: PLACE:	65 Z - OTHEI UNDERGI	R NON REGULATE ROUND					
CAPACITY(GAL):55CONTENT:Z - OTHER NON REGULATEDPLACE:UNDERGROUND	TVI:		1	DEP CO:		Ν		
	CAPACITY(GAL): CONTENT: PLACE:	55 Z - OTHEI UNDERGI	R NON REGULATE ROUND					

	95 @ ELLIS ROAD LBOURNE FL 32904		JOB: R1001	2	
		UST			
SEARCH ID: 150 D	IST/DIR: 0.04 SE	ELEVATION:	26	MAP ID:	17
NAME: SOUTHERN BELL 33053 ADDRESS: 7747 ELLIS RD MELBOURNE FL 32901 BREVARD CONTACT: SOURCE: FL DEP		REV: ID1: ID2: STATUS: PHONE:	4/4/11 058520408 8520408.00 CLOSED		
<u>SITE INFORMATION</u>					
TOTAL NUMBER OF TANKS:	5				
FACILITY TYPE: DEP CO:	C - FUEL USER/NON-RE N	TAIL			
TANK INFORMATION					
TANK ID: TVI: INSTALLED:	1 TANK 01-JAN-1980	STATUS: DEP CO: STAT DATE:	CLOSED N 31-AUG-1993		
TK STAT: CAPACITY(GAL): CONTENT: PLACE: TYPE:	B - REMOVED 12000 B - UNLEADED GAS UNDERGROUND C - FUEL USER/NON-RE	TAIL			
TANK ID: TVI: INSTALLED:	2 TANK 01-JAN-1976	STATUS: DEP CO: STAT DATE:	CLOSED N 30-SEP-1991		
TK STAT: CAPACITY(GAL): CONTENT: PLACE: TYPE:	B - REMOVED 550 L - WASTE OIL UNDERGROUND C - FUEL USER/NON-RE	TAIL			
TANK ID: TVI: INSTALLED:	3 TANK	STATUS: DEP CO: STAT DATE:	CLOSED N 31-AUG-1993		
TK STAT: CAPACITY(GAL): CONTENT: PLACE: TYPE:	B - REMOVED 55 Z - OTHER NON REGUL ABOVEGROUND C - FUEL USER/NON-RE				
TANK ID: TVI: INSTALLED:	4 TANK	STATUS: DEP CO: STAT DATE:	CLOSED N 31-AUG-1993		
TK STAT: CAPACITY(GAL): CONTENT: PLACE: TYPE:	B - REMOVED 65 Z - OTHER NON REGUL UNDERGROUND C - FUEL USER/NON-RE				
TANK ID: TVI:	5 TANK	STATUS: DEP CO:	CLOSED N		
		- (Continued on ne	xt page -	

			UST			
SEARCH ID: 150	DIST/DIR:	0.04 SE	ELEVATION:	26	MAP ID:	17
NAME: SOUTHERN BELL 330: ADDRESS: 7747 ELLIS RD MELBOURNE FL 3290 BREVARD CONTACT: SOURCE: FL DEP			REV: ID1: ID2: STATU; PHONE	4/4/11 058520400 8520408.0 S: CLOSED :	8 10	
INSTALLED:		ST	AT DATE:	31-AUG	-1993	
TK STAT: CAPACITY(GAL): CONTENT: PLACE: TYPE:	UNDERG	OVED ER NON REGULATED				

Target Property:I-95 @ ELLIS ROAD MELBOURNE FL 32904		JOB: R10012				
		UST				
SEARCH ID: 151	DIST/DIR: 0.04 SE	ELEVATION:	26	MAP ID:	18	
NAME: SUNRISE FOOD M ADDRESS: 450 S WICKHAM R WEST MELBOURN BREVARD CONTACT: RAJ SHAH SOURCE: FL DEP	RD	REV: ID1: ID2: STATUS: PHONE:	4/4/11 058521094 8521094.00 CLOSED (321) 690-0807			
<u>SITE INFORMATION</u>						
TOTAL NUMBER OF TANKS:	4					
FACILITY TYPE: DEP CO:	A - RETAIL STATION N					
TANK INFORMATION						
TANK ID: TVI: INSTALLED:	1 TANK 01-DEC-1984	STATUS: DEP CO: STAT DATE:	CLOSED N 22-OCT-2008			
TK STAT: CAPACITY(GAL): CONTENT: PLACE: TYPE:	B - REMOVED 10152 B - UNLEADED GAS UNDERGROUND A - RETAIL STATION					
TANK ID: TVI: INSTALLED:	2 TANK 01-DEC-1984	STATUS: DEP CO: STAT DATE:	CLOSED N 22-OCT-2008			
TK STAT: CAPACITY(GAL): CONTENT: PLACE: TYPE:	B - REMOVED 10152 B - UNLEADED GAS UNDERGROUND A - RETAIL STATION					
TANK ID: TVI: INSTALLED:	3 TANK 01-DEC-1984	STATUS: DEP CO: STAT DATE:	CLOSED N 22-OCT-2008			
TK STAT: CAPACITY(GAL): CONTENT: PLACE: TYPE:	B - REMOVED 10152 B - UNLEADED GAS UNDERGROUND A - RETAIL STATION					
TANK ID: TVI: INSTALLED:	4 TANK 01-DEC-1984	STATUS: DEP CO: STAT DATE:	CLOSED N 22-OCT-2008			
TK STAT: CAPACITY(GAL): CONTENT: PLACE: TYPE:	B - REMOVED 10152 B - UNLEADED GAS UNDERGROUND A - RETAIL STATION					

Target Property: I-95 MEL		e	IOB: R100	12				
LUST								
SEARCH ID: 159 DI	ST/DIR:	0.04 SE	ELEVAT	ION:	26	MAP ID:	18	
NAME: SUNRISE FOOD MART 4 ADDRESS: 450 S WICKHAM RD WEST MELBOURNE FL 3 BREVARD CONTACT: SOURCE: FL DEP			П П S'	EV: D1: D2: FATUS: HONE:	4/4/11 058521094 8521094.00 FACILITY CL4 (321) 952-0093			
SITE INFORMATION								
OPERATOR: NAME UPDATED: ADDR UPDATED: BAD ADDR INDICATOR:	RAJ SHAI 06/18/2003 06/18/2003	;						
RP ID: RP ROLE: RP BEGIN: NAME:	06/18/2003 SUN AME	RICA PETRO IN POINT DR	٩C					
PHONE:	(321)690-0	807						
DISCHARGE INFORMATION								
DISCHARGE DATE: COMBINED: SCORE: SCORE DATE: CLEANUP REQUIRED: WORK STATUS: DISCHARGE CLEANUP STATUS: INFO SOURCE: OTHER SOURCE: SITE MANAGER: MANAGER END DATE: FANK OFFICE:	COMPLE NREQ - C D - DISCH PUMPINC FRANCES 07/01/2008 PCLP5 - B	EANUP REQUI ED LEANUP NOT R IARGE NOTIFIC SLOW/DCNC CONI_ML CONI_ML	EQUIRED	ESOURCE	S			
DISCHARGE DATE: COMBINED: SCORE: SCORE DATE: CLEANUP REQUIRED: WORK STATUS: DISCHARGE CLEANUP STATUS: INFO SOURCE: OTHER SOURCE: SITE MANAGER: MANAGER END DATE: FANK OFFICE:	ACTIVE RA - RA C) NUP REQUIRED						
POLLUTANT: GALLONS DISCHARGED: DRINK WELLS AFFECTED: MONITORING WELLS: SOIL AFFECTED: S WATER AFFECTED: G WATER AFFECTED: OTHER DESCRIPTION:	Z - OTHEI NO YES NO NO UNKNOW	R NON REGULA	NTED					
UST INFORMATION								
FOTAL NUMBER OF TANKS:	4							

SEARCH ID: 159 NAME: SUNRISE FOOD MAI ADDRESS: 450 S WICKHAM RD WEST MELBOURNE BREVARD CONTACT: SOURCE: FL DEP FACILITY TYPE: DEP CO: TANK INFORMATION		LUST ELEVATION: ID1: ID2: STATUS: PHONE:	26 MAP ID: 18 4/4/11 058521094 8521094.00 FACILITY CLOSED (321) 952-0093
NAME: SUNRISE FOOD MAI ADDRESS: 450 S WICKHAM RD WEST MELBOURNE BREVARD CONTACT: SOURCE: FL DEP FACILITY TYPE: DEP CO:	RT 43 FL 32901 A - RETAIL STATION	REV: ID1: ID2: STATUS:	4/4/11 058521094 8521094.00 FACILITY CLOSED
ADDRESS: 450 S WICKHAM RD WEST MELBOURNE BREVARD CONTACT: SOURCE: FL DEP FACILITY TYPE: DEP CO:	FL 32901 A - RETAIL STATION	ID1: ID2: STATUS:	058521094 8521094.00 FACILITY CLOSED
DEP CO:			-
TANK INFORMATION			
TANK ID: TVI: INSTALLED:	1 TANK 01-DEC-1984	STATUS: DEP CO: STAT DATE:	CLOSED N 22-OCT-2008
TK STAT: CAPACITY(GAL): CONTENT: PLACE: TYPE:	B - REMOVED 10152 B - UNLEADED GAS UNDERGROUND A - RETAIL STATION		
TANK ID: TVI: INSTALLED:	2 TANK 01-DEC-1984	STATUS: DEP CO: STAT DATE:	CLOSED N 22-OCT-2008
TK STAT: CAPACITY(GAL): CONTENT: PLACE: TYPE:	B - REMOVED 10152 B - UNLEADED GAS UNDERGROUND A - RETAIL STATION		
TANK ID: TVI: INSTALLED:	3 TANK 01-DEC-1984	STATUS: DEP CO: STAT DATE:	CLOSED N 22-OCT-2008
TK STAT: CAPACITY(GAL): CONTENT: PLACE: TYPE:	B - REMOVED 10152 B - UNLEADED GAS UNDERGROUND A - RETAIL STATION		
TANK ID: TVI: INSTALLED:	4 TANK 01-DEC-1984	STATUS: DEP CO: STAT DATE:	CLOSED N 22-OCT-2008
TK STAT: CAPACITY(GAL): CONTENT: PLACE: TYPE:	B - REMOVED 10152 B - UNLEADED GAS UNDERGROUND A - RETAIL STATION		

Target Property:	I-95 @ ELLIS ROAD MELBOURNE FL 32904	JC	DB: R10012						
RCRAGN									
SEARCH ID: 11	DIST/DIR: 0.04 SE	ELEVATION: 26	5 N	IAP ID:	18				
NAME: CIRCLE K 7505 ADDRESS: 450 S WICKHAM I MELBOURNE FL 3 BREVARD CONTACT: SOURCE: EPA		ID2:	3/10/11 FLD984254698 VGN						
ITE INFORMATION									
INIVERSE TYPE:									
LEG - CONDITIONALLY EXEM WASTE	PT SMALL QUANTITY GENERATOR	S: GENERATES LESS THAN 10	00 KG/MONTH OF	- HAZARDU	05				
IC INFORMATION: 011 - DISCONTINUED, CHANG 011 - DISCONTINUED, CHANG	ED, OR UNKNOWN ED, OR UNKNOWN								
INFORCEMENT INFORMATI	<u>ON:</u>								
VIOLATION INFORMATION:									

	LLIS ROAD JOB: R10012 RNE FL 32904 Image: Comparison of the second								
SPILLS80									
SEARCH ID: 134 DIST/D	DIR: 0.04 SE ELEVATION: 26 MAP ID: 18								
NAME: GRAB N GO FOOD STORES ADDRESS: 450 S WICKHAM RD WEST MELBOURNE FL 32904 BREVARD CONTACT: SOURCE:	REV: 9/01/01 ID1: 058521094 ID2: 8521094 STATUS: OPEN PHONE: 0								
<u>SITE INFORMATION</u>									
RELATED PARTY:									
ID NUMBER: ROLE: BEGIN:	52100 ACCOUNT OWNER 8/13/01								
NAME:	TALAS, FERNAS 450 S WICKHAM RD								
	MELBOURNE FL 32904								
PHONE:	3219566626								
BAD ADDR INDICATOR: FAC CONTAM ID: CLEAN UP STATUS: SCORE: RANK:	5689 ONGO 11 8115								
DISCHARGE INFORMATION									
DATE OF DISCHARGE: DATE OF INSPECTION: CLEANUP WORK STATUS: LEAD AGENCY: SUBSTANCE DISCHARGED: AMOUNT DISCHARGED: SCORE: SCORE DATE: INFORMATION SOURCE: DNR STATUS: CLEANUP REQUIRED:	10/18/85 11/7/87 ACTIVE LP-LOCAL PROGRAM A-LEADED GAS 11 1/6/98 D-DISCHARGE NOTIFICATION RA-REMEDIAL ACTION CLEANUP ACTIVITY IN PROGRESS R-NEW CLEANUP REQUIRED								
SOIL AFFECTED: SURFACE WATER AFFECTED: NUM OF DRINKING WELLS AFFECTED: GROUNDWATER AFFECTED: MONITOR WELLS:	Y N 0 Y Y								
DATE OF DISCHARGE: DATE OF INSPECTION: CLEANUP WORK STATUS: LEAD AGENCY: SUBSTANCE DISCHARGED: AMOUNT DISCHARGED: SCORE: SCORE DATE:	3/2/98 3/2/98 ACTIVE LP-LOCAL PROGRAM Z-OTHER								
SCORE DATE: INFORMATION SOURCE: DNR STATUS: CLEANUP REQUIRED:	D-DISCHARGE NOTIFICATION VCCR-VERIFIED CONTAMINATION, CLEANUP REQUIRED R-NEW CLEANUP REQUIRED								
	W.								
SOIL AFFECTED: SURFACE WATER AFFECTED:	Y N								

ADDRESS: 450 S WICKHAM RD WEST MELBOURNE FL 32904 BREVARD CONTACT: SOURCE: NUM OF DRINKING WELLS AFFECTED: GROUNDWATER AFFECTED: N MONITOR WELLS: N TASK INFORMATION RAP TASK ID NUMBER: 16135 CLEANUP RE ACTUAL COS RA TASK ID NUMBER: 16136 CLEANUP RE ACTUAL COST: SUBMIT DATE: RAP TASK ID NUMBER: CLEANUP RE ACTUAL COST: SUBMIT DATE: RAP TASK ID NUMBER: CLEANUP RE ACTUAL COST: SUBMIT DATE: RAP TASK ID NUMBER: CLEANUP RE ACTUAL COST: SUBMIT DATE: CLEANUP RE ACTUAL COST: SUBMIT DATE: SUBMIT DAT	JOB: R10012				
NAME: GRAB N GO FOOD STORES ADDRESS: 450 S WICKHAM RD WEST MELBOURNE FL 32904 BREVARD CONTACT: SOURCE: NUM OF DRINKING WELLS AFFECTED: GROUNDWATER AFFECTED: N MONITOR WELLS: N TASK INFORMATION RAP TASK ID NUMBER: ACTUAL CON RA TASK ID NUMBER: ACTUAL COST: SEC ACTION TYPE: REVIEW DATE: COMMENT: RAP TASK ID NUMBER: CLEANUP RE ACTUAL COST: SUBMIT DATE: CLEANUP RE ACTUAL COST: SEC ACTUAL COST: SEC ACTUAL COST: SUBMIT DATE: CLEANUP RE ACTUAL COST: SUBMIT DATE: SUBMIT DATE: CLEANUP RE ACTUAL COST: SUBMIT DATE: SUBMIT DATE: S					
ADDRESS: 450 S WICKHAM RD WEST MELBOURNE FL 32904 BREVARD CONTACT: SOURCE: NUM OF DRINKING WELLS AFFECTED: GROUNDWATER AFFECTED: NMONITOR WELLS: N TASK INFORMATION RAP TASK ID NUMBER: 16135 CLEANUP RE ACTUAL COS RA TASK ID NUMBER: 16136 CLEANUP RE ACTUAL COST: SRC ACTION TYPE: RAP TASK ID NUMBER: CLEANUP RE ACTUAL COST: SRC ACTION TYPE: RAP TASK ID NUMBER: CLEANUP RE ACTUAL COST: SRC ACTION TYPE: RAP TASK ID NUMBER: CLEANUP RE ACTUAL COST: SRC ACTUAL COST: SR D NUMBER: 16133 CLEANUP RE WRITTEN DA FREE PROD REMOVAL: Y SOIL REMOVER	TION: 26 MAP ID: 18				
GROUNDWATER AFFECTED: N MONITOR WELLS: N TASK INFORMATION RAP TASK ID NUMBER: 16135 CLEANUP RE ACTUAL COS RA TASK ID NUMBER: 16136 CLEANUP RE ACTUAL COST: YEARS TO CO SRC ACTION TYPE: SUBMIT DAT REVIEW DATE: SUBMIT DAT REVIEW DATE: COMMENT: SUBMIT DAT REVIEW DATE: CLEANUP RE ACTUAL COST: YEARS TO CO SRC TASK ID NUMBER: CLEANUP RE ACTUAL COST: SUBMIT DAT REVIEW DATE: CLEANUP RE ACTUAL COST: YEARS TO CO SRC TASK ID NUMBER: CLEANUP RE ACTUAL COST: YEARS TO CO SRC ACTUAL COST: SUBMIT DAT REVIEW DATE: SUBMIT DAT REVIEW DATE: SUBMIT DAT SSUE DATE: YEARS TO CO SRC ID NUMBER: 16133 CLEANUP RE WRITTEN DA FREE PROD REMOVAL: Y SOIL REMOV	REV: 9/01/01 ID1: 058521094 ID2: 8521094 STATUS: OPEN PHONE:				
RAP TASK ID NUMBER: 16135 CLEANUP RE ACTUAL CON ACTUAL COS RA					
TASK ID NUMBER: 16135 CLEANUP RE ACTUAL CON ACTUAL COS RA 16136 CLEANUP RE ACTUAL COST: TASK ID NUMBER: 16136 CLEANUP RE ACTUAL COST: SRC 300 SUBMIT DAT ISSUE DATE: ACTION TYPE: SUBMIT DAT ISSUE DATE: SUBMIT DAT ISSUE DATE: COMMENT: ACTUAL COST SUBMIT DAT ISSUE DATE: RAP CLEANUP RE ACTUAL COST ACTUAL COST TASK ID NUMBER: CLEANUP RE ACTUAL COST ACTUAL COST RA CLEANUP RE ACTUAL COST: ACTUAL COST RA CLEANUP RE ACTUAL COST: ACTUAL COST SRC 300 ACTUAL COST ACTUAL COST: YEARS TO CO SUBMIT DAT REVIEW DATE: TASK ID NUMBER: CLEANUP RE YEARS TO CO SUBMIT DAT SUBMIT DAT ISSUE DATE: ACTION TYPE: REVIEW DATE: SUBMIT DAT ISSUE DATE: SUBMIT DAT ISSUE DATE: SA ID NUMBER: 16134 CLEANUP RE PAYMENT DA ACTUAL COST: SB ID NUMBER: 16133 CLEANUP RE WRITTEN DA WRITTEN DA FREE PROD REMOVAL:					
ORDER COMPLETION: ACTUAL COM PAYMENT DATE: ACTUAL COS RA 16136 CLEANUP RE TASK ID NUMBER: 16136 CLEANUP RE ACTION TYPE: SUBMIT DAT ISSUE DATE: COMMENT: ISSUE DATE: SUBMIT DAT COMMENT: ISSUE DATE: CLEANUP RE COMMENT: ACTUAL COS ACTUAL COS RAP ISSUE DATE: CLEANUP RE CORDER COMPLETION: ACTUAL COS ACTUAL COS PAYMENT DATE: CLEANUP RE ACTUAL COS RA ISSUE DATE: CLEANUP RE CONTRACTOR SUBMIT DAT SUBMIT DAT REX CLEANUP RE ACTUAL COS RA ISSUE DATE: SUBMIT DAT SEC ISSUE DATE: SUBMIT DAT ACTION TYPE: SUBMIT DAT ISSUE DATE: SOMMENT: SUBMIT DAT ISSUE DATE: SA ID ID ID ID NUMBER: 16134 CLEANUP RE COMPLETION DATE: 5/17/90 PAYMENT DAT SE ID ID					
ACTUAL COST: YEARS TO CO SRC ACTION TYPE: SUBMIT DAT: REVIEW DATE: SUBMIT DATE: COMMENT: SUBMIT DATE: ISSUE DATE: COMMENT: ACTUAL COMPLETION: ACTUAL COMPANIENT DATE: ACTUAL COMPANIENT DATE: ACTUAL COST: RA TASK ID NUMBER: CLEANUP RE ACTUAL COST: YEARS TO CO SRC ACTION TYPE: SUBMIT DATE: CLEANUP RE ACTUAL COST: SUBMIT DATE: SUBMIT DATE: SUBMIT DATE: SA ID NUMBER: 16134 CLEANUP RE SA ID NUMBER: 16134 CLEANUP RE SA ID NUMBER: 5/17/90 PAYMENT DA ACTUAL COST: SE ID NUMBER: 16133 CLEANUP RE ORAL DATE: Y SOIL REMOV	IPLETION: 7/23/91				
ACTUAL COST: YEARS TO CO SRC ACTION TYPE: SUBMIT DAT: REVIEW DATE: SUBMIT DATE: COMMENT: SUBMIT DATE: ISSUE DATE: COMMENT: ACTUAL COMPLETION: ACTUAL COMPANIENT DATE: ACTUAL COMPANIENT DATE: ACTUAL COST: RA TASK ID NUMBER: CLEANUP RE ACTUAL COST: YEARS TO CO SRC ACTION TYPE: SUBMIT DATE: CLEANUP RE ACTUAL COST: SUBMIT DATE: SUBMIT DATE: SUBMIT DATE: SA ID NUMBER: 16134 CLEANUP RE SA ID NUMBER: 16134 CLEANUP RE SA ID NUMBER: 5/17/90 PAYMENT DA ACTUAL COST: SE ID NUMBER: 16133 CLEANUP RE ORAL DATE: Y SOIL REMOV					
ACTION TYPE: SUBMIT DAT: REVIEW DATE: SSUE DATE: ISSUE DATE: COMMENT: REVIEW DATE: SSUE DATE: ISSUE DATE: RAP TASK ID NUMBER: CLEANUP RE ACTUAL COS RA TASK ID NUMBER: CLEANUP RE ACTUAL COST: YEARS TO CO SRC ACTION TYPE: SUBMIT DAT REVIEW DATE: SUBMIT DAT REVIEW DATE: SSUE DATE: ISSUE DATE: ISSUE DATE: SA ID NUMBER: 16134 CLEANUP RE SA ID NUMBER: 5/17/90 PAYMENT DA ACTUAL COST: SI SR ID NUMBER: 16133 CLEANUP RE WRITTEN DA FREE PROD REMOVAL: Y SUBMIT DAT ISSUE DATE: SOLL REMOVA					
REVIEW DATE: ISSUE DATE: COMMENT: RAP TASK ID NUMBER: CLEANUP RE ORDER COMPLETION: ACTUAL COM PAYMENT DATE: ACTUAL COM PAYMENT DATE: CLEANUP RE ACTUAL COST: YEARS TO CO SRC ACTION TYPE: CLEANUP RE ACTION TYPE: SUBMIT DATE: CLEANUP RE SA ID NUMBER: 16134 CLEANUP RE SA ID NUMBER: 16134 CLEANUP RE 5/17/90 PAYMENT DA ACTUAL COST: SR ID NUMBER: 16133 CLEANUP RE WRITTEN DA FREE PROD REMOVAL: Y SOLL REMOV					
TASK ID NUMBER: ORDER COMPLETION: PAYMENT DATE:CLEANUP RE ACTUAL CON ACTUAL COSRATASK ID NUMBER: ACTUAL COST:CLEANUP RE YEARS TO COSRCSUBMIT DATE: SSUE DATE: COMMENT:SUBMIT DAT ISSUE DATE:SA16134 5/17/90CLEANUP RE YEARS TO COSR16133CLEANUP RE VEARS TO COSR16133CLEANUP RE <td>Е:</td>	Е:				
ORDER COMPLETION: PAYMENT DATE:ACTUAL CON ACTUAL COSRATASK ID NUMBER: ACTUAL COST:CLEANUP RE YEARS TO COSRCSUBMIT DATE: SUBMIT DATE: COMMENT:SUBMIT DATE: SUBMIT DATE: SSUE DATE:SA16134CLEANUP RE SUBMIT DATE: S5/17/90ID NUMBER: COMPLETION DATE: ACTUAL COST:16133CLEANUP RE WRITTEN DA SRID NUMBER: ORAL DATE:16133CLEANUP RE WRITTEN DA SIGNAL CLEANUP RE SIGNAL DATE:SR16133CLEANUP RE WRITTEN DAFREE PROD REMOVAL:YSOIL REMOV					
ACTUAL COST: YEARS TO CO SRC ACTION TYPE: SUBMIT DATE: SUBMIT DATE: COMMENT: SA ID NUMBER: 16134 CLEANUP RE COMPLETION DATE: 5/17/90 PAYMENT DA ACTUAL COST: SR ID NUMBER: 16133 CLEANUP RE ORAL DATE: Y SOIL REMOV	IPLETION:				
ACTUAL COST: YEARS TO CO SRC ACTION TYPE: SUBMIT DAT: REVIEW DATE: SUBMIT DATE: COMMENT: SA ID NUMBER: 16134 CLEANUP RE COMPLETION DATE: 5/17/90 PAYMENT DA ACTUAL COST: SR ID NUMBER: 16133 CLEANUP RE ORAL DATE: Y SOIL REMOV					
REVIEW DATE: ISSUE DATE: COMMENT: ISSUE DATE: COMMENT: ISSUE DATE: SA ID NUMBER: 16134 CLEANUP RE COMPLETION DATE: 5/17/90 PAYMENT DA ACTUAL COST: SR ID NUMBER: 16133 CLEANUP RE ORAL DATE: 16133 CLEANUP RE WRITTEN DA FREE PROD REMOVAL: Y SOIL REMOV					
REVIEW DATE: ISSUE DATE: COMMENT: ISSUE DATE: COMMENT: ISSUE DATE:					
ID NUMBER: 16134 CLEANUP RE COMPLETION DATE: 5/17/90 PAYMENT DA ACTUAL COST: SR ID NUMBER: 16133 CLEANUP RE ORAL DATE: 16133 CLEANUP RE WRITTEN DA FREE PROD REMOVAL: Y SOIL REMOV	Е:				
COMPLETION DATE:5/17/90PAYMENT DAACTUAL COST:5/17/90PAYMENT DASR16133CLEANUP RE WRITTEN DAID NUMBER:16133CLEANUP RE WRITTEN DAFREE PROD REMOVAL:YSOIL REMOV					
ID NUMBER:16133CLEANUP RE WRITTEN DAORAL DATE:YSOIL REMOV					
ORAL DATE: WRITTEN DA FREE PROD REMOVAL: Y SOIL REMOV					
OTHER TREATMENT:					
COMPLETION DATE: PAYMENT PAY	TE: 3/12/93				
SR ALTERNATE PROCEDURE RECEIVED DATE:	- Continued on next page -				

Target Property:	I-95 @ ELLIS ROAD MELBOURNE FL 32904	JOB: R10012				
		SPILLS80				
SEARCH ID: 134	DIST/DIR: 0.04 SE	ELEVATION:	26	MAP ID:	18	
NAME: GRAB N GO FOOD ADDRESS: 450 S WICKHAM F WEST MELBOURN BREVARD CONTACT: SOURCE:	RD	REV: ID1: ID2: STATUS: PHONE:	9/01/01 058521094 8521094 OPEN			
SR ALTERNATE PROCEDURE SR COMPLETION STATUS: SR ALTERNATE PROCEDURE						
<u>SA</u>						
ID NUMBER: COMPLETION DATE: ACTUAL COST:		CLEANUP RESP: PAYMENT DATE:				
<u>SR</u> ID NUMBER:		CLEANUP RESP:				
ORAL DATE:		WRITTEN DATE:				
FREE PROD REMOVAL: TONNAGE REMOVED: OTHER TREATMENT:		SOIL REMOVAL: TREATMENT:				
COMPLETION DATE: COST: SR ALTERNATE PROCEDURE SR ALTERNATE PROCEDURE SR COMPLETION STATUS: SR ALTERNATE PROCEDURE	STATUS DATE:	PAYMENT DATE:				

Target Property:I-95 @ ELLIS ROAD MELBOURNE FL 32904	JOB: R1001	2							
RCRANLR									
SEARCH ID: 72 DIST/DIR: 0.04 SE	ELEVATION: 26	MAP ID: 18							
NAME:CIRCLE K 7505ADDRESS:450 S WICKHAM RDMELBOURNE FL 32904BREVARDCONTACT:STEVE BELINSOURCE:EPA	REV: 6/6/06 ID1: FLD984254698 ID2: STATUS: STATUS: NLR PHONE: 8136898161								
SITE INFORMATION									
CONTACT INFORMATION: STEVE BELIN 500 FAULKENBURG RD TAMPA FL 336190									
PHONE: 8136898161									
UNIVERSE INFORMATION:									
NAIC INFORMATION									
ENFORCEMENT INFORMATION:									
VIOLATION INFORMATION:									

Target Property:	I-95 @ ELLIS MELBOURNE	ROAD FL 32904	JOB: R10012				
			RCRAGN				
SEARCH ID: 34	DIST/DIR:	0.04 SE	ELEVATION:	26	MAP ID:	19	
NAME: MEDICOMP INC ADDRESS: 7845 ELLIS RD WEST MELBOURI BREVARD CONTACT: SOURCE: EPA	NE FL 32904		REV: ID1: ID2: STATUS: PHONE:	3/10/11 FLD981 SGN	471865		
<u>SITE INFORMATION</u> CONTACT INFORMATION:	7845 ELL	S BUSBY IS RD ELBOURNE FL	329040				
PHONE:	305676	50010					
UNIVERSE INFORMATION: NAIC INFORMATION							
ENFORCEMENT INFORMATION	ON:						
VIOLATION INFORMATION:							

Target Pro	perty: 1-9 ME	95 @ ELLIS ELBOURNE	ROAD FL 32904		JOB:	R10012			
RCRANLR									
SEARCH ID: 7	8 I	DIST/DIR:	0.05 NW	ELEVATION:	18	MAP ID:	: 20		
ADDRESS: 475 S JC MELBO BREVA CONTACT:	URNE FL 32904	LVD	ARMORY	REV: ID1: ID2: STATUS: PHONE:		11 00360529			
SOURCE: EPA									
SITE INFORMATION	<u>r</u>								
CONTACT INFORM	ATION:	MARK V 475 S JOH MELBOU	VIDENER IN RHODES BLVD 3 JRNE FL 329041009						
PHONE:		904823	30277						
UNIVERSE INFORM	ATION:								
NAIC INFORMATIO	<u>N</u>								
ENFORCEMENT INI	FORMATION:								
VIOLATION INFORM	MATION:								

Target Property:	I-95 @ ELLIS MELBOURNE			JOB: R	10012				
RCRAGN									
SEARCH ID: 18	DIST/DIR:	0.05 NW	ELEVATION	N: 18	MAP ID:	20			
AME: FLORIDA DMA NA DDRESS: 475 S JOHN RHODE MELBOURNE FL 32 BREVARD CONTACT: MARK WIDENER OURCE: EPA	ES BLVD	ARMORY	REV: ID1: ID2: STAT PHON	FL000036 US: VGN					
ITE INFORMATION									
CONTACT INFORMATION:	MARK W CAPTAIN PO BOX ST AUGU	1	I						
HONE:	40772253	71							
NIVERSE NAME:									
GN: GENERATES LESS THAN 1	00 KG/MONTH O	F HAZARDOUS V	VASTE						
IC INFORMATION:									
011 - DISCONTINUED, CHANGE	ED, OR UNKNOWN	I							
NFORCEMENT INFORMATIO	NI.								
	<u></u>								
IOLATION INFORMATION:									

I alger I toperty.	@ ELLIS OURNE 1	-		JOB:	R10012
			ERNS		
SEARCH ID: 126 DIS	T/DIR:	0.06 NW	ELEVATION:	25	MAP ID: 21
NAME: ADDRESS: 7618 SILVERSANDS DR WEST MELBOURNE FL BREVARD CONTACT: SOURCE: NRC			REV: ID1: ID2: STATUS PHONE	S: FIXE	2-821543
<u>SITE INFORMATION</u>					
THIS INFORMATION WAS OBTAINED	FROM TH	E NATIONAL	RESPONSE CENTER		
DATE RECEIVED:	12/20/20	006 8:27:09 AM		DA	TE COMPLETE:
12/20/2006 8:34:14 AM CALL TAKER:		CA	LL TYPE:	INC	С
RESPONSIBLE PARTY: PHONE 1: PHONE 2: PHONE 3:					
RESPONSIBLE COMPANY: ORGANIZATION TYPE:		ONDS KITCHE TE ENTERPRIS			
ADDRESS:	WEST N	IELBOURNE I	۲L		
SOURCE:	TELEPI	IONE			
BIODENT BEODIATION					
INCIDENT INFORMATION INCIDENT DESCRIPTION: CALLER S' WAS NOT PROPER VENTILATION.	TATED TH	AT WHILE HE	WAS IN A STORE HE NOT	FICED PAIN	T FUMES IN THE AIR. THERE
INCIDENT TYPE: INCIDENT DATE: DISCOVERED	FIXED 12/18/20	INC 006 8:00:00 AM	CIDENT CAUSE:		KNOWN CIDENT DATE DESC:
DISCOVERED DISTANCE FROM CITY: DIRECTION FROM CITY: LOCATION TOWNSHIP:		LO	TANCE UNITS: CATION SECTION: CATION RANGE:		
AIRCRAFT TYPE: AIRCRAFT ID: AIRCRAFT FUEL CAPACITY UNITS: AIRCRAFT FUEL ON BOARD UNITS: AIRCRAFT HANGER: ROAD MILE MARKER:		AIR AIR AIR AIR BUI	CRAFT MODEL: CRAFT FUEL CAPACIT CRAFT FUEL ON BOAR CRAFT SPOT NUMBER: CRAFT RUNWAY NUM: LDING ID:	D:	
TYPE OF FIXED OBJECT: GENERATING CAPACITY:	OTHER	TYI	WER GEN FACILITY: PE OF FUEL:	NC	
NPDES: PIPELINE TYPE: PIPELINE ABOVE GROUND: PIPELINE COVERED:	ABOVE UNKNO	DO' EXI WN GR	DES COMPLIANCE: F REGULATED: POSED UNDERWATER: ADE CROSSING:	UN NC	IKNOWN IKNOWN) IKNOWN
LOCATION SUBDIVISION: TYPE VEHICLE INVOLVED: DEVICE OPERATIONAL:	YES		ILROAD MILEPOST: OSSING DEVICE TYPE:		
DOT CROSSING NUMBER:	ABOVE	TRA	AKE FAILURE: ANSPORTABLE CONTAI NK REGULATED BY:		IKNOWN IKNOWN
TANK ABOVE GROUND: TANK REGULATED: TANK ID: CAPACITY OF TANK UNITS: ACTUAL AMOUNT UNITS:	UNKNO	CAI AC	PACITY OF TANK: FUAL AMOUNT: ATFORM RIG NAME:		

MEL	BOURNE FL 32	.904						
ERNS								
SEARCH ID: 126 DI	ST/DIR: 0.06	NW ELEVAT	ION: 25	MAP ID:	21			
NAME: ADDRESS: 7618 SILVERSANDS DR WEST MELBOURNE FL BREVARD CONTACT: SOURCE: NRC			EV: 12/31/06 D1: NRC-82 D2: TATUS: FIXED HONE:					
PLATFORM LETTER: LOCATION BLOCK ID:		LOCATION AREA ID:						
DESCRIPTION OF TANK: DCSG NUMBER: STATE LEASE NUMBER: BERTH SLIP NUMBER: INITIAL CONT RELEASE NUM: ALLISION: STRUCTURE NAME: AIRBAG DEPLOYED: SERVICE DISRUPT TIME: IRANSIT BUS FLAG: CR END DATE: FIRE INVOLVED:	UNKNOWN UNKNOWN NO	OCSP NUMBER: PIER DOCK NUMBER CONTIN RELEASE TY CONT RELEASE PER TYPE OF STRUCTUR STRUCT OPERATION DATE NORMAL SERV SERVICE DISRUPT U CR BEGIN DATE: CR CHANGE DATE: FIRE EXTINGUISHEI	TPE: MIT: E: AL: UNKN TCE: NITS:					
ANY EVACUATIONS: WHO EVACUATED: ANY INJURIES: NUMBER HOSPITALIZED: NUMBER FATALITIES: DAMAGE AMOUNT: AIR CORRIDOR DESC: WATERWAY CLOSED: WATERWAY CLOSURE TIME: ROAD DESC: CLOSURE DIRECTION:	NO NO	NUMBER EVACUATE RADIUS OF EVACUATE RADIUS OF EVACUA' NUMBER INJURED: ANY FATALITIES: ANY DAMAGES: AIR CORRIDOR CLO AIR CLOSURE TIME: WATERWAY DESC: ROAD CLOSED: ROAD CLOSURE TIM MAJOR ARTERY:	D: FION: NO SED: NO NO					
TRACK CLOSED: TRACK CLOSED: MEDIUM DESC: BODY OF WATER: NEAREST RIVER MILE MARK: EST DUR OF RELEASE: TRACK CLOSE DIR: ST AGENCY RPT NUM: WEATHER CONDITIONS: WIND SPEED: WATER SUPPLY CONTAM: SHEEN COLOR: SHEEN ODOR DESCRIPTION: CURRENT SPEED: WATER TEMPERATURE:	NO AIR N/A CLEAR UNKNOWN	TRACK DESC: MEDIA INTEREST: ADDTL MEDIUM INF TRIBUTARY OF: RELEASE SECURED: RELEASE RATE: ST AGENCY ON SCEN OTHER AGENCY NO' AIR TEMPERATURE: WIND DIRECTION: SHEEN SIZE: DIR OF SHEEN TRAV WAVE CONDITION: CURRENT DIRECTIO	UNKN IE: NONE FIFIED: EL:	SPHERE				
DESC OF REMEDIAL ACTION:	NONE							
EMPL FATALITY: COMMUNITY IMPACT: EMPLOYEE INJURIES: OCCUPANT FATALITY: ROAD CLOSURE UNITS: SHEEN SIZE UNITS: FED AGENCY NOTIFIED: SHEEN SIZE LENGTH: SHEEN SIZE WIDTH: OFFSHORE: RELEASE RATE UNIT:	NO NONE N	PASS FATALITY: WIND SPEED UNITS: PASSENGER INJURIE CURRENT SPEED UN TRACK CLOSURE UN STATE AGENCY NOT NEAREST RIVER MII SHEEN SIZE LENGTE SHEEN SIZE WIDTH DURATION UNIT: RELEASE RATE RAT	ITS: ITS: IFIED: NONE Æ MARK: UNITS: JNITS:					
NELEASE NATE UNIT:		RELEASE KATE KAL	Ľ•					

Target Property:	I-95 @ ELLIS MELBOURNE			JOB: R100	12	
			ERNS			
SEARCH ID: 126	DIST/DIR:	0.06 NW	ELEVATION:	25	MAP ID:	21
NAME: ADDRESS: 7618 SILVERSAND WEST MELBOURN BREVARD CONTACT: SOURCE: NRC			REV: ID1: ID2: STATUS: PHONE:	12/31/06 NRC-821543 FIXED		
ADDITIONAL INFO:	THE P	HONE NUMBER	OF THE STORE IS 321-953-0	5460		
MATERIAL INFORMATION CHRIS CODE: UN NUMBER: NAME OF MATERIAL: AMOUNT OF MATERIAL: AMOUNT IN WATER:		REA	E NUMBER: CHED WATER: CANS OF PAINT	000000-00-0 NO		
OTHER MATERIAL INFORMAT MOBILE DETAILS INFORMAT TRAIN INFORMATION VESSEL INFORMATION						

Target Property:	I-95 @ ELLIS ROAD MELBOURNE FL 32904	JOB: R10012	
		TRIS	
SEARCH ID: 129	DIST/DIR: 0.07 SE	ELEVATION: 24 MAP ID: 22	
NAME: SOLECTRON CO ADDRESS: 7505 TECHNOLO WEST MELBOU BREVARD CONTACT: JIM ROBERTS SOURCE: EPA		REV: 2/25/10 ID1: 32904SLCTR7505T ID2: STATUS: OPEN PHONE: 3217256993	
SITE_INFORMATION			
SIC INFORMATION			
3672 NA -			
REPORTED INFORMATION	[
REPORTING YEAR:	CONTACT PERSON:	CONTACT PHONE:	
2001	JIM ROBERTS	3217256993	
<u>YEAR</u> <u>C</u>	HEMICAL	ONE TIME RELEASE OTY(LBS)	
2001 LI	EAD COMPOUNDS		

Target Property:	I-95 @ ELLIS ROAD MELBOURNE FL 32904		JOB: R1001	2	
	R	CRAGN			
SEARCH ID: 33	DIST/DIR: 0.07 SE	ELEVATION:	24	MAP ID:	22
NAME: MACK TECHNOLO ADDRESS: 7505 TECHNOLOG WEST MELBOURN BREVARD CONTACT: SOURCE: EPA	FY DR	REV: ID1: ID2: STATUS: PHONE:	3/10/11 FLR000071324 SGN		
<u>SITE INFORMATION</u> CONTACT INFORMATION:	LARRY HINKLE 7505 TECHNOLOGY DR MELBOURNE FL 329041525				
PHONE:	3217256993				
UNIVERSE INFORMATION: NAIC INFORMATION					
ENFORCEMENT INFORMATIO	<u>ON:</u>				
VIOLATION INFORMATION:					

Target Property:	I-95 @ ELLIS ROAD MELBOURNE FL 32904		JOB: R1001	.2	
		RCRAGN			
SEARCH ID: 5	DIST/DIR: 0.08 SE	ELEVATION:	26	MAP ID:	23
NAME: AMERTRON INC ADDRESS: 7736 INDUSTRIAL WEST MELBOURN BREVARD CONTACT: CARL E MIXON SOURCE: EPA	, RD NE FL 32904	REV: ID1: ID2: STATUS: PHONE:	11/13/08 FLD981921158 SGN 3057237308		
<u>SITE INFORMATION</u> CONTACT INFORMATION:	CARL E PO BOX 458 MELBOURNE FL 329040				
PHONE:	3057237308				
UNIVERSE INFORMATION: NAIC INFORMATION					
ENFORCEMENT INFORMATI	<u>ON:</u>				
VIOLATION INFORMATION:					

Target Property:	I-95 @ ELLIS MELBOURNE			JOB: R10	012	
		Ι	RCRANLR			
SEARCH ID: 65	DIST/DIR:	0.08 SE	ELEVATION:	26	MAP ID:	23
NAME: AMERTRON INC ADDRESS: 7736 INDUSTRIAL WEST MELBOURN BREVARD CONTACT: SOURCE: EPA			REV: ID1: ID2: STATUS: PHONE:	3/10/11 FLD9819211 NLR	58	
<u>SITE INFORMATION</u> CONTACT INFORMATION:	CARL E M PO BOX 4 MELBOU		3			
PHONE:	305723	7308				
UNIVERSE INFORMATION:						
SUBJECT TO CORRECTIVE AC	TION (SUBJCA)					
SUBJCA: SUBJCA TSD 3004: SUBJCA NON TSD: SIGNIFICANT NON-COMPLIA BEGINNING OF THE YEAR SN PERMIT WORKLOAD: CLOSURE WORKLOAD: POST CLOSURE WORKLOAD: POST CLOSURE WORKLOAD: PERMITTING /CLOSURE/POS' CORRECTIVE ACTION WORK GENERATOR STATUS: INSTITUTIONAL CONTROL: HUMAN EXPOSURE: GW CONTROLS:	IC: : T-CLOSURE PROG	N - N(N - N(N - N(N - N(N - N(RESS: N - N(N N)))			
LAND TYPE: NAIC INFORMATION		Р				
ENFORCEMENT INFORMATIO	<u>ON:</u>					
VIOLATION INFORMATION:						

		R	CRANLR			
SEARCH ID: 100	DIST/DIR:		ELEVATION:	21	MAP ID:	24
SEARCHIE. 100		0.00111		21	Min iD.	24
NAME: PLASTICS USA ADDRESS: 360 STAN DR MELBOURNE FL 3290	4		REV: ID1: ID2:	3/10/11 FLR000012211		
BREVARD CONTACT: SOURCE: EPA			STATUS: PHONE:	NLR		
<u>SITE INFORMATION</u>						
CONTACT INFORMATION:	NON NO 360 STAN MELBOU					
PHONE:	999999	09999				
UNIVERSE INFORMATION:						
SUBJECT TO CORRECTIVE ACTIO	N (SUBJCA)					
SUBJCA: SUBJCA TSD 3004: SUBJCA NON TSD: SIGNIFICANT NON-COMPLIANCI	E(SNC):	N - NO N - NO N - NO N - NO				
BEGINNING OF THE YEAR SNC: PERMIT WORKLOAD:						
CLOSURE WORKLOAD: POST CLOSURE WORKLOAD: PERMITTING /CLOSURE/POST-Cl	LOSUDE DDOO	 				
CORRECTIVE ACTION WORKLO GENERATOR STATUS:		N - NO N				
INSTITUTIONAL CONTROL: HUMAN EXPOSURE: GW CONTROLS:		Ν				
LAND TYPE:		Р				
NAIC INFORMATION						
326121 - UNLAMINATED PLASTICS 326122 - PLASTICS PIPE AND PIPE F			NG			
ENFORCEMENT INFORMATION:						
AGENCY: TYPE:	STATE DEP NON	DATE: I-COMPLIANCE LE	ITER	95/30/1995		
VIOLATION INFORMATION:						
VIOLATION NUMBER: DETERMINED: CITATION:	1 95/30/199		NSIBLE: MINED BY: VED:	S - STATE S - STATE 96/16/1996		
TYPE:		TATUTE OR REGUI	LATION			
VIOLATION NUMBER: DETERMINED: CITATION: TYPE:	2 95/30/199	5 DETER RESOL	NSIBLE: MINED BY: VED:	S - STATE S - STATE 96/16/1996		
TYPE:	GENERA	TORS - GENERAL				
			-			

Target Property:	I-95 @ ELLIS ROAD MELBOURNE FL 32904	JOB: R10	012
]	RCRANLR	
SEARCH ID: 100	DIST/DIR: 0.08 NW	ELEVATION: 21	MAP ID: 24
NAME: PLASTICS USA ADDRESS: 360 STAN DR MELBOURNE FL 3 BREVARD CONTACT: SOURCE: EPA	32904	REV: 3/10/11 ID1: FLR0000122 ID2: STATUS: STATUS: NLR PHONE: NLR	11
HAZARDOUS WASTE INFORM	IATION:		
D001 - Ignitable waste			

RCRAGN SEARCH ID: 46 DIST/DIR: 0.08 NW ELEVATION: 21 MAP ID: 24 NAME: PLASTICS USA ADDRESS: MAP ID: 1000 24 NAME: PLASTICS USA ADDRESS: IV1308 IV1308 MELOURNE FL 32904 BREVARD IV1308 IV1308 IV1308 STATUS: SGN SGN SGN SUPPORT PHONE: 9999999999 SGN IV1308 SUPPORT STATUS: SGN SGN SGN SUPPORT IV10000012211 SGN SGN SGN SUPPORT SGN SGN SGN SGN SGN SUPPORT SGN PHONE: SGN SGN SGN S26199 - ALL OTHER PLASTICS PRODUCT MANUFACTURING S-STATE IV301995 IV1301995 SGN S26199 - ALL OTHER PLASTICS PRODUCT MANUFACTURING S - STATE IV301995 IV1301995 IV1301995 AGENCY: S - STATE DATE: IV301995 IV1301995 IV1301995 YOLATION INFORMATION: S - STATE S - STATE S - STATE IV301995 <		I-95 @ ELLIS ROAD MELBOURNE FL 32904	•	JOB: R10012		
NAME: PLASTICS USA REV: 11/13/08 ADDRESS: 360 STAN DR DI: FLR000012211 DREBOURNE FL 32904 BREVARD STATUS: SGN CONTACT: NON NOTIFIED STATUS: SGN PHONE: 999999999 SOURCE: EPA STTE INFORMATION UNIVERSE INFORMATION: NAIC INFORMATION 326199 - ALL OTHER PLASTICS PRODUCT MANUFACTURING ENFORCEMENT INFORMATION: AGENCY: S - STATE DATE: 11/30/1995 TYPE: 123 - DEP NON-COMPLIANCE LETTER AGENCY: S - STATE DATE: 11/30/1995 TYPE: 123 - DEP NON-COMPLIANCE LETTER AGENCY: S - STATE DATE: 11/30/1995 TYPE: 123 - DEP NON-COMPLIANCE LETTER AGENCY: S - STATE DATE: 11/30/1995 TYPE: 123 - DEP NON-COMPLIANCE LETTER AGENCY: S - STATE DATE: 11/30/1995 TYPE: 123 - DEP NON-COMPLIANCE LETTER AGENCY: S - STATE DATE: 11/30/1995 TYPE: 123 - DEP NON-COMPLIANCE LETTER VIOLATION INFORMATION: VIOLATION NUMBER: 0001 RESPONSIBLE: S - STATE DETERMINED: 11/30/1995 DETERMINED BY: S - STATE DETERMINED: 51/61/996 TYPE: S - STATE DETERMINED: 11/30/1995 DETERMINED BY: S -			RCRAGN			
ADDRESS: 360 STAN DR MELBOURNE FL 32904 BREVARD STATUS: SGN CONTACT: NON NOTIFIED SUPPOPUBLY SUPPOPUBLY STATUS: SGN PHONE: 999999999 SUPPOPUBLY STATUS: SGN PHONE: 9999999999 SUPPOPUBLY STATUS: SGN PHONE: 9999999999 SUPPOPUBLY STATUS: SGN PHONE: 9999999999 SUPPOPUBLY STATUS: SGN PHONE: 9999999999 SUPPOPUBLY STATUS: SGN STATUS: SGN SUPPOPUBLY STATUS: SGN STATUS: SGN SUPPOPUBLY STATUS: SGN SUPPOPUBLY STATUS: SGN SUPPOPUBLY STATUS: SGN SUPPOPUBLY STATUS: SGN SUPPOPUBLY SUPPOPUBLY STATUS: SGN SUPPOPUBLY SUPPUBLY SUPPOPUBLY SUPPOPUBLY SUPPOPUBLY SUPPOPUBLY SUPPUBLY SUPPUBLY SUPPOPUBLY SUPPUBLY SUPPUBLY SUPPUBLY SUPPUBLY SUPPUBLY SUPPUBLY SUPPUBLY SUPPUBLY SUPUBLY SUPPUBLY SUPUBLY	SEARCH ID: 46	DIST/DIR: 0.08 NW	ELEVATION:	21 M	AP ID:	24
UNIVERSE INFORMATION: NAIC INFORMATION 326199 - ALL OTHER PLASTICS PRODUCT MANUFACTURING ENFORCEMENT INFORMATION: AGENCY: S - STATE DATE: 11/30/1995 TYPE: 123 - DEP NON-COMPLIANCE LETTER AGENCY: S - STATE DATE: 11/30/1995 DATE: 11/30/1995 YUDLATION INFORMATION: VIOLATION NUMBER: 0001 VIOLATION NUMBER: 0001 RESPONSIBLE: S - STATE DETERMINED: 11/30/1995 DETERMINED BY: S - STATE VIOLATION NUMBER: 0002 RESPONSIBLE: S - STATE VIOLATION NUMBER: 0002 RESPONSIBLE: S - STATE DETERMINED: 11/30/1995 DETERMINED BY: S - STATE VIOLATION NUMBER: 0002 RESPONSIBLE: S - STATE DETERMINED: 11/30/1995 DETERMINED BY: S - STATE DETERMINED: 11/30/1995 DETERMINED BY: S - STATE RESOLVED: 51/61/996 S - STATE S - STATE DETERMINED: 11/30/1995 DETERMINED BY: S - STATE D	ADDRESS: 360 STAN DR MELBOURNE FL 329 BREVARD CONTACT: NON NOTIFIED	904	ID1: ID2: STATUS:	FLR000012211 SGN		
NAIC INFORMATION 326199 - ALL OTHER PLASTICS PRODUCT MANUFACTURING ENFORCEMENT INFORMATION: AGENCY: S - STATE DATE: 11/30/1995 TYPE: 123 - DEP NON-COMPLIANCE LETTER AGENCY: S - STATE DATE: TYPE: 123 - DEP NON-COMPLIANCE LETTER VIOLATION INFORMATION: 11/30/1995 VIOLATION NUMBER: 0001 RESPONSIBLE: S - STATE DETERMINED: 11/30/1995 DETERMINED BY: S - STATE TYPE: GENERATOR-OTHER REQUIREMENTS S - STATE VIOLATION NUMBER: 0002 RESPONSIBLE: S - STATE TYPE: GENERATOR-OTHER REQUIREMENTS S - STATE VIOLATION NUMBER: 0002 RESPONSIBLE: S - STATE DETERMINED: 11/30/1995 DETERMINED BY: S - STATE TYPE: GENERATOR-OTHER REQUIREMENTS S - STATE VIOLATION NUMBER: 0002 RESPONSIBLE: S - STATE DETERMINED: 11/30/1995 DETERMINED BY: S - STATE DETERMINED: 11/30/1995 DETERMINED BY: S - STATE DETERMIN	<u>SITE INFORMATION</u>					
326199 - ALL OTHER PLASTICS PRODUCT MANUFACTURING ENFORCEMENT INFORMATION: AGENCY: S - STATE DATE: 11/30/1995 TYPE: 123 - DEP NON-COMPLIANCE LETTER AGENCY: S - STATE DATE: 11/30/1995 TYPE: 123 - DEP NON-COMPLIANCE LETTER 11/30/1995 VIOLATION INFORMATION: VIOLATION NUMBER: 0001 RESPONSIBLE: S - STATE OUTITION: VIOLATION NUMBER: 0001 RESPONSIBLE: S - STATE OUTITION: S - STATE OUTITION: S - STATE DETERMINED BY: S - STATE CITATION: S - STATE OUTITION: S - STATE DETERMINED BY: S - STATE OUTITION: S - STATE DETERMINED S VIOLATION NUMBER: 0002 RESPONSIBLE: S - STATE	UNIVERSE INFORMATION:					
ENFORCEMENT INFORMATION: AGENCY: S - STATE DATE: 11/30/1995 TYPE: 123 - DEP NON-COMPLIANCE LETTER 11/30/1995 AGENCY: S - STATE DATE: 11/30/1995 TYPE: 123 - DEP NON-COMPLIANCE LETTER 11/30/1995 VIOLATION INFORMATION: VIOLATION NUMBER: 0001 RESPONSIBLE: S - STATE VIOLATION NUMBER: 0001 RESPONSIBLE: S - STATE CITATION: 62-730.030 3 RESOLVED: S - STATE TYPE: GENERATOR-OTHER REQUIREMENTS S - STATE VIOLATION NUMBER: 0002 RESPONSIBLE: S - STATE UOLATION NUMBER: 0002 RESPONSIBLE: S - STATE VIOLATION NUMBER: 0002 RESPONSIBLE: S - STATE VIOLATION NUMBER: 0002 RESPONSIBLE: S - STATE VIOLATION NUMBER: 0002 RESPONSIBLE: S - STATE DETERMINED: 11/30/1995 DETERMINED BY: S - STATE RESOLVED: 5/16/1996 S - STATE S - STATE	NAIC INFORMATION					
AGENCY: TYPE:S - STATE 123 - DEP NON-COMPLIANCE LETTER11/30/1995AGENCY: TYPE:S - STATE 123 - DEP NON-COMPLIANCE LETTER11/30/1995VIOLATION INFORMATION:VIOLATION NUMBER: DETERMINED: CITATION:0001 11/30/1995RESPONSIBLE: DETERMINED BY: S - STATES - STATE S - STATEVIOLATION NUMBER: CITATION: CITATION: TYPE:0002 GENERATOR-OTHER REQUIREMENTSS - STATE S - STATEVIOLATION NUMBER: DITERMINED: CITATION NUMBER: DITERMINED: CITATION NUMBER: DITERMINED: S / 16/19960002 DITERMINED BY: S - STATE S - STATEVIOLATION NUMBER: DITERMINED: CITATION NUMBER: DITERMINED: CITATION NUMBER: DITERMINED: S - STATE0002 DITERMINED BY: S - STATE S - STATEVIOLATION NUMBER: DITERMINED: CITATION: M O CFR 262.11 S / 16/1996RESPONSIBLE: S - STATES - STATE DITERMINED: S - STATES - STATE S - STATEVIOLATION S: DITERMINED: S - STATES - STATE S - STATEVIOLATION NUMBER: DITERMINED: S - STATE0002 S - STATEVIOLATION NUMBER: DITERMINED: S - STATE0002 S - STATEVIOLATION S: DITERMINED S - STATES - STATE S - STATEVIOLATION S: DITERMINED: S - STATES - STATE S - STATES - STATE DITERMINED: S - STATES - STATE S - STATES - STATE DITE	326199 - ALL OTHER PLASTICS PF	RODUCT MANUFACTURING				
TYPE:123 - DEP NON-COMPLIANCE LETTERAGENCY: TYPE:S - STATE 123 - DEP NON-COMPLIANCE LETTER11/30/1995VIOLATION INFORMATION:XVIOLATION NUMBER: DETERMINED:0001 11/30/1995RESPONSIBLE: DETERMINED BY: 5 - STATES - STATE S - STATEVIOLATION:0001 11/30/1995RESPONSIBLE: DETERMINED BY: S - STATES - STATE S - STATEVIOLATION NUMBER: TYPE:0002 GENERATOR-OTHER REQUIREMENTSS - STATE DETERMINED BY: S - STATEVIOLATION NUMBER: DETERMINED: CITATION: RESOLVED: S - STATE0002 S - STATE DETERMINED BY: S - STATEVIOLATION NUMBER: DETERMINED: CITATION: RESOLVED: S - STATE0002 S - STATE S - STATEVIOLATION NUMBER: DETERMINED: S - STATE0002 S - STATE DETERMINED BY: S - STATEVIOLATION NUMBER: DETERMINED: S - STATE0002 S - STATE DETERMINED BY: S - STATEVIOLATION NUMBER: DETERMINED: S - STATE0002 S - STATE DETERMINED BY: S - STATEVIOLATION S - STATE DETERMINED: S - STATES - STATE S - STATEDETERMINED: CITATION: RESOLVED: S - STATES - STATE S - STATE	ENFORCEMENT INFORMATION	<u>I:</u>				
TYPE:123 - DEP NON-COMPLIANCE LETTERVIOLATION INFORMATION:VIOLATION NUMBER:0001RESPONSIBLE:S - STATEDETERMINED:11/30/1995DETERMINED BY:S - STATECITATION:62-730.030 3RESOLVED:5/16/1996TYPE:GENERATOR-OTHER REQUIREMENTSVIOLATION NUMBER:0002RESPONSIBLE:S - STATEDETERMINED:11/30/1995DETERMINED BY:S - STATECITATION:40 CFR 262.11S - STATERESOLVED:5/16/1996				11/30/1995		
VIOLATION NUMBER:0001RESPONSIBLE:S - STATEDETERMINED:11/30/1995DETERMINED BY:S - STATECITATION:62-730.030 3RESOLVED:5/16/1996TYPE:GENERATOR-OTHER REQUIREMENTSVIOLATION NUMBER:0002RESPONSIBLE:S - STATEDETERMINED:11/30/1995DETERMINED BY:S - STATECITATION:40 CFR 262.11RESOLVED:5/16/1996				11/30/1995		
DETERMINED: 11/30/1995 DETERMINED BY: S - STATE CITATION: 62-730.030 3 S S RESOLVED: 5/16/1996 S S S TYPE: GENERATOR-OTHER REQUIREMENTS S - STATE VIOLATION NUMBER: 0002 RESPONSIBLE: S - STATE DETERMINED: 11/30/1995 DETERMINED BY: S - STATE CITATION: 40 CFR 262.11 S - STATE S - STATE RESOLVED: 5/16/1996 S - STATE S - STATE	VIOLATION INFORMATION:					
DETERMINED: 11/30/1995 DETERMINED BY: S - STATE CITATION: 40 CFR 262.11 S	DETERMINED: CITATION: RESOLVED:	11/30/1995 DE ' 62-730.030 3 5/16/1996	FERMINED BY:			
	DETERMINED: CITATION: RESOLVED:	11/30/1995 DE ' 40 CFR 262.11 5/16/1996	FERMINED BY:			

Target Property:	I-95 @ ELLIS ROAD MELBOURNE FL 32904		JOB: R100	12	
		ERNS			
SEARCH ID: 119	DIST/DIR: 0.09 SE	ELEVATION:	26	MAP ID:	25
NAME: J and S CORVETTE ADDRESS: 7630 INDUSTRIAL WEST MELBOURN BREVARD CONTACT: SOURCE: EPA	ST	REV: ID1: ID2: STATUS: PHONE:	10/30/91 237672 FIXED FACIL	ITY	
SPILL INFORMATION DATE OF SPILL:	10/30/91 TIME OF S	PILL: 1200			
PRODUCT RELEASED (1): QUANTITY (1): UNITS (1):	OILS PAINTS AND THINNERS 0 UNK				
PRODUCT RELEASED (2): QUANTITY (2): UNITS (2):					
PRODUCT RELEASED (3): QUANTITY (3): UNITS (3):					
MEDIUM/MEDIA AFFECTED AIR: LAND: WATER: WATERBODY AFFECTED BY I	YES FIXED FAC NO OTHER:	ATER: NO CILITY: NO NO			
<u>CAUSE OF RELEASE</u> DUMPING: NATURAL PHENOMENON: OTHER CAUSE: UNKNOWN:	NO EQUIPMEN NO OPERATOI NO TRANSP. A NO	R ERROR:	NO NO NO		
ACTIONS TAKEN: NONE RELEASE DETECTION: BODY MISC. NOTES: CALL		NG FOR SOME TIME			
DISCHARGER INFORMATION DISCHARGER ID: TYPE OF DISCHARGER: NAME OF DISCHARGER: ADDRESS:	237672 PRIVATE ENTERPRISE J and S CORVETTES 7630 INDUSTRIAL ST WEST MELBORNE FL 32904	DUN and BRADST	TREET :		

Target Property:	I-95 @ ELLIS ROAD MELBOURNE FL 32904		JOB: R100	12	
		RCRAGN			
SEARCH ID: 31	DIST/DIR: 0.09 SE	ELEVATION:	26	MAP ID:	25
NAME: J and S CORVETTH ADDRESS: 7630 INDUSTRIAL WEST MELBOURI BREVARD CONTACT: SOURCE: EPA	L ST	REV: ID1: ID2: STATUS: PHONE:	3/10/11 FLD984229658 SGN	3	
SITE INFORMATION					
UNIVERSE INFORMATION: NAIC INFORMATION					
ENFORCEMENT INFORMATI	<u>ON:</u>				
VIOLATION INFORMATION:					

SEARCH ID: 38 DISTOIR: 0.09 NW ELEVATIOR: 2 MAP ID: 2 NAME: WICKO-TECHNOLOGY OF BEVARD INC. KEV. HARDING: HARDIN: HARDIN: 1000000000000000000000000000000000000	Target Property:I-95 @ ELLIS ROADMELBOURNE FL 329	0001
NAME: MICRO-TECHNOLOGY OF BREVARD INC ADDRESS: 255 WEST DR MELBOURNE FL 3204 MELBOURNE		RCRAGN
ADDRESS: 255 WEST DR MELPOOTNE FL 32904 TD1: STATUS: FLR000162008 MELPOOTNE FL 32904 TD2: STATUS: SGN STATUS: SGN SOURCE: FPA STATUS: SGN SGN/FCANTONCOMPTION: N=NO SUBICA: N=NO SIGN/FCANT NON-COMPTIANCE(SNC): N=NO SIGN/FCANT NON-COMPTIANCE(SNC): N=NO SIGN/FCANT NON-COMPTIANCE(SNC): N=NO SIGN/FCANT NON-COMPTIANCE(SNC): N=NO SIGN/FCANT NON-COMPTIANCE PROGRESS:	SEARCH ID: 38 DIST/DIR: 0.09 N	W ELEVATION: 23 MAP ID: 26
CONTACT INFORMATION: KEVIN ALLGOOD 255 WEST DR MELBOURNE FL 329041043 PHONE: 3217331766 UNVERSE INFORMATION: SUBJECT TO CORRECTIVE ACTION (SUBJCA) SUBJECT TO CORRECTIVE ACTION (SUBJCA) N - NO SUBJECT TO CORRECTIVE ACTION (SUBJCA) SUBJECT TO CORRECTIVE ACTION (SUBJCA) SUBJECT TO CORRECTIVE ACTION (SUBJCA) N - NO SUBJECT TO SUBJECT TO CORRECTIVE ACTION (SUBJCA) N - NO SUBJECT TO SUBJECT TO CORRECTIVE ACTION (SUBJCA) N - NO SUBJECT TO SUBJECT SUBJECTIVE ACTION (SUBJCA) N - NO SUBJECT NON-COMPLIANCE(SNC): N - NO BEGINING OF THE YEAR SNC: M PERMIT WORKLOAD:	ADDRESS: 255 WEST DR MELBOURNE FL 32904 BREVARD CONTACT:	ID1: FLR000162008 ID2: STATUS: SGN
255 WERT DR MELBOURNE FL 329041043 PHONE: 3217331766 INIVERSE INFORMATION: N SUBJECT TO CORRECTIVE ACTION (SUBJCA) N - NO SUBJECA TSD S004: N - NO SUBJECA NON TSD: N - NO SUBJECA TO NON-COMPLIANCE(SNC): N - NO SUBJECA TSD NON-COMPLIANCE(SNC): N - NO SUBJECA TO NON-COMPLIANCE(SNC): N - NO PERMIT WORKLOAD:	<u>SITE INFORMATION</u>	
INIVIERSE INFORMATION: SUBJECT TO CORRECTIVE ACTION (SUBJECA) SUBJECA: N - NO SUBJECA TSD 3004: N - NO SUBJECA TSD 7004: N - NO SIGNIFICANT NON-COMPLIANCE(SNC): N - NO BEGINNIKO GOT THE YEAR SNC: PERMITTING (CLOSURE PORCENSE: PERMITING (CLOSUREPOST-CLOSURE PROGRESS:	255 WEST DR	
SUBJECT TO CORRECTIVE ACTION (SUBJCA) SUBJCA: N - NO SUBJCA TSD 3004: N - NO SUBJCA TSD 3004: N - NO SUBJCA NON TSD: N - NO SUBICATION:COMPLIANCE(SNC): N - NO BEGINNING OF THE YEAR SNC:	PHONE: 3217331766	
SUBICA: N - NO SUBICA TSD 3004: N - NO SUBICA TSD 3004: N - NO SUBICA TSD 3004: N - NO SUBICA NON TSD: N - NO BEGINNING OF THE YEAR SNC: PERMIT WORKLOAD: COSURE WORKLOAD: COSURE WORKLOAD: PERMITY WORKLOAD: PERMITY WORKLOAD: COSURE WORKLOAD: PERMITY WORKLOAD: PERMITY WORKLOAD: PERMITY WORKLOAD: PERMITY WORKLOAD: SQG - SMALL QUANTITY GENERATOR: GENERATES 100 - 1000 KG/MONTH OF HAZARDOUS WASTE PERMITY WORKLOAD: N - NO GENERATOR STATUS: SQG - SMALL QUANTITY GENERATOR: GENERATES 100 - 1000 KG/MONTH OF HAZARDOUS WASTE PREPOSURE: N - NO GENERATOR STATUS: N - NO GENERATOR STATUS: SQG - SMALL QUANTITY GENERATOR: GENERATES 100 - 1000 KG/MONTH OF HAZARDOUS WASTE PREPOSURE: GUR CONTROLS: N - NO GWC CONTROLS: N - NO GWC CONTROLS: LAND TYPE: P NAIC INFORMATION S15931 - CURRENT-CARRYING WIRING DEVICE MANUFACTURING 	UNIVERSE INFORMATION:	
SUBICA TSD 3004: N - NO SUBICA NON TSD: N - NO SIGNIFICANT NON-COMPLIANCE(SNC): N - NO BEGINNING OF THE YEAR SNC:	SUBJECT TO CORRECTIVE ACTION (SUBJCA)	
	SUBJCA TSD 3004: SUBJCA NON TSD: SIGNIFICANT NON-COMPLIANCE(SNC): BEGINNING OF THE YEAR SNC: PERMIT WORKLOAD: CLOSURE WORKLOAD: POST CLOSURE WORKLOAD: POST CLOSURE WORKLOAD: PERMITTING /CLOSURE/POST-CLOSURE PROGRESS: CORRECTIVE ACTION WORKLOAD: GENERATOR STATUS: KG/MONTH OF HAZARDOUS WASTE INSTITUTIONAL CONTROL: HUMAN EXPOSURE: GW CONTROLS: LAND TYPE: NAIC INFORMATION 335931 - CURRENT-CARRYING WIRING DEVICE MANUFAGE ENFORCEMENT INFORMATION: VIOLATION INFORMATION: HAZARDOUS WASTE INFORMATION: F002 - The following spent halogenated solvents: Tetrachloroethy 1,1,2-trichloro-1,2,2-trifluoroethane, ortho-dichlorobenzene, trichl containing, before use, a total of ten percent or more (by volume) of the second solvent of th	N - NO N - NO N - NO SQG - SMALL QUANTITY GENERATOR: GENERATES 100 - 1000 N P CTURING

Target Property:	I-95 @ ELLIS ROAD MELBOURNE FL 32904	JO	DB: R10012	
	Į	RCRANLR		
SEARCH ID: 88	DIST/DIR: 0.10 NW	ELEVATION: 24	MAP ID:	27
NAME: KANTHAL AB GR ADDRESS: 360 E DR MELBOURNE FL 3 BREVARD CONTACT: SOURCE: EPA		ID1: ID2:	3/10/11 FLD982113177 NLR	
<u>SITE INFORMATION</u> CONTACT INFORMATION:	OLA ROLLEN 360 E DR MELBOURNE FL 329040			
PHONE: <u>UNIVERSE INFORMATION:</u> <u>NAIC INFORMATION</u> ENFORCEMENT INFORMATIO	3059842561			
VIOLATION INFORMATION:				

Target Property:	I-95 @ ELLIS ROA MELBOURNE FL 3			JOB: R100	012	
		ERNS				
SEARCH ID: 121	DIST/DIR: 0.11	1 NW ELEV	ATION:	25	MAP ID:	28
NAME: SALVAGE UNLIM ADDRESS: 7629 CORAL DR WEST MELBOURI BREVARD CONTACT: SOURCE: EPA			REV: ID1: ID2: STATUS: PHONE:	11/3/93 346008 HIGHWAY R	ELATED	
SPILL INFORMATION DATE OF SPILL:	11/3/93 T	TIME OF SPILL: 1200)			
PRODUCT RELEASED (1): QUANTITY (1): UNITS (1):	OIL, MISC: MOTOR 0 UNK					
PRODUCT RELEASED (2): QUANTITY (2): UNITS (2):	ETHYLENE GLYCOL 0 UNK					
PRODUCT RELEASED (3): QUANTITY (3): UNITS (3):	HYDRAULIC OIL 0 UNK					
MEDIUM/MEDIA AFFECTED AIR: LAND: WATER: WATERBODY AFFECTED BY	YES F NO C	GROUNDWATER: NO FIXED FACILITY: NO OTHER: NO SOIL				
<u>CAUSE OF RELEASE</u> DUMPING: NATURAL PHENOMENON: OTHER CAUSE: UNKNOWN:	NO C	EQUIPMENT FAILURE: OPERATOR ERROR: TRANSP. ACCIDENT:		NO NO NO		
ACTIONS TAKEN: NON RELEASE DETECTION: THE MISC. NOTES:		MATERIAL FROM CARS	S ON THE GRO	DUND		
DISCHARGER INFORMATION DISCHARGER ID: TYPE OF DISCHARGER: NAME OF DISCHARGER: ADDRESS:	N 346008 PRIVATE ENTERPRIS SALVAGE UNLIMITE 7629 CORAL DRIVE WEST MELBORNE FL	SE ED	N and BRADST	FREET :		

	MELBOURNE FL 329	/04				
		RCRANLR				
SEARCH ID: 68	DIST/DIR: 0.11 N	W ELEVA	TION:	25	MAP ID:	28
NAME: AUTO SALVAGE UN ADDRESS: 7629 CORAL DR WEST MELBOURNE BREVARD CONTACT: SOURCE: EPA			REV: ID1: ID2: STATUS: PHONE:	6/6/06 FLR000084301 NLR		
<u>SITE INFORMATION</u> UNIVERSE INFORMATION: NAIC INFORMATION						
ENFORCEMENT INFORMATION	<u>v:</u>					
AGENCY: TYPE:	S - STATE 123 - DEP NON-CO	DATE: OMPLIANCE LETTER		4/29/2002		
AGENCY: TYPE:	S - STATE 123 - DEP NON-CO	DATE: OMPLIANCE LETTER		4/29/2002		
VIOLATION INFORMATION:						
VIOLATION NUMBER: DETERMINED: CITATION: RESOLVED: TYPE:	0001 12/12/2001 40 CFR 262.11 10/29/2002 GENERATOR-OTI	RESPONSIBLE: DETERMINED BY: HER REQUIREMENTS		S - STATE S - STATE		
VIOLATION NUMBER: DETERMINED: CITATION: RESOLVED: TYPE:	0002 12/21/2001 40 CFR 279.22 C 7/11/2002 USED OIL RECYC	RESPONSIBLE: DETERMINED BY: LING		S - STATE S - STATE		
VIOLATION NUMBER: DETERMINED: CITATION: RESOLVED: TYPE:	0003 12/12/2001 40 CFR 279.22 D 7/11/2002 USED OIL RECYC	RESPONSIBLE: DETERMINED BY: CLING		S - STATE S - STATE		
VIOLATION NUMBER: DETERMINED: CITATION: RESOLVED: TYPE:	0004 12/12/2001 40 CFR 279.22 B 7/11/2002 USED OIL RECYC	RESPONSIBLE: DETERMINED BY: CLING		S - STATE S - STATE		
VIOLATION NUMBER: DETERMINED: CITATION: RESOLVED: TYPE:	0005 12/12/2001 40 CFR 279.24 7/11/2002 USED OIL RECYC	RESPONSIBLE: DETERMINED BY: CLING		S - STATE S - STATE		

Target Property:	I-95 @ ELLIS ROAD MELBOURNE FL 3290)4	JOB: R1	0012
		RCRAGN		
SEARCH ID: 7	DIST/DIR: 0.11 N	W ELEVATION	N: 25	MAP ID: 28
NAME: AUTO SALVAGE ADDRESS: 7629 CORAL DR MELBOURNE FL		REV: ID1: ID2:	3/10/11 FLR000084	301
BREVARD CONTACT: SOURCE: EPA		STAT PHON		
SITE INFORMATION				
UNIVERSE TYPE:				
CEG - CONDITIONALLY EXEN WASTE	/IPT SMALL QUANTITY GENE	ERATORS: GENERATES LESS	THAN 100 KG/MON	NTH OF HAZARDOUS
SIC INFORMATION:				
5015 - WHOLESALE TRADE - N	MOTOR VEHICLE PARTS, USE	ED		
ENFORCEMENT INFORMAT	<u>ION:</u>			
AGENCY: TYPE:	S - STATE 123 - DEP NON-CO	DATE: MPLIANCE LETTER	29-APR-02	
VIOLATION INFORMATION:	<u>.</u>			
VIOLATION NUMBER: DETERMINED: CITATION: TYPE:	0001 21-DEC-01 40 CFR 262.11 CGP CENEPATO	RESPONSIBLE: DETERMINED BY: RESOLVED: R GENERAL REQUIREMENTS	S - STATE S - STATE	
VIOLATION NUMBER:	0002	RESPONSIBLE:	, S - STATE	
DETERMINED:	21-DEC-01	DETERMINED BY:	S - STATE	
CITATION: TYPE:	40 CFR 279.22(C) UOS	RESOLVED:	11-JUL-02	
VIOLATION NUMBER:	0003	RESPONSIBLE:	S - STATE	
DETERMINED: CITATION:	12-DEC-01 40 CFR 269.22(D)	DETERMINED BY: RESOLVED:	S - STATE 11-JUL-02	
TYPE:	40 CH (20).22(D) UOS	KESOL VED.	11 901 02	
VIOLATION NUMBER:	0004	RESPONSIBLE:	S - STATE	
DETERMINED: CITATION:	12-DEC-01 40 CFR 269.22(B)	DETERMINED BY: RESOLVED:	S - STATE 11-JUL-02	
TYPE:	UOS			
VIOLATION NUMBER:	0005 12-DEC-01	RESPONSIBLE: DETERMINED BY:	S - STATE S - STATE	
DETEDMINED.	17-175401			
DETERMINED: CITATION:	40 CFR 269.24	RESOLVED:	11-JUL-02	
CITATION:		RESOLVED:	11 - JUL-02	
	40 CFR 269.24	RESOLVED:	11-JUL-02	

Target Property:I-95 @ ELLIS ROAD MELBOURNE FL 32904				JOB: R1001	2					
RCRANLR										
SEARCH ID: 77	DIST/DIR:	0.11 SE	ELEVATION:	26	MAP ID:	29				
NAME: FINISHMASTER ADDRESS: 7025 INDUSTRIAL MELBOURNE FL 3 BREVARD CONTACT: MIKE COMBS SOURCE: EPA			REV: ID1: ID2: STATUS: PHONE:	6/6/06 FLR000068353 NLR 9545654801						
<u>SITE INFORMATION</u> CONTACT INFORMATION:	MIKE CON 7025 INDU MELBOUR	MBS STRIAL RD W NE FL 32904								
PHONE:	9545654	801								
UNIVERSE INFORMATION: NAIC INFORMATION										
ENFORCEMENT INFORMATIC	<u>DN:</u>									
VIOLATION INFORMATION:										

Target Property:	I-95 @ ELLIS ROAD MELBOURNE FL 32904	•	JOB: R1001	2	
		RCRAGN			
SEARCH ID: 17	DIST/DIR: 0.11 SE	ELEVATION:	26	MAP ID:	29
NAME: FINISHMASTER ADDRESS: 7025 W INDUSTRI MELBOURNE FL BREVARD CONTACT: SOURCE: EPA		REV: ID1: ID2: STATUS: PHONE:	3/10/11 FLR000068353 VGN		
SITE INFORMATION					
UNIVERSE TYPE:					
CEG - CONDITIONALLY EXEM WASTE	IPT SMALL QUANTITY GENERATOR	S: GENERATES LESS THAN	100 KG/MONTH	OF HAZARDO	DUS
SIC INFORMATION:					
0011 - DISCONTINUED, CHANC	GED, OR UNKNOWN				
ENFORCEMENT INFORMATI	<u>ON:</u>				
VIOLATION INFORMATION:					
<u>VIOLATION INFORMATION:</u>					

Target Property:I-95 @ ELLIS ROAD MELBOURNE FL 32904				JOB: R	10012				
RCRAGN									
SEARCH ID: 52	DIST/DIR:	0.11 SE	ELEVATION:	26	MAP ID:	30			
NAME: SHARPES BODY S ADDRESS: 7731 INDUSTRIAL WEST MELBOURN BREVARD CONTACT: SOURCE: EPA	. ST		REV: ID1: ID2: STATUS: PHONE:	3/10/11 FLD98216 SGN	1671				
<u>SITE INFORMATION</u> CONTACT INFORMATION:	7731 INDUS	SILL-OWNER STRIAL ST LBOURNE FL 329010							
PHONE:	30572719	922							
UNIVERSE INFORMATION: NAIC INFORMATION ENFORCEMENT INFORMATIO	<u>ON:</u>								
VIOLATION INFORMATION:									

Target Property:	I-95 @ ELLIS ROAD MELBOURNE FL 32904	JOB: R10012			
		UST			
SEARCH ID: 148	DIST/DIR: 0.11 NW	ELEVATION:	24	MAP ID:	31
NAME: MOXLEY CONSTR ADDRESS: 7619 CORAL DR MELBOURNE FL 3 BREVARD CONTACT: JOSEPH H GLOVE SOURCE:	32904	REV: ID1: ID2: STATUS: PHONE:	4/4/11 058841220 8841220.00 CLOSED KEN MARSHA	LL	
<u>SITE INFORMATION</u>					
TOTAL NUMBER OF TANKS:	2				
FACILITY TYPE: DEP CO:	C - FUEL USER/NON-RE N	TAIL			
TANK INFORMATION					
TANK ID: TVI: INSTALLED:	1 TANK	STATUS: DEP CO: STAT DATE:	CLOSED N 01-FEB-1994		
TK STAT: CAPACITY(GAL): CONTENT: PLACE: TYPE:	B - REMOVED 110 O - NEW/LUBE OIL ABOVEGROUND C - FUEL USER/NON-RE	TAIL			
TANK ID: TVI: INSTALLED:	2 TANK	STATUS: DEP CO: STAT DATE:	CLOSED N 01-FEB-1994		
TK STAT: CAPACITY(GAL): CONTENT: PLACE: TYPE:	B - REMOVED 110 O - NEW/LUBE OIL ABOVEGROUND C - FUEL USER/NON-RE	TAIL			

Target Property:	I-95 @ ELLIS ROAD MELBOURNE FL 32904	JC)B: R10012							
	RCRAGN									
SEARCH ID: 19	DIST/DIR: 0.12 SE	ELEVATION: 26	5 MAP ID:	32						
NAME: FLORIDA SHEET I ADDRESS: 7791 INDUSTRIAL WEST MELBOURN BREVARD CONTACT: SOURCE: EPA		ID1: ID2:	3/10/11 FLD982174583 SGN							
SITE INFORMATION										
CONTACT INFORMATION:	CHRISTIAN SKOPPE 7791 INDUSTRIAL ST WEST MELBOURNE FL 3290	040								
PHONE:	4077240900									
UNIVERSE INFORMATION:										
NAIC INFORMATION										
ENFORCEMENT INFORMATIO										
VIOLATION INFORMATION:										

Target Property:		JOB: R100	12		
]	RCRANLR			
SEARCH ID: 74	DIST/DIR: 0.13 NW	ELEVATION:	27	MAP ID:	33
NAME: COLOUR PRINTIN ADDRESS: 7608 CORAL DR MELBOURNE FL 3 BREVARD CONTACT: SOURCE: EPA		REV: ID1: ID2: STATUS: PHONE:	3/10/11 FLD98426308' NLR	7	
<u>SITE INFORMATION</u> CONTACT INFORMATION:	NON NOTIFIER 7608 CORAL DR -B MELBOURNE FL 329040				
PHONE:	9999999999				
UNIVERSE INFORMATION: NAIC INFORMATION					
MAIL INFORMATION					
ENFORCEMENT INFORMATION	<u>ON:</u>				
VIOLATION INFORMATION:					

Target P	roperty:	I-95 @ ELLIS MELBOURNE			JOB: R1001	2	
			l	RCRANLR			
SEARCH ID:	64	DIST/DIR:	0.13 NW	ELEVATION:	27	MAP ID:	33
ADDRESS: 7608 WES	T MELBOURN VARD	NE FL 32904		REV: ID1: ID2: STATUS: PHONE:	6/6/06 FLD984256818 NLR 4077245518		
SITE INFORMATI	<u>ON</u>						
CONTACT INFOR	RMATION:	7608 COF	BENNINGER AL DR ELBOURNE FL 32	9040			
PHONE:		407724	5518				
UNIVERSE INFOI	RMATION:						
NAIC INFORMAT	<u>'ION</u>						
ENFORCEMENT	INFORMATIO	<u>ON:</u>					
VIOLATION INFO							

Target Property:	I-95 @ ELLIS MELBOURNE			JOB: R100	012	
			RCRAGN			
SEARCH ID: 4	DIST/DIR:	0.13 NW	ELEVATION:	27	MAP ID:	33
NAME: ALL PRO AUTO C ADDRESS: 7608 CORAL DR WEST MELBOURI BREVARD CONTACT: SOURCE: EPA			REV: ID1: ID2: STATUS: PHONE:	3/10/11 FLD98425681 VGN	8	
SITE INFORMATION						
UNIVERSE TYPE:						
CEG - CONDITIONALLY EXEM WASTE	PI SMALL QUANT	III GENERATO	KS: GENERATES LESS TH	AN 100 KG/MONT	H OF HAZARD	005
SIC INFORMATION: 011 - DISCONTINUED, CHANG 011 - DISCONTINUED, CHANG	ED, OR UNKNOWN ED, OR UNKNOWN	[[
ENFORCEMENT INFORMATI	<u>ON:</u>					
VIOLATION INFORMATION:						

Target Property:	I-95 @ ELLIS ROAD MELBOURNE FL 32904	JOB:	R10012
		TRIS	
SEARCH ID: 127	DIST/DIR: 0.13 SE	ELEVATION: 24	MAP ID: 34
NAME: AMERTRON INC ADDRESS: 7800 TECHNOLOG WEST MELBOUR BREVARD CONTACT: SALLY J MIXON SOURCE: EPA		ID2: STATUS: OPE)4MRTRN7800T
<u>SITE_INFORMATION</u>			
SIC INFORMATION			
3621			
REPORTED INFORMATION			
REPORTING YEAR:	CONTACT PERSON:	CONTACT PHONE:	
2001	SALLY J. MIXON	3217237308	
2002	SALLY J. MIXON	3217237308	
<u>YEAR</u> <u>CH</u>	EMICAL	ONE TIME RELEA	SE OTY(LBS)
2001 LEA	AD	0	
2002 LEA		0	
OFF SITE TREATMENT LOCA	ATION		

	I-95 @ ELLIS R MELBOURNE F			JOB: R100	12	
		F	RCRANLR			
SEARCH ID: 73	DIST/DIR: 0	0.15 NW	ELEVATION:	20	MAP ID:	35
NAME: CNC CABINET COM ADDRESS: 395 STAN DR MELBOURNE FL 329 BREVARD CONTACT: SOURCE: EPA			REV: ID1: ID2: STATUS: PHONE:	3/10/11 FLR000118448 NLR	}	
<u>SITE INFORMATION</u>						
CONTACT INFORMATION:	360 STAN D	DODMANSEE R NE FL 329041094	1			
PHONE:	32195634	70				
UNIVERSE INFORMATION:						
SUBJECT TO CORRECTIVE ACTIO	ON (SUBJCA)					
SUBJCA: SUBJCA TSD 3004: SUBJCA NON TSD: SIGNIFICANT NON-COMPLIANC BEGINNING OF THE YEAR SNC: PERMIT WORKLOAD: CLOSURE WORKLOAD: POST CLOSURE WORKLOAD: PERMITTING /CLOSURE/POST-C CORRECTIVE ACTION WORKLO GENERATOR STATUS:	CLOSURE PROGR	N - NC N - NC N - NC N - NC ESS: N - NC N)))			
INSTITUTIONAL CONTROL: HUMAN EXPOSURE: GW CONTROLS: LAND TYPE.		N P				
LAND TYPE: NAIC INFORMATION		P				
562998 - ALL OTHER MISCELLAN	EOUS WASTE MAN	ACEMENT SET	DVICES			
		AUDIVIDINI SEF	(VICEO			
ENFORCEMENT INFORMATION	<u>:</u>					
VIOLATION INFORMATION:						
HAZARDOUS WASTE INFORMA	TION:					
D001 - Ignitable waste F003 - The following spent non-halog cyclohexanone, and methanol; all spen solvent mixtures/blends containing, be or more of those solvents listed in F00	t solvent mixtures/ bl	ends containing, of the above non	before use, only the above s halogenated solvents, and	pent non- halogenate a total of ten percent	ed solvents; and a or more (by volu	all spent ime) of one

Target Property:	I-95 @ ELLIS ROAD JOB: R10012 MELBOURNE FL 32904					
	F	RCRAGN				
SEARCH ID: 12	DIST/DIR: 0.15 NW	ELEVATION:	20	MAP ID:	35	
NAME: CNC CABINET CO ADDRESS: 395 STAN DR MELBOURNE FL 3 BREVARD CONTACT: SOURCE: EPA		REV: ID1: ID2: STATUS: PHONE:	7/14/10 FLR000118448 SGN			
<u>SITE INFORMATION</u> CONTACT INFORMATION:	BARRY WOODMANSEE 360 STAN DR MELBOURNE FL 32904					
PHONE:	3219563470					
UNIVERSE INFORMATION:						
NAIC INFORMATION						
ENFORCEMENT INFORMATIO	<u>ON:</u>					
VIOLATION INFORMATION:						

Target Property:	I-95 @ ELLIS MELBOURNE		JOB: R10012			
		RCF	RANLR			
SEARCH ID: 112	DIST/DIR:	0.15 SE	ELEVATION:	26	MAP ID:	36
NAME: UNITED RECYCLE ADDRESS: 7350 TALONA UNI WEST MELBOURN BREVARD CONTACT:	IT AVE E		REV: ID1: ID2: STATUS: PHONE:	3/10/11 FLR000010819 NLR		
SOURCE: EPA						
<u>SITE INFORMATION</u> CONTACT INFORMATION:	7350 TAL	E POWELL ONA AVE UNIT E ELBOURNE FL 329040				
PHONE:	407722	25757				
UNIVERSE INFORMATION:						
NAIC INFORMATION						
ENFORCEMENT INFORMATIO	<u>ON:</u>					
VIOLATION INFORMATION:						

Target Property:I-95 @ ELLIS ROAD MELBOURNE FL 32904		JOB: R10012				
		UST				
SEARCH ID: 138	DIST/DIR: 0.15 SE	ELEVATION:	26	MAP ID:	37	
NAME: 7-ELEVEN FOOD S ADDRESS: 605 S WICKHAM RI MELBOURNE FL 32 BREVARD CONTACT: CATHY WISE SOURCE: FL DEP	D	REV: ID1: ID2: STATUS: PHONE:	4/4/11 059800886 9800886.00 OPEN (407) 532-2037			
<u>SITE INFORMATION</u>						
TOTAL NUMBER OF TANKS:	4					
FACILITY TYPE: DEP CO:	A - RETAIL STATION N					
TANK INFORMATION						
TANK ID: TVI: INSTALLED:	1 TANK 01-NOV-1998	STATUS: DEP CO: STAT DATE:	OPEN N 01-NOV-1998			
TK STAT: CAPACITY(GAL): CONTENT: PLACE: TYPE:	U - IN SERVICE 10000 B - UNLEADED GAS UNDERGROUND A - RETAIL STATION					
TANK ID: TVI: INSTALLED:	2 TANK 01-NOV-1998	STATUS: DEP CO: STAT DATE:	OPEN N 01-NOV-1998			
TK STAT: CAPACITY(GAL): CONTENT: PLACE: TYPE:	U - IN SERVICE 10000 B - UNLEADED GAS UNDERGROUND A - RETAIL STATION					
TANK ID: TVI: INSTALLED:	3 TANK 01-NOV-1998	STATUS: DEP CO: STAT DATE:	OPEN N 01-NOV-1998			
TK STAT: CAPACITY(GAL): CONTENT: PLACE: TYPE:	U - IN SERVICE 10000 B - UNLEADED GAS UNDERGROUND A - RETAIL STATION					
TANK ID: TVI: INSTALLED:	4 TANK 01-NOV-1998	STATUS: DEP CO: STAT DATE:	OPEN N 01-NOV-1998			
TK STAT: CAPACITY(GAL): CONTENT: PLACE: TYPE:	U - IN SERVICE 10000 B - UNLEADED GAS UNDERGROUND A - RETAIL STATION					
1	A - BALL CHECK VALVE C - STEEL					
		- (Continued on ne.	xt page -		

Target Property:		I-95 @ ELLIS ROAD JOB: R10012 IELBOURNE FL 32904					
			UST				
SEARCH ID: 138	DIST/DIR:	0.15 SE	ELEVATION	26	MAP ID:	37	
NAME: 7-ELEVEN FOOD ST ADDRESS: 605 S WICKHAM RI MELBOURNE FL 32 BREVARD CONTACT: CATHY WISE SOURCE: FL DEP)		REV: ID1: ID2: STATU PHONI				
1 1 1 1 2 2 2 2 2 2 2 2 2 2 2 2 2	N - FLOW O - TIGHT P - LEVEI R - DOUB A - BALL C - STEEI M - SPILI N - FLOW O - TIGHT P - LEVEI R - DOUB A - BALL C - STEEI M - SPILI N - FLOW O - TIGHT P - LEVEI R - DOUB A - BALL C - STEEI R - DOUB A - BALL C - STEEI N - SPILI N - FLOW O - TIGHT P - LEVEI P - LEVEI	GAUGES/ALA LE WALL - TAN CHECK VALVE CONTAINMEN SHUT-OFF FILL GAUGES/ALA LE WALL - TAN CHECK VALVE CONTAINMEN SHUT-OFF FILL GAUGES/ALA LE WALL - TAN CHECK VALVE CONTAINMEN SHUT-OFF	RMS NK JACKET E IT BUCKET RMS NK JACKET IT BUCKET IT BUCKET RMS				
PIPING INFORMATION							
TANK ID: 1 1 1 2 2 2 2 3 3 3 4 4 4 4	K - DISPE M - DOUH N - APPR J - PRESS K - DISPE M - DOUH N - APPR J - PRESS K - DISPE M - DOUH N - APPR J - PRESS K - DISPE M - DOUH	URIZED PIPING NSER LINERS BLE WALL - PIP OVED SYNTHE URIZED PIPING NSER LINERS BLE WALL - PIP OVED SYNTHE URIZED PIPING OVED SYNTHE URIZED PIPING NSER LINERS BLE WALL - PIP	YE JACKET TIC MATERIAL S SYSTEM YE JACKET TIC MATERIAL S SYSTEM YE JACKET TIC MATERIAL S SYSTEM				
MONITORING INFORMATION							
<u>TANK ID:</u> 1 1 1 1 1 1	4 - VISUA F - MONI H - MECH K - MONI	L INSPECT PIP L INSPECT DIS FOR DBL WALI IANICAL LINE I TOR DBL WALI	SPENSER LINERS L TANK SPACE LEAK DETECTOR				
				- Continue	d on next page -		

Targ	et Pr	operty:	I-95 @ ELLIS MELBOURNE			JOB: R1001	12	
					UST			
SEARCH	ID:	138	DIST/DIR:	0.15 SE	ELEVATION:	26	MAP ID:	37
NAME: ADDRESS: CONTACT: SOURCE:	605 S MELE BREV	WICKHAM OURNE FL ARD Y WISE			REV: ID1: ID2: STATUS: PHONE:	4/4/11 059800886 9800886.00 OPEN (407) 532-2037		
2 2 2 2 2 3 3 3 3 3 3 3 4 4 4 4 4 4 4 4	L	AUTOMATI	4 - VISUA F - MONI H - MECH K - MONI L - AUTO 2 - VISUA 4 - VISUA F - MONI H - MECH K - MONI L - AUTO 2 - VISUA 4 - VISUA F - MONI H - MECH	TOR DBL WALI HANICAL LINE I TOR DBL WALI OMATIC TANK (AL INSPECT PIP INSPECT DIS TOR DBL WALI HANICAL LINE I TOR DBL WALI MATIC TANK (AL INSPECT PIP INSPECT PIP INSPECT DIS TOR DBL WALI HANICAL LINE I TOR DBL WALI	SPENSER LINERS L TANK SPACE LEAK DETECTOR L PIPE SPACE GAUGING - USTS E SUMPS SPENSER LINERS L TANK SPACE LEAK DETECTOR L PIPE SPACE GAUGING - USTS E SUMPS SPENSER LINERS L TANK SPACE LEAK DETECTOR			

		UST			
SEARCH ID: 145	DIST/DIR: 0.15 NW	ELEVATION:	26	MAP ID:	38
NAME: MELBOURNE CIT ADDRESS: HARPER COMPL MELBOURNE FL BREVARD CONTACT: JOSEPH H GLOVI SOURCE:	32901	REV: ID1: ID2: STATUS: PHONE:	4/4/11 058840315 8840315.00 CLOSED KEN MARSH	ALL	
SITE INFORMATION					
FOTAL NUMBER OF TANKS:	3				
FACILITY TYPE: DEP CO:	C - FUEL USER/NON-R N	ETAIL			
TANK INFORMATION					
FANK ID: FVI: NSTALLED:	1 TANK	STATUS: DEP CO: STAT DATE:	CLOSED N 27-FEB-2004	L	
FK STAT: CAPACITY(GAL): CONTENT: PLACE: FYPE:	E - ENCLOSED/MODIF 550 D - VEHICULAR DIESE ABOVEGROUND C - FUEL USER/NON-R	EL			
FANK ID: FVI: NSTALLED:	2 TANK	STATUS: DEP CO: STAT DATE:	CLOSED N 27-FEB-2004	Ļ	
TK STAT: CAPACITY(GAL): CONTENT: PLACE: TYPE:	E - ENCLOSED/MODIF 550 O - NEW/LUBE OIL ABOVEGROUND C - FUEL USER/NON-R				
FANK ID: FVI: NSTALLED:	3 TANK	STATUS: DEP CO: STAT DATE:	CLOSED N 27-FEB-2004	Ļ	
TK STAT: CAPACITY(GAL): CONTENT: PLACE: TYPE:	E - ENCLOSED/MODIF 550 O - NEW/LUBE OIL ABOVEGROUND C - FUEL USER/NON-R				

Target Proper	ty: I-95 @ ELLIS ROAD MELBOURNE FL 32904	JOB: R10012
		TRIS
SEARCH ID: 128	DIST/DIR: 0.16 SE	ELEVATION: 24 MAP ID: 39
NAME: MSI OF CEN ADDRESS: 7703 TECHN MELBOURN BREVARD CONTACT: SOURCE: EPA		REV: 3/3/11 ID1: 32904MSFCN7703T ID2: STATUS: PHONE: PHONE:
<u>SITE_INFORMATION</u>		
SIC INFORMATION		
NA - 3669		
REPORTED INFORMAT	ION	
REPORTING YEAR:	CONTACT PERSON:	CONTACT PHONE:
2001	MARK CHARLTON	3217250626
2002	ROBERT ALEXANDER	3217250626
2003	FRY COLE	3217250626
2004	KIM TODD	3217250626
2005	FRY COLE	3217250626
YEAR	CHEMICAL	ONE TIME RELEASE QTY(LBS)
2001	LEAD	
2002	LEAD	
2003	LEAD	
2004	LEAD	
2005	LEAD	
2007	LEAD	
OFF SITE TREATMENT	LOCATION	

Target Property:	I-95 @ ELLIS MELBOURNE			JOB:	R10012	
			RCRAGN			
SEARCH ID: 9	DIST/DIR:	0.17 NW	ELEVATION:	27	MAP ID:	40
NAME:BODY DOCTORSADDRESS:7609 TROPIC DRMELBOURNE FL 3BREVARDCONTACT:SOURCE:EPA	32904		REV: ID1: ID2: STATUS: PHONE:	3/10/1 FLD9 VGN	984207282	
<u>SITE INFORMATION</u> <u>UNIVERSE TYPE:</u> CEG - CONDITIONALLY EXEM	PT SMALL OUANT	TY GENERATO	DRS: GENERATES LESS THA	AN 100 KC	G/MONTH OF HAZARI	DOUS
WASTE SIC INFORMATION: 0011 - DISCONTINUED, CHANG 0011 - DISCONTINUED, CHANG ENFORCEMENT INFORMATION VIOLATION INFORMATION:	ED, OR UNKNOWN ED, OR UNKNOWN	ſ				

Target P	roperty:	I-95 @ ELLIS MELBOURNE			JOB: R1001	12	
			R	CRANLR			
SEARCH ID:	70	DIST/DIR:	0.17 NW	ELEVATION:	27	MAP ID:	40
ADDRESS: 7609 MEL				REV: ID1: ID2: STATUS: PHONE:	6/6/06 FLD984207282 NLR 4077256601		
S <u>ITE INFORMATI</u> CONTACT INFOF		7609 TRC	LONGOBARDI,OV PIC DR RNE FL 329040	VNE			
PHONE:		407725	6601				
UNIVERSE INFOI							
NAIC INFORMAT	<u>FION</u>						
ENFORCEMENT	INFORMATI	<u>ON:</u>					
VIOLATION INFO	ORMATION:						

Target Property:	I-95 @ ELLIS ROAD MELBOURNE FL 32904	JOB: R1001	R10012		
	R	CRANLR			
SEARCH ID: 83	DIST/DIR: 0.17 SE	ELEVATION:	26	MAP ID:	41
NAME: HARRIS SANITAT ADDRESS: 7283 TALONA DR MELBOURNE FL 3 BREVARD CONTACT: EPA		REV: ID1: ID2: STATUS: PHONE:	3/10/11 FLD981750565 NLR		
<u>SITE INFORMATION</u> CONTACT INFORMATION:	PETER JURGEL PO BOX 020460 MELBOURNE FL 329020				
PHONE:	4077234455				
UNIVERSE INFORMATION: NAIC INFORMATION					
ENFORCEMENT INFORMATION	<u>2201</u>				

Target Property:I-95 @ ELLIS ROADMELBOURNE FL 329					
	RCRAGN				
SEARCH ID: 60 DIST/DIR: 0.18 N	W ELEVAT	FION: 24		MAP ID:	42
NAME: VM SERVICES ADDRESS: 305 EAST DR MELBOURNE FL 32904 BREVARD CONTACT: SOURCE: EPA]] {	D1: D2:	2/16/10 FLR000124073 VGN		
CONTACT INFORMATION: DON ISSITT 3217688140					
UNIVERSE INFORMATION:					
GOVERNMENT PERFORMANCE AND RESULTS ACT (GPR/ GPRA CA BASELINE UNIVERSE: GPRA CA 2008:	N) NO NO				
SUBJECT TO CORRECTIVE ACTION (SUBJCA) SUBJCA: SUBJCA TSD 3004: SUBJCA NON TSD: SUBJCA TSD DISCRETION: PERMIT WORKLOAD: CLOSURE WORKLOAD: POST CLOSURE WORKLOAD: PERMITTING /CLOSURE/POST-CLOSURE PROGRESS: CORRECTIVE ACTION WORKLOAD: GENERATOR STATUS: TRANSPORTER: UNIVERSAL WASTE: RECYCLER: USED OIL: IMPORTER: MIXED WASTE GENERATOR: ONSITE BURNER EXEMPT: FURNACE EXEMPTION: UNDERGROUND INJECTION:	NO NO NO NO NO CEG NO NO NO NO NO NO NO NO NO NO NO NO NO				
NAIC 1: Manufacturing NAIC 2: NAIC 3: NAIC 4:	Radio and Television Br	oadcasting and V	Wireless Comm	inications Equip	oment

Target Property:I-95 @ ELLIS FMELBOURNE F			JOB:	R10012	
	R	CRANLR			
SEARCH ID: 97 DIST/DIR:	0.18 NW	ELEVATION:	24	MAP ID:	42
NAME: PARAVANT COMPUTER SYSTEM INC ADDRESS: 305 EAST DR MELBOURNE FL 32904 BREVARD CONTACT: SOURCE: EPA		REV: ID1: ID2: STATUS: PHONE:	3/10/11 FLD98 NLR	2125296	
SITE INFORMATION					
CONTACT INFORMATION: NON NOT 305 E DR MELBOUR					
PHONE: 99999999	999				
<u>UNIVERSE INFORMATION:</u> SUBJECT TO CORRECTIVE ACTION (SUBJCA)					
SUBJCA: SUBJCA TSD 3004: SUBJCA NON TSD: SIGNIFICANT NON-COMPLIANCE(SNC): BEGINNING OF THE YEAR SNC: PERMIT WORKLOAD: CLOSURE WORKLOAD: POST CLOSURE WORKLOAD: PERMITTING /CLOSURE/POST-CLOSURE PROGR CORRECTIVE ACTION WORKLOAD: GENERATOR STATUS: INSTITUTIONAL CONTROL: HUMAN EXPOSURE: GW CONTROLS: LAND TYPE: NAIC INFORMATION	N - NO N - NO N - NO N - NO N - NO RESS: N - NO N N P				
ENFORCEMENT INFORMATION:					
VIOLATION INFORMATION:					
HAZARDOUS WASTE INFORMATION: D001 - Ignitable waste					

Target Property:	I-95 @ ELLIS ROAD MELBOURNE FL 32904		JOB: R100	12	
		RCRAGN			
SEARCH ID: 44	DIST/DIR: 0.18 NW	ELEVATION:	24	MAP ID:	42
NAME: PARAVANT COMPU ADDRESS: 305 EAST DR MELBOURNE FL 32 BREVARD CONTACT: SOURCE: EPA		REV: ID1: ID2: STATUS: PHONE:	2/16/10 FLD982125296 SGN	5	
TTE INFORMATION					
JNIVERSE INFORMATION: NAIC INFORMATION					
ENFORCEMENT INFORMATIO	<u>N:</u>				

Target Property:	I-95 @ ELLIS ROAD MELBOURNE FL 32904		JOB: R1001	12	
	Η	RCRANLR			
SEARCH ID: 114	DIST/DIR: 0.18 NW	ELEVATION:	24	MAP ID:	42
NAME: VM SERVICES ADDRESS: 305 EAST DR MELBOURNE FL 3 BREVARD CONTACT: SOURCE: EPA	32904	REV: ID1: ID2: STATUS: PHONE:	3/10/11 FLR000124073 NLR		
<u>SITE INFORMATION</u> CONTACT INFORMATION:	DON ISSITT 305 EAST DR STE D MELBOURNE FL 32904				
PHONE:	3217688140				
UNIVERSE INFORMATION:					
NAIC INFORMATION					
ENFORCEMENT INFORMATION:					

Target Property	y: I-95 @ ELLIS ROAD MELBOURNE FL 32904	JOB: R	10012
		RCRAGN	
SEARCH ID: 54	DIST/DIR: 0.18 SE	ELEVATION: 26	MAP ID: 43
DDRESS: 6963 W NASA	CE RECYCLING BLVD DURNE FL 32904	REV: 3/10/11 ID1: FLR0000' ID2: STATUS: VGN PHONE: VGN	76141
TE INFORMATION			
NIVERSE TYPE: EG - CONDITIONALLY EX ASTE	EMPT SMALL QUANTITY GENERATO	RS: GENERATES LESS THAN 100 KG/M0	ONTH OF HAZARDOUS
C INFORMATION:			
011 - DISCONTINUED, CHA	ANGED, OR UNKNOWN		
NFORCEMENT INFORM	ATION:		
OLATION INFORMATIO)N·		
IOLATION INFORMATIC	<u>)N:</u>		

Target Property:	I-95 @ ELLIS ROAD MELBOURNE FL 32904		JOB: R1001	2	
	1	RCRANLR			
SEARCH ID: 106	DIST/DIR: 0.18 SE	ELEVATION:	26	MAP ID:	43
NAME: SMART CHOICE R ADDRESS: 6963 W NASA BLW WEST MELBOURN BREVARD CONTACT: MICHAEL DOURT SOURCE: EPA	/D NE FL 32904	REV: ID1: ID2: STATUS: PHONE:	6/6/06 FLR000076141 NLR 3217331326		
<u>SITE INFORMATION</u> CONTACT INFORMATION:	MICHAEL DOURTN 862 ANGLE ST NE PALM BAY FL 32905				
PHONE:	3217331326				
UNIVERSE INFORMATION: NAIC INFORMATION					
ENFORCEMENT INFORMATI	<u>ON:</u>				
VIOLATION INFORMATION:					

	R	CRANLR			
SEARCH ID: 109	DIST/DIR: 0.18 NW	ELEVATION:	26	MAP ID:	44
NAME: TROPIC MACHINE ADDRESS: 7630 TROPIC DR MELBOURNE FL 3 BREVARD CONTACT: SOURCE: EPA		REV: ID1: ID2: STATUS: PHONE:	3/10/11 FLR000012161 NLR		
SITE INFORMATION					
UNIVERSE INFORMATION:					
NAIC INFORMATION					
811118 - OTHER AUTOMOTIVE I	MECHANICAL AND ELECTRICAL REP	AIR AND MAINTENAN	CE		
ENFORCEMENT INFORMATIC	<u>DN:</u>				
AGENCY: TYPE:	S - STATE DATE: 123 - DEP NON-COMPLIANC		1/16/1997		
IIFE:	125 - DEP NON-COMPLIANC	ELEIIEK			
AGENCY	S-STATE DATE:		12/4/1995		
	S - STATE DATE: 123 - DEP NON-COMPLIANC		12/4/1995		
TYPE: AGENCY:		E LETTER	12/4/1995 1/16/1997		
AGENCY: TYPE: AGENCY: TYPE: AGENCY: TYPE:	123 - DEP NON-COMPLIANC S - STATE DATE:	E LETTER E LETTER			
TYPE: AGENCY: TYPE: AGENCY:	 123 - DEP NON-COMPLIANC S - STATE DATE: 123 - DEP NON-COMPLIANC S - STATE DATE: 	E LETTER E LETTER	1/16/1997		
TYPE: AGENCY: TYPE: AGENCY: TYPE:	123 - DEP NON-COMPLIANCS - STATEDATE:123 - DEP NON-COMPLIANCS - STATEDATE:123 - DEP NON-COMPLIANC0001RESPO	E LETTER E LETTER E LETTER NSIBLE: MINED BY:	1/16/1997		
TYPE: AGENCY: TYPE: AGENCY: TYPE: <u>VIOLATION INFORMATION:</u> VIOLATION NUMBER: DETERMINED: CITATION: RESOLVED:	123 - DEP NON-COMPLIANCS - STATEDATE:123 - DEP NON-COMPLIANCS - STATEDATE:123 - DEP NON-COMPLIANC0001RESPO12/4/1995DETER40 CFR 262.112/3/1997GENERATOR-OTHER REQU0002RESPO	E LETTER E LETTER E LETTER NSIBLE: MINED BY: REMENTS NSIBLE: MINED BY:	1/16/1997 12/4/1995 S - STATE		

Target Property:	I-95 @ ELLIS ROAD MELBOURNE FL 32904		JOB: R10012	
		UST		
EARCH ID: 142	DIST/DIR: 0.19 NW	ELEVATION:	25 MAP ID:	45
AME: G and C REPAIR CE DDRESS: 7615 TROPIC RD MELBOURNE FL 3 BREVARD ONTACT: JOSEPH H GLOVEI OURCE:	2904	REV: ID1: ID2: STATUS: PHONE:	4/4/11 058840851 8840851.00 CLOSED KEN MARSHALL	
ITE INFORMATION				
OTAL NUMBER OF TANKS:	1			
ACILITY TYPE: EP CO:	C - FUEL USER/NON-RET N	TAIL		
ANK INFORMATION				
ANK ID: VI: NSTALLED:	1 TANK	STATUS: DEP CO: STAT DATE:	CLOSED N 31-MAR-1991	
K STAT: APACITY(GAL): ONTENT: LACE: YPE:	B - REMOVED 150 Z - OTHER NON REGULA ABOVEGROUND C - FUEL USER/NON-RET			

Target Property:	I-95 @ ELLIS ROAD MELBOURNE FL 32904		JOB: R1001	2	
		UST			
SEARCH ID: 146	DIST/DIR: 0.19 SE	ELEVATION:	26	MAP ID:	46
NAME: MILLER CONSTRU ADDRESS: 6959 W NASA BLV MELBOURNE FL 3 BREVARD CONTACT: ALLEN L. MILLER SOURCE: FL DEP	D 2904	REV: ID1: ID2: STATUS: PHONE:	4/4/11 058627784 8627784.00 CLOSED (305) 724-5557		
SITE INFORMATION					
TOTAL NUMBER OF TANKS:	2				
FACILITY TYPE: DEP CO:	C - FUEL USER/NON-RE' N	ΓAIL			
TANK INFORMATION					
TANK ID: TVI: INSTALLED:	1 TANK 01-APR-1976	STATUS: DEP CO: STAT DATE:	CLOSED N 30-SEP-1989		
TK STAT: CAPACITY(GAL): CONTENT: PLACE: TYPE:	B - REMOVED 10000 D - VEHICULAR DIESEL UNDERGROUND C - FUEL USER/NON-RE				
TANK ID: TVI: INSTALLED:	2 TANK 01-MAR-1980	STATUS: DEP CO: STAT DATE:	CLOSED N 30-SEP-1989		
TK STAT: CAPACITY(GAL): CONTENT: PLACE: TYPE:	B - REMOVED 4000 A - LEADED GAS UNDERGROUND C - FUEL USER/NON-RE ⁻	ΓAIL			

Target Property:	I-95 @ ELLIS ROAD MELBOURNE FL 32904		JOB: R100	012	
		UST			
SEARCH ID: 147	DIST/DIR: 0.19 SE	ELEVATION:	26	MAP ID:	46
NAME: MILLER CONSTRU ADDRESS: 6959 W NASA BLV MELBOURNE FL 3: BREVARD CONTACT: JOSEPH H GLOVEF SOURCE:	2904	REV: ID1: ID2: STATUS: PHONE:	4/4/11 058840298 8840298.00 CLOSED KEN MARSH	IALL	
<u>SITE INFORMATION</u>					
TOTAL NUMBER OF TANKS:	5				
FACILITY TYPE: DEP CO:	C - FUEL USER/NON-RE N	TAIL			
TANK INFORMATION					
TANK ID: TVI: INSTALLED:	1 TANK	STATUS: DEP CO: STAT DATE:	CLOSED N 01-FEB-199	3	
TK STAT: CAPACITY(GAL): CONTENT: PLACE: TYPE:	B - REMOVED 150 O - NEW/LUBE OIL ABOVEGROUND C - FUEL USER/NON-RE	TAIL			
TANK ID: TVI: INSTALLED:	2 TANK	STATUS: DEP CO: STAT DATE:	CLOSED N 01-FEB-199	3	
TK STAT: CAPACITY(GAL): CONTENT: PLACE: TYPE:	B - REMOVED 150 O - NEW/LUBE OIL ABOVEGROUND C - FUEL USER/NON-RE	TAIL			
TANK ID: TVI: INSTALLED:	3 TANK	STATUS: DEP CO: STAT DATE:	CLOSED N 01-FEB-199	3	
TK STAT: CAPACITY(GAL): CONTENT: PLACE: TYPE:	B - REMOVED 150 O - NEW/LUBE OIL ABOVEGROUND C - FUEL USER/NON-RE	TAIL			
TANK ID: TVI: INSTALLED:	4 TANK	STATUS: DEP CO: STAT DATE:	CLOSED N 01-FEB-199	3	
TK STAT: CAPACITY(GAL): CONTENT: PLACE: TYPE:	B - REMOVED 287 O - NEW/LUBE OIL ABOVEGROUND C - FUEL USER/NON-RE	TAIL			
TANK ID: TVI:	5 TANK	STATUS: DEP CO:	CLOSED N		
			Continued on n	next nage -	

Target Pro	operty:	I-95 @ ELLIS MELBOURNE			JOB:	R10012	
				UST			
SEARCH ID:	147	DIST/DIR:	0.19 SE	ELEVATION	: 26	MAP ID:	46
ADDRESS: 6959 W	NASA BLV DURNE FL 3 ARD	2904	R OIL CO	REV: ID1: ID2: STATU PHONI	4/4/11 058840 884029 S: CLOSH E: KEN M	98.00	
INSTALLED:				STAT DATE:	01-FI	EB-1993	
TK STAT: CAPACITY(GAL): CONTENT: PLACE: TYPE:		ABOVEG	LUBE OIL				

Target Property:	I-95 @ ELLIS MELBOURNE			JOB: R1	0012	
			RCRAGN			
SEARCH ID: 32	DIST/DIR:	0.20 SE	ELEVATION:	24	MAP ID:	47
NAME: LOCKHEED MAR ADDRESS: 7700 TECHNOLOO MELBOURNE FL BREVARD CONTACT: SOURCE: EPA	TIN SERVICES INV 3Y DR 32904		REV: ID1: ID2: STATUS PHONE:		2686	
SITE INFORMATION						
UNIVERSE TYPE: CEG - CONDITIONALLY EXEM	PT SMALL OUANT	ITY GENERATO	RS: GENERATES LESS TH	AN 100 KG/MO	NTH OF HAZARD	OUS
WASTE						
SIC INFORMATION: 0011 - DISCONTINUED, CHANC 0011 - DISCONTINUED, CHANC	ED, OR UNKNOWN ED, OR UNKNOWN	1				
ENFORCEMENT INFORMATI	<u>ON:</u>					
VIOLATION INFORMATION:						

Target Property:	I-95 @ ELLIS ROA MELBOURNE FL 32			JOB: R100	012	
		RC	RANLR			
SEARCH ID: 89	DIST/DIR: 0.20	SE	ELEVATION:	24	MAP ID:	47
NAME: LOCKHEED MART ADDRESS: 7700 TECHNOLOG MELBOURNE FL 3 BREVARD CONTACT: DAVID COLLINS SOURCE: EPA	Y DR		REV: ID1: ID2: STATUS: PHONE:	6/6/06 FLD98209268 NLR 6037496600	6	
<u>SITE INFORMATION</u> CONTACT INFORMATION:	DAVID COLLIN					
	7700 TECHNOL WEST MELBOU	OGY DR IRNE FL 3820 ()			
PHONE:	6037496600					
UNIVERSE INFORMATION:						
NAIC INFORMATION						
ENFORCEMENT INFORMATION:	<u>DN:</u>					

Target Property:	I-95 @ ELLIS ROAD MELBOURNE FL 32904	JOB	R 10012
	J	RCRAGN	
SEARCH ID: 53	DIST/DIR: 0.20 NW	ELEVATION: 24	MAP ID: 48
NAME: SILVER ENGINEE ADDRESS: 255 EAST DR MELBOURNE FL BREVARD CONTACT: SOURCE: EPA			0/11 D982156853 N
<u>SITE INFORMATION</u> CONTACT INFORMATION:	HALE CARLENE 255 E DR A MELBOURNE FL 329040		
PHONE:	3057298060		
UNIVERSE INFORMATION: NAIC INFORMATION			
ENFORCEMENT INFORMATI			

Target Property:	I-95 @ ELLIS ROAD MELBOURNE FL 32904	J	JOB: R100	12	
]	RCRAGN			
SEARCH ID: 55	DIST/DIR: 0.20 SE	ELEVATION:	24	MAP ID:	49
NAME: TARG IT TRONICS ADDRESS: 7100 TECHNOLOG' WEST MELBOURN BREVARD CONTACT: RICHARD SHEVEL SOURCE: EPA	Y DR E FL 32904	REV: ID1: ID2: STATUS: PHONE:	3/11/02 FLD984241877 SGN 4077256993		
<u>SITE INFORMATION</u>					
CONTACT INFORMATION:	RICHARD SHEVELOW SR ENG 7100 TECHNOLOGY DR WEST MELBOURNE FL 329	040			
PHONE:	4077256993				
UNIVERSE NAME:					
SGN: GENERATES 100 - 1000 KG	/MONTH OF HAZARDOUS WASTE				
ENFORCEMENT INFORMATIO	<u>DN:</u>				

Target Property:	I-95 @ ELLIS MELBOURNE			JOB	R1001	12	
			RCRANLR				
SEARCH ID: 107	DIST/DIR:	0.20 SE	ELEVAT	ION: 24		MAP ID:	49
NAME: TARG IT TRONICS ADDRESS: 7100 TECHNOLOG WEST MELBOURN BREVARD CONTACT: SOURCE: EPA	SY DR			D1: FI D2:	10/11 .D984241877 _R		
<u>SITE INFORMATION</u> CONTACT INFORMATION:	WEST ME	HNOLOGY DR ELBOURNE FL					
PHONE:	321725	6993					
<u>UNIVERSE INFORMATION:</u> <u>NAIC INFORMATION</u>							
ENFORCEMENT INFORMATIO	<u>ON:</u>						
VIOLATION INFORMATION:							

Target Property:	I-95 @ ELLIS MELBOURNE			JOB: R1001	12	
		RC	CRAGN			
SEARCH ID: 56	DIST/DIR:	0.21 NW	ELEVATION:	26	MAP ID:	50
NAME: TRANS PLUS ADDRESS: 265 S WICKHAM R WEST MELBOURN BREVARD CONTACT: TIMOTHY GODBE SOURCE: EPA	IE FL 32904		REV: ID1: ID2: STATUS: PHONE:	11/13/08 FLR000071886 SGN 3219563336		
SITE INFORMATION						
CONTACT INFORMATION:	265 S WI	Y GODBEY CKHAM RD 102 ELBOURNE FL 32904				
PHONE:	321956	3336				
UNIVERSE INFORMATION: NAIC INFORMATION						
ENFORCEMENT INFORMATIC	<u>DN:</u>					
VIOLATION INFORMATION:						

Target Property:	I-95 @ ELLIS ROAD MELBOURNE FL 32904			JOB: R1001	2	
		RCRANLR				
SEARCH ID: 108	DIST/DIR: 0.21 NW	ELEV.	ATION:	26	MAP ID:	50
NAME: TRANS PLUS ADDRESS: 265 S WICKHAM R WEST MELBOURN BREVARD			REV: ID1: ID2: STATUS:	3/10/11 FLR000071886 NLR		
CONTACT: SOURCE: EPA			PHONE:			
<u>SITE INFORMATION</u>						
CONTACT INFORMATION:	TIMOTHY GODBEY 265 S WICKHAM RD WEST MELBOURNE	STE 102				
PHONE:	3219563336					
UNIVERSE INFORMATION:						
SUBJECT TO CORRECTIVE ACT	TON (SUBJCA)	N. NO				
SUBJCA: SUBJCA TSD 3004:		N - NO N - NO				
SUBJCA NON TSD: SIGNIFICANT NON-COMPLIAN		N - NO N - NO				
BEGINNING OF THE YEAR SN PERMIT WORKLOAD:	С:					
CLOSURE WORKLOAD: POST CLOSURE WORKLOAD:						
PERMITTING /CLOSURE/POST CORRECTIVE ACTION WORK GENERATOR STATUS:	-CLOSURE PROGRESS:	N - NO N				
INSTITUTIONAL CONTROL: HUMAN EXPOSURE: GW CONTROLS:		Ν				
LAND TYPE:		Р				
NAIC INFORMATION						
ENFORCEMENT INFORMATIC	<u>DN:</u>					
VIOLATION INFORMATION:						

Target Property:	I-95 @ ELLIS MELBOURNE			JOB:	R10012	
]	RCRANLR			
SEARCH ID: 115	DIST/DIR:	0.22 SE	ELEVATION:	26	MAP ID:	51
NAME: WASTE MANAGE ADDRESS: 7382 TALONA DR WEST MELBOUR BREVARD CONTACT: SOURCE: EPA	EMENT OF MELBOU NE FL 32904	IRNE - HARRIS S	REV: ID1: ID2: STATUS: PHONE:	3/10/1 FLD06 NLR	l 7838060	
<u>SITE INFORMATION</u> CONTACT INFORMATION:	PETER J PO BOX (WEST MI		9040			
PHONE:	407723	34455				
UNIVERSE INFORMATION:						
NAIC INFORMATION						
ENFORCEMENT INFORMATI	<u>ON:</u>					
VIOLATION INFORMATION:						

Target Property:	I-95 @ ELLIS ROAD MELBOURNE FL 32904	JOB:	R10012
		RCRAGN	
SEARCH ID: 25	DIST/DIR: 0.22 SE	ELEVATION: 26	MAP ID: 51
NAME: HARRIS SANITAT ADDRESS: 7382 TALONA DR WEST MELBOURN BREVARD CONTACT: PETER JURGEL SOURCE: EPA		REV: 2/14/05 ID1: FLD067 ID2: STATUS: SGN PHONE: 4077234	7838060
SITE INFORMATION			
CONTACT INFORMATION:	PETER JURGEL PO BOX 020460 WEST MELBOURNE FL 32	9040	
PHONE:	4077234455		
UNIVERSE INFORMATION:			
SNC: BOYSNC: GPRA PERMIT: GPRA POSTCLOSURE: GPRA CA: GPRA CME: PERM PROG:	N - NO N - NO N - NO N - NO N - NO N - NO		
PREM WRKLD: CLOSURE WRKLD: P C WRKLD: SUBJCA: SUBJCA TSD 3004:	 N - NO N - NO		
SUBJCA NON TSD: CA WRKLD: GEN STATUS: WASTE	N - NO N - NO SQG - SMALL QUANTITY	GENERATOR: GENERATES 100 - 1000	KG/MONTH OF HAZARDOUS
NAIC INFORMATION			
ENFORCEMENT INFORMATIO	<u>ON:</u>		
VIOLATION INFORMATION:			

	LLIS ROAD RNE FL 32904		JOB: R100	012	
		SPILLS80			
SEARCH ID: 136 DIST/DI	R: 0.22 SE	ELEVATION:	26	MAP ID:	51
NAME: HARRIS SANITATION, INC. ADDRESS: 7382 TALONA DR MELBOURNE FL 32904 BREVARD CONTACT: SOURCE:		REV: ID1: ID2: STATUS: PHONE:	9/01/01 058518298 8518298 OPEN		
<u>SITE INFORMATION</u>					
<u>RELATED PARTY:</u>					
ID NUMBER: ROLE: BEGIN:	9518 ACCOUNT OWNER 5/20/94				
NAME:	HARRIS SANITATI PO BOX 120189	ON INC			
	WEST MELBOURN	E FL 32912 189			
PHONE:	4077234455				
BAD ADDR INDICATOR: FAC CONTAM ID: CLEAN UP STATUS: SCORE: RANK:	N 5748 ONGO 26 6102				
DISCHARGE INFORMATION					
DATE OF DISCHARGE: DATE OF INSPECTION: CLEANUP WORK STATUS: LEAD AGENCY: SUBSTANCE DISCHARGED: AMOUNT DISCHARGED: SCORE: SCORE: SCORE DATE: INFORMATION SOURCE: DNR STATUS: CLEANUP REQUIRED:	12/12/90 1/31/92 ACTIVE LP-LOCAL PROGR/ D-VEHICULAR DIE 26 1/6/98 I-PLIRP (INSURANG RA-REMEDIAL AC R-NEW CLEANUP F	SEL CE) TION CLEANUP ACTIVITY	IN PROGRESS		
SOIL AFFECTED: SURFACE WATER AFFECTED: NUM OF DRINKING WELLS AFFECTED: GROUNDWATER AFFECTED: MONITOR WELLS:					
DATE OF DISCHARGE: DATE OF INSPECTION: CLEANUP WORK STATUS: LEAD AGENCY: SUBSTANCE DISCHARGED: AMOUNT DISCHARGED: SCORE: SCORE: SCORE DATE: INFORMATION SOURCE: DNR STATUS: CLEANUP REQUIRED:	8/11/89 ACTIVE LP-LOCAL PROGRA Z-OTHER 26 1/6/98 D-DISCHARGE NOT RA-REMEDIAL ACT R-NEW CLEANUP H	TIFICATION TION CLEANUP ACTIVITY	IN PROGRESS		
SOIL AFFECTED: SURFACE WATER AFFECTED:	Y N				
		- (Continued on r	iext page -	

I di get I i opere, t	@ ELLIS ROAD BOURNE FL 32904	J()B: R100	12	
		SPILLS80			
SEARCH ID: 136 DIS	ST/DIR: 0.22 SE	ELEVATION: 20	6	MAP ID:	51
NAME: HARRIS SANITATION, IN ADDRESS: 7382 TALONA DR MELBOURNE FL 32904 BREVARD CONTACT: SOURCE:	С.	REV: ID1: ID2: STATUS: PHONE:	9/01/01 058518298 8518298 OPEN		
NUM OF DRINKING WELLS AFFECTI GROUNDWATER AFFECTED: MONITOR WELLS:	ED: 0 Y Y				
TASK INFORMATION					
RAP					
TASK ID NUMBER: ORDER COMPLETION: PAYMENT DATE:	16342 8/23/91	CLEANUP RESP: ACTUAL COMPLETION: ACTUAL COST:	RP 8/23/91		
RA					
TASK ID NUMBER: ACTUAL COST:	16343	CLEANUP RESP: YEARS TO COMP:	RP		
<u>SRC</u>					
ACTION TYPE: REVIEW DATE: COMMENT:		SUBMIT DATE: ISSUE DATE:			
RAP					
TASK ID NUMBER: ORDER COMPLETION: PAYMENT DATE:		CLEANUP RESP: ACTUAL COMPLETION: ACTUAL COST:			
<u>RA</u>					
TASK ID NUMBER: ACTUAL COST:		CLEANUP RESP: YEARS TO COMP:			
<u>SRC</u>					
ACTION TYPE: REVIEW DATE: COMMENT:		SUBMIT DATE: ISSUE DATE:			
<u>SA</u>					
ID NUMBER: COMPLETION DATE: ACTUAL COST:	16341	CLEANUP RESP: PAYMENT DATE:	RP		
SR					
ID NUMBER: ORAL DATE:	16340	CLEANUP RESP: WRITTEN DATE:	RP		
FREE PROD REMOVAL: TONNAGE REMOVED: OTHER TREATMENT:		SOIL REMOVAL: TREATMENT:			
COMPLETION DATE: COST:		PAYMENT DATE:			
SR ALTERNATE PROCEDURE RECEI	VED DATE:				
		- Coi	ntinued on no	ext page -	

Target Property:	I-95 @ ELLIS ROAD MELBOURNE FL 32904	JOB: R10012				
		SPILLS80				
SEARCH ID: 136	DIST/DIR: 0.22 SE	ELEVATION:	26	MAP ID:	51	
NAME: HARRIS SANITAT ADDRESS: 7382 TALONA DR MELBOURNE FL BREVARD CONTACT: SOURCE:		REV: ID1: ID2: STATUS: PHONE:	9/01/01 058518298 8518298 OPEN			
SR ALTERNATE PROCEDURE SR COMPLETION STATUS: SR ALTERNATE PROCEDURE						
<u>5A</u>						
D NUMBER: COMPLETION DATE: ACTUAL COST:		CLEANUP RESP: PAYMENT DATE:				
<u>BR</u> D NUMBER:	16339	CLEANUP RESP:	RP			
DRAL DATE: TREE PROD REMOVAL:		WRITTEN DATE: SOIL REMOVAL:	1/10/91 Y			
CONNAGE REMOVED: DTHER TREATMENT: COMPLETION DATE:		TREATMENT: PAYMENT DATE:	Y			
COST: SR ALTERNATE PROCEDURE SR ALTERNATE PROCEDURE SR COMPLETION STATUS: SR ALTERNATE PROCEDURE	E STATUS DATE:					
SK ALTEKNATE I KOCEDUKE						

	5 @ ELLIS LBOURNE				JOB:	R10012	
			LUST				
SEARCH ID: 154 DI	ST/DIR:	0.22 SE	ELEVA	TION:	26	MAP ID:	51
NAME: HARRIS SANITATION ADDRESS: 7382 TALONA DR MELBOURNE FL 32904 BREVARD CONTACT:				REV: ID1: ID2: STATUS: PHONE:			
SOURCE: FL DEP							
DISCHARGE INFORMATION							
DISCHARGE DATE: COMBINED: SCORE: SCORE DATE: CLEANUP REQUIRED: WORK STATUS: DISCHARGE CLEANUP STATUS: INFO SOURCE: OTHER SOURCE: SITE MANAGER: MANAGER END DATE:	COMPLET NFA - NFA	S NUP REQUIRE FED A COMPLETE IARGE NOTIFI					
TANK OFFICE:			ICE OF NATURAL	RESOURCE	ES		
DISCHARGE DATE: COMBINED: SCORE: SCORE DATE: CLEANUP REQUIRED: WORK STATUS: DISCHARGE CLEANUP STATUS: INFO SOURCE: OTHER SOURCE: SITE MANAGER: MANAGER END DATE: TANK OFFICE:	COMPLET NFA - NFA D - DISCH DIVERS_I 01/10/1998	S NUP REQUIRE FED A COMPLETE IARGE NOTIFI		RESOURCE	∃S		
DISCHARGE DATE: COMBINED: SCORE: SCORE DATE: CLEANUP REQUIRED:	12/12/1990 5 01/18/2005 R - CLEAL		D				
WORK STATUS: DISCHARGE CLEANUP STATUS: INFO SOURCE: OTHER SOURCE:	COMPLET NFA - NFA I - PLIRP (TED A COMPLETE INSURANCE)					
SITE MANAGER: MANAGER END DATE: TANK OFFICE:	DIVERS_I 01/10/1998 PCLP5 - B	3	ICE OF NATURAL	RESOURCE	ES		
POLLUTANT: GALLONS DISCHARGED:	L - WAST	E OIL					
DRINK WELLS AFFECTED: MONITORING WELLS: SOIL AFFECTED: S WATER AFFECTED: G WATER AFFECTED: OTHER DESCRIPTION:	0 NO YES NO NO						
POLLUTANT: GALLONS DISCHARGED: DRINK WELLS AFFECTED: MONITORING WELLS:	Z - OTHEI 0 YES	R NON REGUL	ATED				
SOIL AFFECTED: S WATER AFFECTED: G WATER AFFECTED:	YES NO YES						
				- (Continue	l on next page -	

Target Property:	I-95 @ ELLIS MELBOURNE				JOB: R100	12	
			LUST				
SEARCH ID: 154	DIST/DIR:	0.22 SE	ELEVA	FION:	26	MAP ID:	51
NAME: HARRIS SANITAT ADDRESS: 7382 TALONA DR MELBOURNE FL 3 BREVARD CONTACT: SOURCE: FL DEP				REV: ID1: ID2: STATUS: PHONE:	4/4/11 058518298 8518298.00 FACILITY OP (321) 403-2947		
OTHER DESCRIPTION:	MOTOR (DIL					
POLLUTANT: GALLONS DISCHARGED: DRINK WELLS AFFECTED: MONITORING WELLS: SOIL AFFECTED: S WATER AFFECTED: G WATER AFFECTED: OTHER DESCRIPTION:	D - VEHIO	CULAR DIESEL					
UST INFORMATION							
TOTAL NUMBER OF TANKS:	17						
FACILITY TYPE: DEP CO:	C - FUEL N	USER/NON-RET	ΓAIL				
TANK INFORMATION							
TANK ID: TVI: INSTALLED:	1 TANK 01-MAY-1	973	STATUS: DEP CO: STAT DATE:		OPEN N 30-NOV-199	0	
TK STAT: CAPACITY(GAL): CONTENT: PLACE: TYPE:	UNDERG	ADED GAS	ſAIL				
TANK ID: TVI: INSTALLED:	11 TANK 01-NOV-1	990	STATUS: DEP CO: STAT DATE:		OPEN N		
TK STAT: CAPACITY(GAL): CONTENT: PLACE: TYPE:	ABOVEG	ADED GAS	ſAIL				
TANK ID: TVI: INSTALLED:	12 TANK 01-NOV-1	990	STATUS: DEP CO: STAT DATE:		OPEN N		
TK STAT: CAPACITY(GAL): CONTENT: PLACE: TYPE:	ABOVEG	OIL - ONSITE H					
TANK ID: TVI: INSTALLED:	13 TANK 01-NOV-1	990	STATUS: DEP CO: STAT DATE:		OPEN N		
				- (Continued on n	ext page -	

Target Property:	I-95 @ ELLIS ROAD MELBOURNE FL 32904		JOB: R10012	
		LUST		
SEARCH ID: 154	DIST/DIR: 0.22 SE	ELEVATION:	26 MAP ID	: 51
NAME: HARRIS SANITAT ADDRESS: 7382 TALONA DR MELBOURNE FL BREVARD CONTACT: SOURCE: FL DEP	R	REV: ID1: ID2: STATUS: PHONE:	4/4/11 058518298 8518298.00 FACILITY OPEN (321) 403-2947	
TK STAT: CAPACITY(GAL): CONTENT: PLACE: TYPE:	B - REMOVED 10000 M - FUEL OIL - ONSITE ABOVEGROUND C - FUEL USER/NON-RE			
TANK ID: TVI: INSTALLED:	14 TANK 01-NOV-1990	STATUS: DEP CO: STAT DATE:	OPEN N	
TK STAT: CAPACITY(GAL): CONTENT: PLACE: TYPE:	B - REMOVED 10000 M - FUEL OIL - ONSITE ABOVEGROUND C - FUEL USER/NON-RE			
TANK ID: TVI: INSTALLED:	16 TANK 01-MAR-1991	STATUS: DEP CO: STAT DATE:	OPEN N	
TK STAT: CAPACITY(GAL): CONTENT: PLACE: TYPE:	U - IN SERVICE 8000 D - VEHICULAR DIESEI UNDERGROUND C - FUEL USER/NON-RE			
TANK ID: TVI: INSTALLED:	17 TANK 01-MAR-1991	STATUS: DEP CO: STAT DATE:	OPEN N	
TK STAT: CAPACITY(GAL): CONTENT: PLACE: TYPE:	U - IN SERVICE 10000 D - VEHICULAR DIESEI UNDERGROUND C - FUEL USER/NON-RE			
TANK ID: TVI: INSTALLED:	18 TANK 01-MAR-1991	STATUS: DEP CO: STAT DATE:	OPEN N	
TK STAT: CAPACITY(GAL): CONTENT: PLACE: TYPE:	U - IN SERVICE 10000 D - VEHICULAR DIESEI UNDERGROUND C - FUEL USER/NON-RE			
TANK ID: TVI: INSTALLED:	19 TANK 01-MAR-1991	STATUS: DEP CO: STAT DATE:	OPEN N	
TK STAT: CAPACITY(GAL):	U - IN SERVICE 10000			
		- (Continued on next page -	

Target Property:	I-95 @ ELLIS ROAD MELBOURNE FL 32904		JOB: R10012	
		LUST		
SEARCH ID: 154	DIST/DIR: 0.22 SE	ELEVATION:	26 MAP ID :	51
NAME: HARRIS SANITAT ADDRESS: 7382 TALONA DR MELBOURNE FL 3 BREVARD CONTACT: SOURCE: FL DEP		REV: ID1: ID2: STATUS: PHONE:	4/4/11 058518298 8518298.00 FACILITY OPEN (321) 403-2947	
CONTENT: PLACE: TYPE:	D - VEHICULAR DIESEI UNDERGROUND C - FUEL USER/NON-RE			
TANK ID: TVI: INSTALLED:	2 TANK 01-MAY-1973	STATUS: DEP CO: STAT DATE:	OPEN N 28-FEB-1991	
TK STAT: CAPACITY(GAL): CONTENT: PLACE: TYPE:	B - REMOVED 10000 B - UNLEADED GAS UNDERGROUND C - FUEL USER/NON-RE	TAIL		
TANK ID: TVI: INSTALLED:	3 TANK 01-MAY-1974	STATUS: DEP CO: STAT DATE:	OPEN N 28-FEB-1991	
TK STAT: CAPACITY(GAL): CONTENT: PLACE: TYPE:	B - REMOVED 10000 D - VEHICULAR DIESEI UNDERGROUND C - FUEL USER/NON-RE			
TANK ID: TVI: INSTALLED:	4 TANK 01-OCT-1979	STATUS: DEP CO: STAT DATE:	OPEN N 28-FEB-1991	
TK STAT: CAPACITY(GAL): CONTENT: PLACE: TYPE:	B - REMOVED 10000 D - VEHICULAR DIESEI UNDERGROUND C - FUEL USER/NON-RE			
TANK ID: TVI: INSTALLED:	5 TANK 01-DEC-1987	STATUS: DEP CO: STAT DATE:	OPEN N 01-JUN-2004	
TK STAT: CAPACITY(GAL): CONTENT: PLACE: TYPE:	B - REMOVED 2500 L - WASTE OIL UNDERGROUND C - FUEL USER/NON-RE	TAIL		
TANK ID: TVI: INSTALLED:	6 TANK 01-DEC-1987	STATUS: DEP CO: STAT DATE:	OPEN N 01-JUN-2004	
TK STAT: CAPACITY(GAL): CONTENT: PLACE: TYPE:	B - REMOVED 1000 O - NEW/LUBE OIL UNDERGROUND C - FUEL USER/NON-RE	TAIL		
		- (Continued on next page -	

Target Property:	I-95 @ ELLIS ROAD MELBOURNE FL 32904		JOB: R10012	
		LUST		
SEARCH ID: 154	DIST/DIR: 0.22 SE	ELEVATION:	26	MAP ID: 51
NAME: HARRIS SANITATI ADDRESS: 7382 TALONA DR MELBOURNE FL 3 BREVARD CONTACT: SOURCE: FL DEP		REV: ID1: ID2: STATUS: PHONE:	4/4/11 058518298 8518298.00 FACILITY OPEN (321) 403-2947	
TANK ID: TVI: INSTALLED:	7 TANK 01-DEC-1987	STATUS: DEP CO: STAT DATE:	OPEN N 01-JUN-2004	
TK STAT: CAPACITY(GAL): CONTENT: PLACE: TYPE:	B - REMOVED 1000 O - NEW/LUBE OIL UNDERGROUND C - FUEL USER/NON	RETAIL		
TANK ID: TVI: INSTALLED:	8 TANK 01-DEC-1987	STATUS: DEP CO: STAT DATE:	OPEN N 01-JUN-2004	
TK STAT: CAPACITY(GAL): CONTENT: PLACE: TYPE:	B - REMOVED 550 O - NEW/LUBE OIL UNDERGROUND C - FUEL USER/NON	-RETAIL		
TANK ID: TVI: INSTALLED:	9 TANK	STATUS: DEP CO: STAT DATE:	OPEN N	
TK STAT: CAPACITY(GAL): CONTENT: PLACE: TYPE:	B - REMOVED 550 Y - UNKNOWN/NOT UNDERGROUND C - FUEL USER/NON			
16 16 16 17 17 17 18 18 18 18 18 18 19 19 19 19	A - BALL CHECK VA E - FIBERGLASS I - DOUBLE WALL O - TIGHT FILL A - BALL CHECK VA E - FIBERGLASS I - DOUBLE WALL O - TIGHT FILL A - BALL CHECK VA E - FIBERGLASS I - DOUBLE WALL O - TIGHT FILL A - BALL CHECK VA E - FIBERGLASS I - DOUBLE WALL O - TIGHT FILL	ALVE ALVE		
PIPING INFORMATION				
<u>TANK ID:</u> 16 16	<u>DESCRIPTION:</u> C - FIBERGLASS F - DOUBLE WALL			
		-	Continued on next	t page -

0	Property:	MELBOURNE	FL 32904		JOB: H	
				LUST		
SEARCH II): 154	DIST/DIR:	0.22 SE	ELEVATION:	26	MAP ID: 51
ADDRESS: 7 N E CONTACT:	IARRIS SANITAT 382 TALONA DR IELBOURNE FL REVARD L DEP			REV: ID1: ID2: STATUS: PHONE:	4/4/11 05851829 8518298. FACILIT (321) 403	00 Y OPEN
16 16 17 17 17 17 18 18 18 18 18 18 19 19		K - DISPF C - FIBEF F - DOUE J - PRESS K - DISPF C - FIBEF F - DOUE J - PRESS K - DISPF C - FIBEF F - DOUE	LE WALL URIZED PIPINC ENSER LINERS EGLASS LE WALL URIZED PIPINC ENSER LINERS	SYSTEM SYSTEM		
MONITORING	INFORMATIO	N				
TANK ID: 16 16 16 16 16 17 17 17 17 17 17 17 18 18 18 18 18 18 18 19 19 19 19 19 19 19	L - AUTOMATIO	4 - VISUA F - MONI H - MECH K - MONI L - AUTC 2 - VISUA 4 - VISUA F - MONI H - MECH K - MONI L - AUTC 2 - VISUA 4 - VISUA F - MONI H - MECH K - MONI L - AUTC 2 - VISUA F - MONI H - MECH F - MONI H - MECH F - MONI H - MECH	L INSPECT PIP L INSPECT DIS TOR DBL WALI IANICAL LINE TOR DBL WALL MATIC TANK (L INSPECT PIP L INSPECT DIS TOR DBL WALI IANICAL LINE TOR DBL WALI IANICAL LINE TOR DBL WALI IANICAL LINE TOR DBL WALI MATIC TANK (L INSPECT PIP L INSPECT PIP L INSPECT PIP L INSPECT DIS TOR DBL WALI IANICAL LINE TOR DBL WALI IANICAL LINE TOR DBL WALI IANICAL LINE	SPENSER LINERS _ TANK SPACE LEAK DETECTOR L PIPE SPACE GAUGING - USTS E SUMPS SPENSER LINERS _ TANK SPACE LEAK DETECTOR L PIPE SPACE GAUGING - USTS E SUMPS SPENSER LINERS _ TANK SPACE LEAK DETECTOR L PIPE SPACE GAUGING - USTS E SUMPS SPENSER LINERS _ TANK SPACE LEAK SPACE LEAK DETECTOR _ TANK SPACE LEAK SPACE _ TANK SPACE LEAK DETECTOR		

Target Property:	I-95 @ ELLIS ROAD MELBOURNE FL 32904		JOB: R1001	2	
		UST			
SEARCH ID: 143	DIST/DIR: 0.22 SE	ELEVATION:	26	MAP ID:	51
NAME: HARRIS SANITA ADDRESS: 7382 TALONA D MELBOURNE FL BREVARD CONTACT: TIM MCCLOSKE SOURCE: FL DEP	R	REV: ID1: ID2: STATUS: 6-6807 PHONE:	4/4/11 058518298 8518298.00 OPEN (321) 723-4455		
<u>SITE INFORMATION</u>					
TOTAL NUMBER OF TANKS	: 17				
FACILITY TYPE: DEP CO:	C - FUEL USER/NON-RE N	TAIL			
TANK INFORMATION					
TANK ID: TVI: INSTALLED:	1 TANK 01-MAY-1973	STATUS: DEP CO: STAT DATE:	OPEN N 30-NOV-1990		
TK STAT: CAPACITY(GAL): CONTENT: PLACE: TYPE:	B - REMOVED 6000 B - UNLEADED GAS UNDERGROUND C - FUEL USER/NON-RE	TAIL			
TANK ID: TVI: INSTALLED:	11 TANK 01-NOV-1990	STATUS: DEP CO: STAT DATE:	OPEN N		
TK STAT: CAPACITY(GAL): CONTENT: PLACE: TYPE:	B - REMOVED 8000 B - UNLEADED GAS ABOVEGROUND C - FUEL USER/NON-RE	TAIL			
TANK ID: TVI: INSTALLED:	12 TANK 01-NOV-1990	STATUS: DEP CO: STAT DATE:	OPEN N		
TK STAT: CAPACITY(GAL): CONTENT: PLACE: TYPE:	B - REMOVED 10000 M - FUEL OIL - ONSITE ABOVEGROUND C - FUEL USER/NON-RE				
TANK ID: TVI: INSTALLED:	13 TANK 01-NOV-1990	STATUS: DEP CO: STAT DATE:	OPEN N		
TK STAT: CAPACITY(GAL): CONTENT: PLACE: TYPE:	B - REMOVED 10000 M - FUEL OIL - ONSITE ABOVEGROUND C - FUEL USER/NON-RE				
TANK ID: TVI:	14 TANK	STATUS: DEP CO:	OPEN N		
			Continued on ne	xt page -	

Target	Property:	I-95 @ ELLIS MELBOURNE				JOB: R1001	2	
				UST				
SEARCH ID	: 143	DIST/DIR:	0.22 SE	ELEVA	TION:	26	MAP ID:	51
ADDRESS: 73 M BI CONTACT: TI	ARRIS SANITAT 82 TALONA DR ELBOURNE FL 3 REVARD M MCCLOSKEY DEP		RSCH (813) 78]] {	REV: D1: D2: STATUS: PHONE:	4/4/11 058518298 8518298.00 OPEN (321) 723-4455		
INSTALLED:		01-NOV-1	990	STAT DATE:				
TK STAT: CAPACITY(GA CONTENT: PLACE: TYPE:	L):	ABOVEG	OIL - ONSITE					
TANK ID: TVI: INSTALLED:		16 TANK 01-MAR-1	991	STATUS: DEP CO: STAT DATE:		OPEN N		
TK STAT: CAPACITY(GA CONTENT: PLACE: TYPE:	L):	UNDERG	CULAR DIESE					
TANK ID: TVI: INSTALLED:		17 TANK 01-MAR-1	991	STATUS: DEP CO: STAT DATE:		OPEN N		
TK STAT: CAPACITY(GA CONTENT: PLACE: TYPE:	L):	UNDERG	CULAR DIESE					
TANK ID: TVI: INSTALLED:		18 TANK 01-MAR-1	991	STATUS: DEP CO: STAT DATE:		OPEN N		
TK STAT: CAPACITY(GA CONTENT: PLACE: TYPE:	L):	UNDERG	CULAR DIESE					
TANK ID: TVI: INSTALLED:		19 TANK 01-MAR-1	991	STATUS: DEP CO: STAT DATE:		OPEN N		
TK STAT: CAPACITY(GA CONTENT: PLACE: TYPE:	L):	UNDERG	CULAR DIESE					
TANK ID: TVI: INSTALLED:		2 TANK 01-MAY-1	973	STATUS: DEP CO: STAT DATE:		OPEN N 28-FEB-1991		
TK STAT:		B - REMC	VED					
					- (Continued on ne	xt page -	

Target Property:	I-95 @ ELLIS ROAD MELBOURNE FL 32904		JOB: R10012	
		UST		
SEARCH ID: 143	DIST/DIR: 0.22 SE	ELEVATION:	26 MAP ID :	51
NAME: HARRIS SANITAT ADDRESS: 7382 TALONA DR MELBOURNE FL 3 BREVARD CONTACT: TIM MCCLOSKEY SOURCE: FL DEP		REV: ID1: ID2: STATUS: 6-6807 PHONE:	4/4/11 058518298 8518298.00 OPEN (321) 723-4455	
CAPACITY(GAL): CONTENT: PLACE: TYPE:	10000 B - UNLEADED GAS UNDERGROUND C - FUEL USER/NON-RE	TAIL		
TANK ID: TVI: INSTALLED:	3 TANK 01-MAY-1974	STATUS: DEP CO: STAT DATE:	OPEN N 28-FEB-1991	
TK STAT: CAPACITY(GAL): CONTENT: PLACE: TYPE:	B - REMOVED 10000 D - VEHICULAR DIESEI UNDERGROUND C - FUEL USER/NON-RE			
TANK ID: TVI: INSTALLED:	4 TANK 01-OCT-1979	STATUS: DEP CO: STAT DATE:	OPEN N 28-FEB-1991	
TK STAT: CAPACITY(GAL): CONTENT: PLACE: TYPE:	B - REMOVED 10000 D - VEHICULAR DIESEL UNDERGROUND C - FUEL USER/NON-RE			
TANK ID: TVI: INSTALLED:	5 TANK 01-DEC-1987	STATUS: DEP CO: STAT DATE:	OPEN N 01-JUN-2004	
TK STAT: CAPACITY(GAL): CONTENT: PLACE: TYPE:	B - REMOVED 2500 L - WASTE OIL UNDERGROUND C - FUEL USER/NON-RE	TAIL		
TANK ID: TVI: INSTALLED:	6 TANK 01-DEC-1987	STATUS: DEP CO: STAT DATE:	OPEN N 01-JUN-2004	
TK STAT: CAPACITY(GAL): CONTENT: PLACE: TYPE:	B - REMOVED 1000 O - NEW/LUBE OIL UNDERGROUND C - FUEL USER/NON-RE	TAIL		
TANK ID: TVI: INSTALLED:	7 TANK 01-DEC-1987	STATUS: DEP CO: STAT DATE:	OPEN N 01-JUN-2004	
TK STAT: CAPACITY(GAL): CONTENT: PLACE:	B - REMOVED 1000 O - NEW/LUBE OIL UNDERGROUND			
		-	Continued on next page -	

	95 @ ELLIS ROAD ELBOURNE FL 32904		JOB: R10012	
		UST		
SEARCH ID: 143 I	DIST/DIR: 0.22 SE	ELEVATION:	26 MAP ID:	51
NAME: HARRIS SANITATION ADDRESS: 7382 TALONA DR MELBOURNE FL 32904 BREVARD CONTACT: TIM MCCLOSKEY OR M SOURCE: FL DEP	MICHELLE LERSCH (813) 786-	REV: ID1: ID2: STATUS: 6807 PHONE:	4/4/11 058518298 8518298.00 OPEN (321) 723-4455	
TYPE:	C - FUEL USER/NON-RET	AIL		
TANK ID: TVI: INSTALLED: TK STAT:	8 TANK 01-DEC-1987 B - REMOVED	STATUS: DEP CO: STAT DATE:	OPEN N 01-JUN-2004	
CAPACITY(GAL): CONTENT: PLACE: TYPE:	50 0 - NEW/LUBE OIL UNDERGROUND C - FUEL USER/NON-RET	AIL		
TANK ID: TVI: INSTALLED:	9 TANK	STATUS: DEP CO: STAT DATE:	OPEN N	
TK STAT: CAPACITY(GAL): CONTENT: PLACE: TYPE:	B - REMOVED 550 Y - UNKNOWN/NOT REP(UNDERGROUND C - FUEL USER/NON-RET			
16 16 16 17 17 17 17 18 18 18 18 18 19 19 19 19 19 19	A - BALL CHECK VALVE E - FIBERGLASS I - DOUBLE WALL O - TIGHT FILL A - BALL CHECK VALVE E - FIBERGLASS I - DOUBLE WALL O - TIGHT FILL A - BALL CHECK VALVE E - FIBERGLASS I - DOUBLE WALL O - TIGHT FILL A - BALL CHECK VALVE E - FIBERGLASS I - DOUBLE WALL O - TIGHT FILL			
PIPING INFORMATION				
TANK ID: 16 16 16 16 17 17 17 17 17 18 18 18 18	DESCRIPTION: C - FIBERGLASS F - DOUBLE WALL J - PRESSURIZED PIPING K - DISPENSER LINERS C - FIBERGLASS F - DOUBLE WALL J - PRESSURIZED PIPING K - DISPENSER LINERS C - FIBERGLASS F - DOUBLE WALL J - PRESSURIZED PIPING K - DISPENSER LINERS	SYSTEM		
		- (Continued on next page -	

Targ	et Pro	operty:	I-95 @ ELLIS MELBOURNE				JOB: R100	12	
					UST				
SEARCH	ID:	143	DIST/DIR:	0.22 SE	ELEVA	TION:	26	MAP ID:	51
NAME: ADDRESS: CONTACT: SOURCE:	7382 TA MELBO BREVA	CCLOSKEY		RSCH (813) 786	1] {	REV: D1: D2: STATUS: PHONE:	4/4/11 058518298 8518298.00 OPEN (321) 723-4455		
19 19 19				GLASS LE WALL URIZED PIPING	SYSTEM				
MONITORI	NG INFO	ORMATION	ſ						
TANK ID: 16 16 16 16 16 17 17 17 17 17 17 18 18 18 18 18 18 19 19 19 19 19 19 19 19 19	L-A	UTOMATIC	4 - VISUA F - MONI H - MECH K - MONI L - AUTO 2 - VISUA 4 - VISUA F - MONI H - MECH K - MONI L - AUTO 2 - VISUA 4 - VISUA F - MONI H - MECH K - MONI L - AUTO 2 - VISUA F - MONI H - MECH K - MONI H - MECH H - MECH H - MECH	L INSPECT PIPI L INSPECT DIS FOR DBL WALL IANICAL LINE I TOR DBL WALL MATIC TANK C L INSPECT PIPI L INSPECT DIS FOR DBL WALL MATIC TANK C L INSPECT DIS FOR DBL WALL IANICAL LINE I TOR DBL WALL MATIC TANK C L INSPECT DIS FOR DBL WALL MATIC TANK C L INSPECT PIPI L INSPECT PIPI L INSPECT DIS FOR DBL WALL IANICAL LINE I FOR DBL WALL IANICAL LINE I	SPENSER LINERS L TANK SPACE LEAK DETECTOR L PIPE SPACE GAUGING - USTS E SUMPS SPENSER LINERS L TANK SPACE LEAK DETECTOR L PIPE SPACE GAUGING - USTS E SUMPS SPENSER LINERS L TANK SPACE LEAK DETECTOR L PIPE SPACE GAUGING - USTS E SUMPS SPENSER LINERS L TANK SPACE LEAK DETECTOR				

Target Property:	I-95 @ ELLIS MELBOURNE			JOB: R100	12	
			RCRAGN			
SEARCH ID: 41	DIST/DIR:	0.22 NW	ELEVATION:	20	MAP ID:	52
NAME: NIDA CORP ADDRESS: 300 S JOHN RODE MELBOURNE FL 3 BREVARD CONTACT: SOURCE: EPA			REV: ID1: ID2: STATUS: PHONE:	3/10/11 FLD981466683 SGN		
<u>SITE INFORMATION</u> CONTACT INFORMATION:	300 S JOI	.KENBURGH PA IN RODES BLVD JRNE FL 329040				
PHONE:	305727	72265				
UNIVERSE INFORMATION: NAIC INFORMATION						
MAILINFORMATION						
ENFORCEMENT INFORMATION	<u>ON:</u>					
VIOLATION INFORMATION:						

Target Property:	I-95 @ ELLIS ROAD MELBOURNE FL 32904		JOB: R1001	2	
		UST			
SEARCH ID: 140	DIST/DIR: 0.24 SE	ELEVATION:	25	MAP ID:	53
AME: ENVIRONMENTAL ADDRESS: 7705 PROGRESS CI MELBOURNE FL 32 BREVARD CONTACT: JOHN MACDONAL SOURCE: FL DEP	2904	REV: ID1: ID2: STATUS: PHONE:	4/4/11 059810603 9810603.00 OPEN (321) 837-0050		
ITE INFORMATION					
OTAL NUMBER OF TANKS:	1				
FACILITY TYPE: DEP CO:	Z - OTHER REGULATED N	FACILITY			
ANK INFORMATION					
TANK ID: TVI: NSTALLED:	1 TANK 01-JUN-2008	STATUS: DEP CO: STAT DATE:	OPEN N 01-JUN-2008		
TK STAT: CAPACITY(GAL): CONTENT: PLACE: TYPE:	U - IN SERVICE 5000 T - HAZARDOUS SUBST ABOVEGROUND Z - OTHER REGULATED				

Target Property:I-95 @ ELLIS ROAMELBOURNE FL 3	
	RCRAGN
SEARCH ID: 16 DIST/DIR: 0.24	4 SE ELEVATION: 25 MAP ID: 53
NAME: ENVIRONMENTAL MANUFACTURING SOI ADDRESS: 7705 PROGRESS CIR MELBOURNE FL 32904 BREVARD CONTACT: SOURCE: EPA	LUTIONS LL REV: 3/10/11 ID1: FLR000147983 ID2: STATUS: VGN PHONE:
SITE INFORMATION	
CONTACT INFORMATION: JOHN MACDO 7705 PROGRES. MELBOURNE F	S CIRCLE
PHONE: 3218370050	12
UNIVERSE INFORMATION:	
SUBJECT TO CORRECTIVE ACTION (SUBJCA)	
SUBJCA: SUBJCA TSD 3004: SUBJCA NON TSD: SIGNIFICANT NON-COMPLIANCE(SNC): BEGINNING OF THE YEAR SNC: PERMIT WORKLOAD: CLOSURE WORKLOAD: POST CLOSURE WORKLOAD: PERMITTING /CLOSURE/POST-CLOSURE PROGRESS CORRECTIVE ACTION WORKLOAD: GENERATOR STATUS: GENERATES LESS THAN 100 KG/MONTH OF HAZARDC	N - NO CEG - CONDITIONALLY EXEMPT SMALL QUANTITY GENERATORS:
SUBJECT TO CORRECTIVE ACTION (SUBJCA)	
SUBJCA: SUBJCA TSD 3004: SUBJCA NON TSD: SIGNIFICANT NON-COMPLIANCE(SNC): BEGINNING OF THE YEAR SNC: PERMIT WORKLOAD: CLOSURE WORKLOAD: POST CLOSURE WORKLOAD: PERMITTING /CLOSURE/POST-CLOSURE PROGRESS CORRECTIVE ACTION WORKLOAD: GENERATOR STATUS: GENERATES LESS THAN 100 KG/MONTH OF HAZARDO	N - NO CEG - CONDITIONALLY EXEMPT SMALL QUANTITY GENERATORS:
INSTITUTIONAL CONTROL: HUMAN EXPOSURE: GW CONTROLS: LAND TYPE:	N N P
NAIC INFORMATION	
42469 - OTHER CHEMICAL AND ALLIED PRODUCTS ME	RCHANT WHOLESALERS
VIOLATION INFORMATION:	

Target Property:	I-95 @ ELLIS F MELBOURNE F			JOB:	R10012	
			RCRAGN			
SEARCH ID: 27	DIST/DIR: (0.24 SE	ELEVATION:	26	MAP ID:	54
NAME: HIBISCUS SUBST. ADDRESS: 635 S WICKHAM H WEST MELBOURI BREVARD CONTACT: SOURCE: EPA	RD		REV: ID1: ID2: STATUS: PHONE:	3/10/1 FLR00 VGN	1 00082586	
SITE INFORMATION						
UNIVERSE TYPE:						
SQG - SMALL QUANTITY GENI	ERATOR: GENERATE	S 100 - 1000 KG/	MONTH OF HAZARDOUS	WASTE		
SIC INFORMATION:						
0011 - DISCONTINUED, CHANG	ED, OR UNKNOWN					
ENFORCEMENT INFORMATIO	<u>ON:</u>					
VIOLATION INFORMATION:						

Target Property:	I-95 @ ELLIS MELBOURNE			J(DB: R1001	2	
			RCRANLR				
SEARCH ID: 86	DIST/DIR:	0.24 SE	ELEVATI	ON: 2	6	MAP ID:	54
NAME: HIBISCUS SUBST. ADDRESS: 635 S WICKHAM I WEST MELBOURI BREVARD CONTACT: WILLIAM RUECK SOURCE: EPA	RD NE FL 32904		ID ID ST		6/6/06 FLR000082586 NLR 5613093101		
<u>SITE INFORMATION</u> CONTACT INFORMATION:	4215 UP 1	1 RUECKERT THE GROVE L LM BEACH F	LA ENV/WP8				
PHONE:	561309	93101					
UNIVERSE INFORMATION: NAIC INFORMATION ENFORCEMENT INFORMATIO	ON:						
VIOLATION INFORMATION:							

		UST			
EARCH ID: 144	DIST/DIR: 0.24 SE	ELEVATION:	26	MAP ID:	54
AME: LIVECO CORP-G DDRESS: 635 S WICKHAM MELBOURNE FL BREVARD ONTACT: JOSEPH H GLOV DURCE:	RD . 32904	REV: ID1: ID2: STATUS: PHONE:	4/4/11 058842440 8842440.00 CLOSED KEN MARSHA	ALL	
<u>TE INFORMATION</u>					
OTAL NUMBER OF TANKS	: 1				
ACILITY TYPE: EP CO:	C - FUEL USER/NON-I N	RETAIL			
ANK INFORMATION					
ANK ID: /I: /STALLED:	1 TANK	STATUS: DEP CO: STAT DATE:	CLOSED N 01-APR-1989		
K STAT: APACITY(GAL): DNTENT: .ACE: (PE:	B - REMOVED 287 O - NEW/LUBE OIL ABOVEGROUND C - FUEL USER/NON-1	RETAIL			

RCRANLR SEARCH ID: 79 DIST/DIR: 0.25 SE ELEVATION: 27 MAP ID: 55 NAME: FLORIDA TRUCK and EQUIPMENT REP ADDRESS: REV: 3/10/11 D1: FL0000541250 ID2: FL0000541250 ID2: ONTACT: BREVARD STATUS: NLR CONTACT: FPA PHONE: STATUS: NLR STTE INFORMATION: TIM LAWARRE 7625 PROGRESS CIRCLE WEST MELBOURNE FL 329040 STATUS: NLR PHONE: 3219847600 S19847600 S19847600 S19847600 UNIVERSE INFORMATION: S19847600 S19847600 S19847600 S19847600 UNIVERSE INFORMATION: S19847600 S19847600 S19847600 S19847600 UNIVERSE INFORMATION: S199847600 S199847600 S199847600 S199847600 UNIVERSE INFORMATION: S199847600 S199847600 S199847600 S199847600 S199847600 UNIVERSE INFORMATION: S199847600 S199847600 S199847600 S199847600 S199847600 S199847600 S199847600 ENFORCEMENT INFORMATION: S199847600 S199847600 S199847600	Target Property:	I-95 @ ELLIS MELBOURNE			JOB:	R10012		
NAME: FLORIDA TRUCK and EQUIPMENT REP REV: 3/10/11 ADDRESS: 7625 PROGRESS CIR ID1: FL0000541250 WEST MELBOURNE FL 32904 ID2: NLR CONTACT: STATUS: NLR SOURCE: EPA PHONE: SITE INFORMATION TIM LAWARRE 7625 PROGRESS CIRCLE WEST MELBOURNE FL 329040 WEST MELBOURNE FL 329040 PHONE: 3219847600 UNIVERSE INFORMATION: NINFORMATION: NAIC INFORMATION ENFORCEMENT INFORMATION:			Ι	RCRANLR				
ADDRESS: 7625 PROGRESS CIR WEST MELBOURNE FL 32904 BREVARD CONTACT: SOURCE: EPA SITE INFORMATION CONTACT INFORMATION: MERICAL STATUS: NLR PHONE: SITE INFORMATION: MINIMARE 7625 PROGRESS CIRCLE WEST MELBOURNE FL 329040 PHONE: 3219847600 UNIVERSE INFORMATION: NAIC INFORMATION: ENFORCEMENT INFORMATION:	SEARCH ID: 79	DIST/DIR:	0.25 SE	ELEVATION:	27	MA	P ID:	55
CONTACT INFORMATION:TIM LAWARRE 7625 PROGRESS CIRCLE WEST MELBOURNE FL 329040PHONE:3219847600UNIVERSE INFORMATION:Herein and and and and and and and and and an	ADDRESS: 7625 PROGRESS (WEST MELBOUR BREVARD CONTACT:	CIR	EP	ID1: ID2: STATUS:	FL000			
PHONE: 3219847600 UNIVERSE INFORMATION:		7625 PRO	GRESS CIRCLE	9040				
NAIC INFORMATION ENFORCEMENT INFORMATION:	PHONE:							
		<u>ON:</u>						

Target Property:	I-95 @ ELLIS ROAD MELBOURNE FL 32904		JOB: R1001	2	
		RCRAGN			
SEARCH ID: 20	DIST/DIR: 0.25 SE	ELEVATION:	27	MAP ID:	55
NAME: FLORIDA TRUCK ADDRESS: 7625 PROGRESS C WEST MELBOURN BREVARD CONTACT: TIM LAWARRE SOURCE: EPA		REV: ID1: ID2: STATUS: PHONE:	11/13/08 FL0000541250 VGN 3219847600		
SITE INFORMATION					
UNIVERSE TYPE:					
SQG - SMALL QUANTITY GENE	ERATOR: GENERATES 100 - 1000 KG	MONTH OF HAZARDOUS	WASTE		
SIC INFORMATION:					
0011 - DISCONTINUED, CHANG 0011 - DISCONTINUED, CHANG	ED, OR UNKNOWN ED, OR UNKNOWN				
ENFORCEMENT INFORMATION	<u>ON:</u>				
VIOLATION INFORMATION:					

Target Property:	I-95 @ ELLIS MELBOURNE	ROAD FL 32904		JOB: R1001	12	
		I	RCRAGN			
SEARCH ID: 50	DIST/DIR:	0.26 SE	ELEVATION:	24	MAP ID:	56
NAME: REGENCY COMM ADDRESS: 7505 TECHNOLO MELBOURNE FL BREVARD CONTACT: PETE ROGELL SOURCE: EPA	MUNICATIONS INC GY DR . 32904		REV: ID1: ID2: STATUS: PHONE:	6/6/06 FLD067857110 SGN 3057771414		
<u>SITE INFORMATION</u> CONTACT INFORMATION:	PETE RC 7505 TEC MELBOU	GELL HNOLOGY DR RNE FL 329010				
PHONE:	305777	1414				
UNIVERSE INFORMATION: NAIC INFORMATION ENFORCEMENT INFORMAT VIOLATION INFORMATION:						

Target Property:	I-95 @ ELLIS MELBOURNE			JOB:	R10012	
		I	RCRANLR			
SEARCH ID: 104	DIST/DIR:	0.26 SE	ELEVATION:	24	MAP ID:	56
NAME:REGENCY COMMADDRESS:7505 TECHNOLOGMELBOURNE FL 3BREVARDCONTACT:SOURCE:EPA	Y DR		REV: ID1: ID2: STATUS: PHONE:	3/10/1 FLD0 NLR	11 67857110	
CONTACT INFORMATION:	PETE RO 305777141					
UNIVERSE INFORMATION: GOVERNMENT PERFORMANCI GPRA CA BASELINE UNIVERSI GPRA CA 2008:		C T (GPRA) NO NO				
SUBJECT TO CORRECTIVE ACT SUBJCA: SUBJCA TSD 3004: SUBJCA TSD 3004: SUBJCA TSD DISCRETION: PERMIT WORKLOAD:	TION (SUBJCA)	NO NO NO				
CLOSURE WORKLOAD: POST CLOSURE WORKLOAD: PERMITTING /CLOSURE/POST CORRECTIVE ACTION WORK GENERATOR STATUS: TRANSPORTER: UNIVERSAL WASTE: RECYCLER: USED OIL: IMPORTER: MIXED WASTE GENERATOR: ONSITE BURNER EXEMPT: FURNACE EXEMPTION: UNDERGROUND INJECTION:	F-CLOSURE PROG LOAD:	RESS: NO NO NO NO NO NO NO NO NO NO NO NO NO				
NAIC 1: NAIC 2: NAIC 3: NAIC 4:		ING				

Target Property:	I-95 @ ELLIS ROAD MELBOURNE FL 3290		OB: R10012
		SPILLS80	
SEARCH ID: 135	DIST/DIR: 0.27 NV	W ELEVATION: 2	26 MAP ID: 57
NAME: HARRIS CORP-INF ADDRESS: 150 WICKHAM RD MELBOURNE FL 3 BREVARD CONTACT: SOURCE:		REV: ID1: ID2: STATUS: PHONE:	9/01/01 058622209 8622209 CLOSED
SITE INFORMATION			
RELATED PARTY:			
ID NUMBER: ROLE: BEGIN:	9489 ACCOUNT (1/10/86	DWNER	
NAME:			
PHONE:	4077275844		
BAD ADDR INDICATOR: FAC CONTAM ID: CLEAN UP STATUS: SCORE: RANK:	N 5683 NREQ		
DISCHARGE INFORMATION DATE OF DISCHARGE: DATE OF INSPECTION: CLEANUP WORK STATUS: LEAD AGENCY: SUBSTANCE DISCHARGED: AMOUNT DISCHARGED: SCORE:	4/18/88 8/23/88 ACTIVE LP-LOCAL F P-GENERIC		
SCORE DATE: INFORMATION SOURCE: DNR STATUS: CLEANUP REQUIRED:	NREQ-CLEA	LY DETECTION INITIATIVE) NUP NOT REQUIRED BY CHAPTER NUP REQUIRED	17-770 RULES
SOIL AFFECTED: SURFACE WATER AFFECTED NUM OF DRINKING WELLS AI GROUNDWATER AFFECTED: MONITOR WELLS:			
TASK INFORMATION			
RAP			
TASK ID NUMBER: ORDER COMPLETION: PAYMENT DATE:	16111	CLEANUP RESP: ACTUAL COMPLETION: ACTUAL COST:	ST
<u>RA</u>			
TASK ID NUMBER: ACTUAL COST:	16112	CLEANUP RESP: YEARS TO COMP:	ST
<u>SRC</u>		- Co	ontinued on next page -

Target Property:	I-95 @ ELLIS MELBOURNE			JOB: R100	012	
			SPILLS80			
SEARCH ID: 135	DIST/DIR:	0.27 NW	ELEVATION:	26	MAP ID:	57
NAME: HARRIS CORP-I ADDRESS: 150 WICKHAM I MELBOURNE FI BREVARD CONTACT: SOURCE:		EMS DIV	REV: ID1: ID2: STATUS: PHONE:	9/01/01 058622209 8622209 CLOSED		
ACTION TYPE: REVIEW DATE: COMMENT:			SUBMIT DATE: ISSUE DATE:			
<u>SA</u>						
ID NUMBER: COMPLETION DATE: ACTUAL COST:	16110		CLEANUP RESP: PAYMENT DATE:	ST		
<u>SR</u>						
ID NUMBER: ORAL DATE:	16109		CLEANUP RESP: WRITTEN DATE:	ST		
FREE PROD REMOVAL: TONNAGE REMOVED: OTHER TREATMENT:			SOIL REMOVAL: TREATMENT:			
COST: SR ALTERNATE PROCEDUI SR ALTERNATE PROCEDUI SR COMPLETION STATUS: SR ALTERNATE PROCEDUI	RE STATUS DATE:	:				

Target Property:	I-95 @ ELLIS MELBOURNE			JOB: R1001	12	
		R	CRANLR			
SEARCH ID: 82	DIST/DIR:	0.27 NW	ELEVATION:	26	MAP ID:	57
NAME: HARRIS CORP ISE ADDRESS: 150 WICKHAM RE MELBOURNE FL 3 BREVARD CONTACT:)		REV: ID1: ID2: STATUS: PHONE:	1/13/10 FLD981019375 NLR		
SOURCE: EPA						
<u>SITE INFORMATION</u> CONTACT INFORMATION:	1025 W N	MELCHIORI ASA BLVD MS-45 RNE FL 329190				
PHONE:	321674	4563				
UNIVERSE INFORMATION:						
NAIC INFORMATION						
ENFORCEMENT INFORMATIO	<u>ON:</u>					
VIOLATION INFORMATION:						

	5 @ ELLIS ROAD BOURNE FL 32904		JOB: R1001					
LUST								
SEARCH ID: 153 DI	ST/DIR: 0.27 NW	ELEVATION:	26	MAP ID:	57			
NAME: HARRIS CORP-INFORMA ADDRESS: 150 WICKHAM RD MELBOURNE FL 32904 BREVARD CONTACT: SOURCE: FL DEP	TION SYSTEMS DIV	REV: ID1: ID2: STATUS: PHONE:	4/4/11 058622209 8622209.00 FACILITY OPE (321) 729-3928					
DISCHARGE INFORMATION								
DISCHARGE DATE: COMBINED: SCORE: SCORE DATE:	04/18/1988							
CLEANUP REQUIRED: WORK STATUS: DISCHARGE CLEANUP STATUS: INFO SOURCE: OTHER SOURCE: SITE MANAGER: MANAGER END DATE: TANK OFFICE:	N - NO CLEANUP REQUIR COMPLETED NREQ - CLEANUP NOT RE E - EDI							
UST INFORMATION								
TOTAL NUMBER OF TANKS:	6							
FACILITY TYPE: DEP CO:	C - FUEL USER/NON-RETA N	AIL						
TANK INFORMATION								
TANK ID: TVI: INSTALLED:	1 TANK 01-DEC-1979	STATUS: DEP CO: STAT DATE:	OPEN N 30-NOV-1987	,				
TK STAT: CAPACITY(GAL): CONTENT: PLACE: TYPE:	A - CLOSED IN PLACE 4000 B - UNLEADED GAS UNDERGROUND C - FUEL USER/NON-RETA	AIL						
TANK ID: TVI: INSTALLED:	2 TANK 01-DEC-1979	STATUS: DEP CO: STAT DATE:	OPEN N 30-NOV-1987	,				
TK STAT: CAPACITY(GAL): CONTENT: PLACE: TYPE:	A - CLOSED IN PLACE 4000 B - UNLEADED GAS UNDERGROUND C - FUEL USER/NON-RETA	AIL						
TANK ID: TVI: INSTALLED:	3 TANK 01-NOV-1987	STATUS: DEP CO: STAT DATE:	OPEN N 26-JUL-1996					
TK STAT: CAPACITY(GAL): CONTENT: PLACE: TYPE:	B - REMOVED 1000 B - UNLEADED GAS ABOVEGROUND C - FUEL USER/NON-RETA	AIL						
		- (Continued on ne	ext page -				

Target Property:	I-95 @ ELLIS ROAD MELBOURNE FL 32904		JOB: R100	012
		LUST		
SEARCH ID: 153	DIST/DIR: 0.27 NW	ELEVATION:	26	MAP ID: 57
NAME: HARRIS CORP-INF ADDRESS: 150 WICKHAM RD MELBOURNE FL 3 BREVARD CONTACT: SOURCE: FL DEP		REV: ID1: ID2: STATUS: PHONE:	4/4/11 058622209 8622209.00 FACILITY OF (321) 729-392	
TANK ID: TVI: INSTALLED: TK STAT:	4 TANK 01-APR-2006 U - IN SERVICE	STATUS: DEP CO: STAT DATE:	OPEN N 01-APR-200	6
TK STAT: CAPACITY(GAL): CONTENT: PLACE: TYPE:	1000 G - EMERG GENERAT ABOVEGROUND C - FUEL USER/NON-I			
TANK ID: TVI: INSTALLED:	5 TANK 01-SEP-2010	STATUS: DEP CO: STAT DATE:	OPEN N 01-SEP-2010)
TK STAT: CAPACITY(GAL): CONTENT: PLACE: TYPE:	U - IN SERVICE 4000 G - EMERG GENERAT ABOVEGROUND C - FUEL USER/NON-1			
TANK ID: TVI: INSTALLED:	6 TANK 01-SEP-2010	STATUS: DEP CO: STAT DATE:	OPEN N 01-SEP-2010)
TK STAT: CAPACITY(GAL): CONTENT: PLACE: TYPE:	U - IN SERVICE 4000 G - EMERG GENERAT ABOVEGROUND C - FUEL USER/NON-1			
4 4 4 4 5 5 5 5 5 5 5 5 5 5 5 6 6 6 6 6	B - INTERNAL LINING C - STEEL G - SACRIFICIAL AND M - SPILL CONTAINM R - DOUBLE WALL - 7 X - CONCRETE B - INTERNAL LINING C - STEEL G - SACRIFICIAL AND M - SPILL CONTAINM R - DOUBLE WALL - 7 X - CONCRETE B - INTERNAL LINING C - STEEL G - SACRIFICIAL AND M - SPILL CONTAINM R - DOUBLE WALL - 7 X - CONCRETE	DDE CP IENT BUCKET FANK JACKET G DDE CP IENT BUCKET FANK JACKET G DDE CP IENT BUCKET		
PIPING INFORMATION				
TANK ID:	DESCRIPTION:			

Target Property	I-95 @ ELLIS I MELBOURNE F			JO	B: R100	12	
			LUST				
SEARCH ID: 153	DIST/DIR:	0.27 NW	ELEVATIO	N: 26		MAP ID:	57
NAME: HARRIS CORP- ADDRESS: 150 WICKHAM MELBOURNE I BREVARD CONTACT: SOURCE: FL DEP		MS DIV	REV ID1: ID2: STAT PHO	TUS:	4/4/11 058622209 8622209.00 FACILITY OP (321) 729-3928		
4 4 4 5 5 5 5 5 5 5 5 5 5 5 5 5 5 5 5 5	B - STEEL/ D - EXTER G - PIPE TI A - ABV, N B - STEEL/ G - PIPE TI A - ABV, N B - STEEL/	IO SOIL CONT IGALVANIZED NAL PROTEC RENCH LINER IO SOIL CONT GALVANIZED GALVANIZED RENCH LINER) METAL TIVE COATING ACT) METAL ACT) METAL				
MONITORING INFORMAT	ION						
<u>FANK ID:</u> 4 4 4 5 5 5 6 6 6 6 6 6 6 6 6 7 - DEP APPI	Q - VISUA R - MONIT Z - DEP AF D - SPCC P F - MONIT Q - VISUA R - MONIT Z - DEP AF D - SPCC P F - MONIT Q - VISUA	OR DBL WALI L INSPECTION OR TANK BOT PROVED MON LAN OR DBL WALI L INSPECTION OR TANK BOT PROVED MON LAN	ITOM SPACE NITORING L TANK SPACE N OF ASTS ITOM SPACE NITORING L TANK SPACE N OF ASTS				

	-95 @ ELLIS ROAD ELBOURNE FL 32904		JOB:	R10012	
		RCRAGN			
SEARCH ID: 24	DIST/DIR: 0.27 NW	ELEVATION:	26	MAP ID:	57
NAME: HARRIS CORP ISD ADDRESS: 150 WICKHAM RD MELBOURNE FL 3293 BREVARD CONTACT: SOURCE: EPA	5	REV: ID1: ID2: STATUS: PHONE:	3/10/11 FLD981 VGN	1019375	
<u>SITE INFORMATION</u>					
CONTACT INFORMATION:	NANCY MELCHIOR 1025 W NASA BLVD MELBOURNE FL 329	MS-45			
PHONE:	3216744563				
UNIVERSE INFORMATION:					
SNC: BOYSNC: GPRA PERMIT: GPRA POSTCLOSURE: GPRA CA: GPRA CME: PERM PROG:	N - NO N - NO N - NO N - NO N - NO N - NO				
SUBJCA NON TSD: CA WRKLD: GEN STATUS: WASTE	N - NO N - NO SQG - SMALL QUAN	ITITY GENERATOR: GENERATE	S 100 - 1000) KG/MONTH OF HAZ	ARDOUS
PREM WRKLD: CLOSURE WRKLD: P C WRKLD: SUBJCA: SUBJCA TSD 3004:	 N - NO N - NO				
NAIC INFORMATION					
ENFORCEMENT INFORMATION:					

	@ ELLIS ROAD BOURNE FL 32904		JOB: R1001	2				
RCRAGN								
SEARCH ID: 42 DIS	T/DIR: 0.28 SE	ELEVATION:	21	MAP ID:	58			
NAME: ONYX ENVIRONMENTAL ADDRESS: 4317 FORTUNE PL WEST MELBOURNE FL 329 BREVARD CONTACT: SOURCE: EPA		REV: ID1: ID2: STATUS: PHONE:	6/6/06 FLD984262790 TRANSPORTEF	2				
SITE INFORMATION								
CONTACT INFORMATION:	BARRY HAMILTON 4317-L FORTUNE PL WEST MELBOURNE FL 3	329040						
PHONE:	3217222455							
<u>UNIVERSE INFORMATION:</u> NAIC INFORMATION								
488999 - ALL OTHER SUPPORT ACTIVIT	IES FOR TRANSPORTATIO	ON						
ENFORCEMENT INFORMATION:								
AGENCY: TYPE:	S - STATE DAT 312 - DEP SHORT FORM		5/22/1995					
AGENCY: TYPE:	S - STATE DAT 115 - DEP MEETING	ГЕ:	2/22/1995					
AGENCY: ГУРЕ:	S - STATE DAT 125 - DEP WARNING LET		2/2/1995					
AGENCY: TYPE:	S - STATE DAT 115 - DEP MEETING	ГЕ:	2/22/1995					
AGENCY: FYPE:	S - STATE DAT 125 - DEP WARNING LET		2/2/1995					
AGENCY: TYPE:	S - STATE DAT 312 - DEP SHORT FORM		5/22/1995					
VIOLATION INFORMATION:								
VIOLATION NUMBER: DETERMINED: CITATION: RESOLVED: TYPE:		TERMINED BY:	S - STATE S - STATE					
VIOLATION NUMBER: DETERMINED: CITATION: RESOLVED: TYPE:		T ERMINED BY: 3 B	S - STATE S - STATE					
VIOLATION NUMBER: DETERMINED: CITATION:			S - STATE S - STATE					
		- (Continued on nex	xt page -				

Targ	et P	roperty:	I-95 @ ELLIS MELBOURNE				JOB: R10	012	
					RCRAGN				
SEARCH	ID:	42	DIST/DIR:	0.28 SE	ELEVA	ATION:	21	MAP ID:	58
NAME: ADDRESS: CONTACT: SOURCE:	4317 WES	X ENVIROM FORTUNE PI T MELBOUR VARD	MENTAL SERVICES L NE FL 32904	LLC		REV: ID1: ID2: STATUS: PHONE:	6/6/06 FLD98426279 TRANSPORT		
RESOLVED TYPE:			3/10/1995 GENERA	TOR-OTHER R	EQUIREMENTS				

Target Property:	I-95 @ ELLIS MELBOURNE			JOB:	R10012	
		F	RCRANLR			
SEARCH ID: 95	DIST/DIR:	0.28 SE	ELEVATION:	21	MAP ID:	58
NAME: ONYX ENVIRONM ADDRESS: 4317 FORTUNE PL WEST MELBOURI BREVARD CONTACT: SOURCE: EPA		LLC	REV: ID1: ID2: STATUS: PHONE:		1 84262790	
CONTACT INFORMATION:	MARK L 32172224					
UNIVERSE INFORMATION: GOVERNMENT PERFORMANC GPRA CA BASELINE UNIVERSI GPRA CA 2008:		CT (GPRA) NO NO				
SUBJECT TO CORRECTIVE AC SUBJCA: SUBJCA TSD 3004: SUBJCA NON TSD: SUBJCA TSD DISCRETION: PERMIT WORKLOAD: CLOSURE WORKLOAD: POST CLOSURE WORKLOAD		NO NO NO				
PERMITTING /CLOSURE/POS CORRECTIVE ACTION WORF GENERATOR STATUS: TRANSPORTER: UNIVERSAL WASTE: RECYCLER: USED OIL: IMPORTER: MIXED WASTE GENERATOR: ONSITE BURNER EXEMPT: FURNACE EXEMPTION: UNDERGROUND INJECTION:	KLOAD:	ERESS: NO NO NO NO NO NO NO NO NO NO NO				
NAIC 1: NAIC 2: NAIC 3: NAIC 4:		Scenic	and Sightseeing Transporta	ation, Land		

Target Property:	I-95 @ ELLIS ROAD MELBOURNE FL 32904	J	IOB: R10012	
		RCRACOR		
SEARCH ID: 2	DIST/DIR: 0.28 SE	ELEVATION:	21 MAP I	D: 58
NAME: AERC COM INC ADDRESS: 4317 L FORTUNE WEST MELBOURD BREVARD CONTACT: SOURCE: EPA UNIVERSE INFORMATION:		REV: ID1: ID2: STATUS: PHONE:	3/10/11 FLD984262782 CA	
UNIVERSE INFORMATION:				

	@ ELLIS ROAD BOURNE FL 3290	4	JO)B: R1001	2	
		RCRATSD				
SEARCH ID: 1 DIS	ST/DIR: 0.28 SE	ELEVA	FION: 21	l	MAP ID:	58
NAME: AERC COM INC ADDRESS: 4317 L FORTUNE PL WEST MELBOURNE FL 32 BREVARD CONTACT: SOURCE: EPA	904		ID1: ID2:	11/10/10 FLD984262782 TSD		
SITE INFORMATION						
CONTACT INFORMATION:	JAMES BELL VP REG and TECH 4317-L FORTUNE P WEST MELBOURN					
PHONE:	4079521516					
UNIVERSE NAME:						
INCINERATOR SUBJECT TO CORRECTIVE ACTION ST: STORAGE AND TREATMENT SUBJECT TO CEI DF: LAND DISPOSAL FACILITY TSDS SUBJECT TO CORRECTIVE ACT						
SIC INFORMATION: 7389 - SERVICES - BUSINESS SERVICES	NEC					
ENFORCEMENT INFORMATION:	, NEC					
VIOLATION INFORMATION:						
VIOLATION NUMBER: DETERMINED: CITATION: TYPE:	0001 28-JUL-00 62-737.400(5)(b) GOR - GENERATOF	RESPONSIBLE: DETERMINED BY: RESOLVED: OTHER REQUIREMEN	S - S	STATE STATE		
VIOLATION NUMBER: DETERMINED: CITATION: TYPE:	0002 28-JUL-00 40CFR264.35 DGS - TSD GENERA	RESPONSIBLE: DETERMINED BY: RESOLVED: AL STANDARDS		STATE STATE		

Target Property:	I-95 @ ELLIS RO MELBOURNE FL			JOB: R100	012	
		RCR	AGN			
SEARCH ID: 37	DIST/DIR: 0.2	28 SE E	LEVATION:	21	MAP ID:	58
NAME: MERCURY TECHN ADDRESS: 4317 L FORTUNE F WEST MELBOURN BREVARD CONTACT: FRANK SOLDANO SOURCE: EPA	PL NE FL 32904		REV: ID1: ID2: STATUS: PHONE:	FLD98426278 LGN 4079521516	32	
ADDRESS: 4317-L FORTUN WEST MELBOU			NOTII PART			
ACTIVITIES: LG: GENERAT	TES MORE THAN 1000 K	KG/MONTH OF HAZ	ARDOUS WASTE			
RAATS: A VIOL: NUM: ENF:	IOL DATE: CTION DATE:	AGENCY: DOCKET:		UPDATED: 1 UPDATED:	1-10-98	
DATE:	ASSESS:		SETTLE:			

Target Property:	I-95 @ ELLIS MELBOURNE			JOB:	R10012	
			RCRANLR			
SEARCH ID: 67	DIST/DIR:	0.30 SE	ELEVATION:	20	MAP ID:	59
NAME: ATLANTIS LABOR ADDRESS: 700 S JOHN RODE WEST MELBOURN BREVARD CONTACT: SOURCE: EPA	S BLVD		REV: ID1: ID2: STATUS: PHONE:	3/10/1 FLR0 NLR	11 00069948	
<u>SITE INFORMATION</u> CONTACT INFORMATION:	700 S JOH	S GRACF IN RODES BLVI ELBOURNE FL 3	D BLDG B UNIT 5 32904			
PHONE:	321727	7020				
UNIVERSE INFORMATION:						
NAIC INFORMATION						
ENFORCEMENT INFORMATIO	ON:					
VIOLATION INFORMATION:						

Target Property:	I-95 @ ELLIS ROAD MELBOURNE FL 329		JOB:	R10012	
		RCRAGN			
SEARCH ID: 6	DIST/DIR: 0.30 S	E ELEVATION	N: 20	MAP ID:	59
NAME: ATLANTIS LABO ADDRESS: 700 S JOHN RODE WEST MELBOUR BREVARD CONTACT: SOURCE: EPA	S BLVD	REV: ID1: ID2: STAT PHO	FLR000 T US: VGN	069948	
SITE INFORMATION					
UNIVERSE TYPE:					
CEG - CONDITIONALLY EXEM WASTE	PT SMALL QUANTITY GEN	ERATORS: GENERATES LESS	THAN 100 KG/M	MONTH OF HAZARD	OUS
SIC INFORMATION:					
0011 - DISCONTINUED, CHANC	ED, OR UNKNOWN				
ENFORCEMENT INFORMATI	ON:				
	<u>011.</u>				
VIOLATION INFORMATION:					

Target Property:	I-95 @ ELLIS ROAD MELBOURNE FL 32904		JOB: R1002	12	
		RCRAGN			
SEARCH ID: 48	DIST/DIR: 0.30 SE	ELEVATION:	22	MAP ID:	60
NAME: PRECISION SHEET ADDRESS: 4324 FORTUNE PL MELBOURNE FL 3 BREVARD CONTACT: SOURCE: EPA	_	REV: ID1: ID2: STATUS: PHONE:	3/10/11 FLD984248195 SGN		
<u>SITE INFORMATION</u> UNIVERSE INFORMATION: NAIC INFORMATION					
ENFORCEMENT INFORMATIO	<u>ON:</u>				

Target Property:	I-95 @ ELLIS R MELBOURNE FI			JOB: R10	0012	
		EF	RNS			
SEARCH ID: 122	DIST/DIR: 0	.30 SE	ELEVATION:	22	MAP ID:	60
NAME: SBS PRECISION SI ADDRESS: 4324 FORTUNE PL MELBOURNE FL 3 BREVARD CONTACT: SOURCE: EPA	,		REV: ID1: ID2: STATUS: PHONE:	2/14/92 254457 : FIXED FAC	ILITY	
SPILL INFORMATION DATE OF SPILL:	2/14/1992	TIME OF SPILL:	1500			
PRODUCT RELEASED (1): QUANTITY (1): UNITS (1):	ALUMINUM ACID: 0 UNK	S				
PRODUCT RELEASED (2): QUANTITY (2): UNITS (2):	PAINTS 0 UNK					
PRODUCT RELEASED (3): QUANTITY (3): UNITS (3):	AERODITE 0 UNK					
MEDIUM/MEDIA AFFECTED AIR: LAND: WATER: WATERBODY AFFECTED BY	NO YES NO RELEASE:	GROUNDWATER FIXED FACILITY OTHER: SOIL AND FACILI	NO NO			
<u>CAUSE OF RELEASE</u> DUMPING: NATURAL PHENOMENON: OTHER CAUSE: UNKNOWN:	NO NO NO	EQUIPMENT FAI OPERATOR ERR(TRANSP. ACCIDE	OR:	NO NO NO		
ACTIONS TAKEN: NONI RELEASE DETECTION: 55 GA MISC. NOTES: PAIN				ES TOLD TO DU	MP THE MATERI	AL
DISCHARGER INFORMATION DISCHARGER ID: TYPE OF DISCHARGER: NAME OF DISCHARGER: ADDRESS:	254457 PRIVATE ENTERPI SBS PRECISION SH 4324 FORTUNE PL MELBORNE FL 32	IEET METAL ACE	DUN and BRADS	STREET :		

Target	Property:	I-95 @ ELLIS MELBOURNE I				JOB: R100	12	
				ERNS				
SEARCH ID): 118	DIST/DIR:	0.30 NW	ELEV	ATION:	24	MAP ID:	61
ADDRESS: C M B CONTACT: SOURCE: E	IELBOURNE FL 3 REVARD PA	TEST SERVICE, 200 H	EAST DR, 407-768-0	00	REV: ID1: ID2: STATUS: PHONE:	01-20-98 61080 UNKNOWN		
CERCLIS (Y/N) MAT:): HUMISEAL TH	INNER 521	QUANT:	0	UNKNOWI	1		
LOCATION: CITY:	CONSIGNEE M LARGO FL 3464	C TEST SERVICE, 20 430000	0 EAST DR, 407-76 REPORTED:	58-0041/ WH 06-21-88	ERE MATER	IA		
SOURCE: CAUSE:	UNKNOWN PACKAGE ON UNKNOWN	UPS TRUCK THAT W	MEDIUM: /AS LEAKING/QU.	AIR ART CONTA	AINER S			
ACT: BY:	DRIVER OF TR	UCK WAS OVER CO	ME BY VAPORS L	OST 4 DAY	S OF WORK	DUE		

Targ	et Property:	I-95 @ ELLIS MELBOURNE			JOB: R100)12	
			R	CRANLR			
SEARCH	ID: 94	DIST/DIR:	0.31 SE	ELEVATION:	21	MAP ID:	62
NAME: ADDRESS: CONTACT: SOURCE:	NEOS TECHNOL 4300 FORTUNE F MELBOURNE FL BREVARD EPA	Ľ		REV: ID1: ID2: STATUS: PHONE:	3/10/11 FLD98424025 NLR	9	
<u>SITE INFOR</u>	<u>MATION</u>						
CONTACT I	NFORMATION:	520 NOR	EEDWELL I'H DR I'RNE FL 329349277				
PHONE:		321676	59020				
UNIVERSE 1	NFORMATION:						
SUBJECT TO	CORRECTIVE A	CTION (SUBJCA)					
BEGINNING PERMIT WC CLOSURE V POST CLOS PERMITTIN	N TSD: NT NON-COMPLI G OF THE YEAR S ORKLOAD: VORKLOAD: URE WORKLOAI (G /CLOSURE/PO VE ACTION WOR	NC: D: ST-CLOSURE PROC	N - NC N - NC N - NC N - NC :RESS: N - NC N - NC				
INSTITUTIO HUMAN EX GW CONTR			Ν				
LAND TYPE	:		Р				
NAIC INFOI	<u>RMATION</u>						
562998 - ALL	OTHER MISCELI	LANEOUS WASTE M	ANAGEMENT SER	VICES			
ENFORCEM	ENT INFORMAT	ION:					
VIOLATION	INFORMATION	<u>i</u>					
HAZARDOU	S WASTE INFOR	MATION:					
carbon tetrach	loride and chlorinat	ed fluorocarbons; all sp	ent solvent mixtures	loroethylene, trichlorethylen s/blends used in degreasing of solvents listed in F002, F004	containing, before u	se, a total of ten p	percent or

of these spent solvents and spent solvent mixtures. F003 - The following spent non-halogenated solvents: Xylene, acetone, ethyl acetate, ethyl benzene, ethyl ether, methyl isobutyl ketone, n-butyl alcohol, cyclohexanone, and methanol; all spent solvent mixtures/ blends containing, before use, only the above spent non- halogenated solvents; and all spent solvent mixtures/blends containing, before use, one or more of the above non-halogenated solvents, and a total of ten percent or more (by volume) of one or more of those solvents listed in F001, F002, F004, and F005; and still bottoms from the recovery of these spent solvents and spent solvent mixtures. F005 - The following spent non-halogenated solvents: toluene, methyl ethyl ketone, carbon disulfide, isobutanol, pyridine, benzene, 2-ethoxyethanol, and 2-nitropropane; all spent solvent mixtures/blends containing, before use, a total of ten percent or more (by volume) of one or more of the above non-halogenated solvents from the recovery of these spent solvents and spent solvent mixtures.

- Continued on next page -

Target Property:	I-95 @ ELLIS RO MELBOURNE FL	DAD 32904		JOB: R1001	12	
		RCR	ANLR			
SEARCH ID: 94	DIST/DIR: 0.1	31 SE 1	ELEVATION:	21	MAP ID:	62
NAME: NEOS TECHNOLO ADDRESS: 4300 FORTUNE P MELBOURNE FL BREVARD CONTACT: SOURCE: EPA	L		REV: ID1: ID2: STATUS: PHONE:	3/10/11 FLD984240259 NLR		
SOURCE: EPA J031 - 1-Butanol (I) (OR) n-Butyl J154 - Methanol (I) (OR) Methyl J220 - Benzene, methyl- (OR) To J228 - Ethene, trichloro- (OR) Tri	alcohol (I) alcohol (I) luene chloroethylene					

Target Property:	I-95 @ ELLIS ROAD MELBOURNE FL 32904		JOB: R1001	2	
]	RCRAGN			
SEARCH ID: 40	DIST/DIR: 0.31 SE	ELEVATION:	21	MAP ID:	62
NAME: NEOS TECHNOLO ADDRESS: 4300 FORTUNE PI MELBOURNE FL BREVARD CONTACT: STEVE BEDWELI SOURCE: EPA	32904	REV: ID1: ID2: STATUS: PHONE:	11/13/08 FLD984240259 SGN 3216769020		
<u>SITE INFORMATION</u> CONTACT INFORMATION:	STEVE BEDWELL 520 NORTH DR MELBOURNE FL 329340				
PHONE:	3216769020				
UNIVERSE INFORMATION: NAIC INFORMATION					
ENFORCEMENT INFORMATI	<u>ON:</u>				
VIOLATION INFORMATION:					

Target Property:	I-95 @ ELLIS MELBOURNE			JOB: R1001	12	
			RCRAGN			
SEARCH ID: 59	DIST/DIR:	0.31 SE	ELEVATION:	20	MAP ID:	63
NAME: VEOLIA ES TECH ADDRESS: 4301 FORTUNE PL WEST MELBOUR BREVARD CONTACT: WAYNE R BULSIE SOURCE: EPA	NE FL 32904	LLC	REV: ID1: ID2: STATUS: PHONE:	7/3/08 FLR000114082 VGN 9195283996		
CONTACT INFORMATION:						
	GERALD 32172224: GERALD		ES.COM			
UNIVERSE INFORMATION:						
GOVERNMENT PERFORMANC GPRA CA BASELINE UNIVERSI		CT (GPRA) NO				
GPRA CA BASELINE UNIVERSI GPRA CA 2008:	L:	NO				
SUBJECT TO CORRECTIVE AC SUBJCA: SUBJCA TSD 3004: SUBJCA TSD 3004: SUBJCA TSD DISCRETION: PERMIT WORKLOAD: CLOSURE WORKLOAD: POST CLOSURE WORKLOAD POST CLOSURE WORKLOAD PERMITTING /CLOSURE/POS CORRECTIVE ACTION WORK GENERATOR STATUS: TRANSPORTER: UNIVERSAL WASTE: RECYCLER: USED OIL: IMPORTER: MIXED WASTE GENERATOR: ONSITE BURNER EXEMPT: FURNACE EXEMPTION: UNDERGROUND INJECTION: NAIC 1: NAIC 2: NAIC 2: NAIC 2:	: T-CLOSURE PROG KLOAD:	NO CEG YES NO USED NO NO NO NO NO	OIL TRANSPORTER			
NAIC 4:						

Target Property:	I-95 @ ELLIS MELBOURNE			J	OB:	R1001	2	
			RCRANLR					
SEARCH ID: 113	DIST/DIR:	0.31 SE	ELEVA	ΓION:	20		MAP ID:	63
NAME: VEOLIA ES TECH ADDRESS: 4301 FORTUNE PL WEST MELBOUR BREVARD CONTACT: SOURCE: EPA	NICAL SOLUTIONS	LLC		REV: ID1: ID2: STATUS: PHONE:	3/10/11 FLR00 NLR	0114082		
<u>SITE INFORMATION</u> CONTACT INFORMATION:	WEST MI	TUNE PLACE S ELBOURNE FL						
PHONE:	321722	2455						
UNIVERSE INFORMATION: NAIC INFORMATION								
ENFORCEMENT INFORMATIO	<u>ON:</u>							
VIOLATION INFORMATION:								

	-95 @ ELLIS ELBOURNE			JOB: R100	012	
		S	PILLS			
SEARCH ID: 130	DIST/DIR:	0.32 SE	ELEVATION:	26	MAP ID:	64
NAME: HUGHES SUPPLY INC ADDRESS: 2701 W NASA BLVD MELBOURNE FL 32904 BREVARD CONTACT: SOURCE:			REV: ID1: ID2: STATUS: PHONE:	1/2/03 058518426 8518426 CLOSED		
<u>SITE INFORMATION</u>						
RELATED PARTY:						
ID NUMBER: ROLE: BEGIN:	А	0510 ACCOUNT OWNER 2/1/1986				
NAME:	2) A	IUGHES SUPPLY INC 0 N ORANGE AVE 20 .TTN: LEGAL DEPT ORLANDO FL 32801	0			
PHONE:	(4	407) 841-4755				
BAD ADDR INDICATOR: FAC CONTAM ID: CLEAN UP STATUS: SCORE: RANK:		1 723 EMPL				
DISCHARGE INFORMATION						
DATE OF DISCHARGE: DATE OF INSPECTION: CLEANUP WORK STATUS: LEAD AGENCY: SUBSTANCE DISCHARGED: AMOUNT DISCHARGED: SCORE: SCORE DATE: INFORMATION SOURCE: DNR STATUS: CLEANUP REQUIRED:	7. C L D 5 1. I) /6/1998 IFA				
SOIL AFFECTED: SURFACE WATER AFFECTED: NUM OF DRINKING WELLS AFFE GROUNDWATER AFFECTED: MONITOR WELLS:	Y N C TED: 0 Y Y	Ţ				
TASK INFORMATION						
RAP						
TASK ID NUMBER: ORDER COMPLETION: PAYMENT DATE:	16251	Α	LEANUP RESP: CTUAL COMPLETION CTUAL COST:	RP :		
RA						
TASK ID NUMBER: ACTUAL COST:	16252		LEANUP RESP: EARS TO COMP:	RP		
<u>SRC</u>				Continued on r	out nace	

Target Property:	I-95 @ ELLIS ROAD MELBOURNE FL 32904		JOB: R100)12	
		SPILLS			
SEARCH ID: 130	DIST/DIR: 0.32 SE	ELEVATION:	26	MAP ID:	64
NAME: HUGHES SUPPLY ADDRESS: 2701 W NASA BLV MELBOURNE FL 3 BREVARD CONTACT: SOURCE:	/D	REV: ID1: ID2: STATUS: PHONE:	1/2/03 058518426 8518426 CLOSED		
ACTION TYPE: REVIEW DATE: COMMENT:	NFA 9/21/1992	SUBMIT DATE: ISSUE DATE:	9/1/1992 10/7/1992		
<u>SA</u> ID NUMBER: COMPLETION DATE: ACTUAL COST:	16250 5/13/1992	CLEANUP RESP: PAYMENT DATE:	RP		
<u>SR</u> ID NUMBER: ORAL DATE:	16249	CLEANUP RESP: WRITTEN DATE:	RP 8/9/1991		
FREE PROD REMOVAL: TONNAGE REMOVED: OTHER TREATMENT: COMPLETION DATE: COST: SR ALTERNATE PROCEDURE SR ALTERNATE PROCEDURE SR COMPLETION STATUS: SR ALTERNATE PROCEDURE	STATUS DATE:	SOIL REMOVAL: TREATMENT: PAYMENT DATE:	Y		

AME: HUGHES SUPPLY INC- 17 DDRESS: 2701 W NASA BLVD MELBOURNE FL 32904 DD2: 8518426 00 STATUS: FACILITY CLOSED PHONE: (407) 724-5880 OURCE: FL DEP ISCHARGE INFORMATION ISCHARGE DATE: 03/29/1990 OMBINED: CORE: 5 CORE DATE: 11/04/1997 LEANUP REQUIRED: R - CLEANUP REQUIRED COMPLETED ISCHARGE CLEANUP STATUS: NFA - NFA COMPLETE VFO SOURCE: I - PLIRP (INSURANCE) TITE MANAGER: ANA GER END DATE: - ANA GER END DATE: - ST INFORMATION OTAL NUMBER OF TANKS: 1 ACILITY TYPE: C - FUEL USER/NON-RETAIL EP CO: N	AME: HUGHES SUPPLY INC- 17 DDRESS: REV: 4/4/11 DDI: 058518426 005518426.00 MELBOURNE FL 32904 BREVARD D2: 8518426.00 NTACT: FACLILITY CLOSED PHONE: (407) 724-5880 VURCE: FL DEP SCHARGE DATE: 03/29/1990 MBINED: 03/29/1990 MRENDE: 5 ORE: 5 ORE DATE: 11/04/1997 EARUP REQUIRED: R - CLEANUP REQUIRED ORK STATUS: COMPLETED SCHARGE DATE: 11/04/1997 EARUP REQUIRED: R - CLEANUP REQUIRED SCHARGE CLEANUP STATUS: COMPLETED SCHARGE SCHES I- PLIRP (INSURANCE) ITHER SOURCE: I - PLIRP (INSURANCE) ITHER MANAGER: ANAGER: ANAGER END DATE: INK OFFICE: - TI INFORMATION YTAL NUMBER OF TANKS: 1 INK INFORMATION NKI INFORMATION NKI INFORMATION NKI INFORMATION SYALLED: 1 STATI: B - REMOVED PACITY (GAL): 4000 NOTENT: D - VEHICULAR DIESEL ACE: UNDERGROUND			LUST			
DDRESS: 2701 W NASA BLVD MELBOURNE FL 32904 BREVARD ID1: 058518426 DD2: 8518426.00 BREVARD STATUS: FACILITY CLOSED OURCE: FL DEP PHONE: (407) 724-5880 ISCHARGE INFORMATION ISCHARGE DATE: 03/29/1990 OMBINED: CORE 5 CORE DATE: 10/4/1997 LEANUP REQUIRED: R - CLEANUP REQUIRED ISCHARGE CLEANUP STATUS: NFA - NFA COMPLETE VFO SOURCE: I - PLIRP (INSURANCE) JTHER SOURCE: - ST INFORMATION OTAL NUMBER OF TANKS: OTAL NUMBER OF TANKS: 1 ACILITY TYPE: C - FUEL USER/NON-RETAIL EP CO: N	DDRESS: 2701 W NASA BLVD MELBOURNE FL 32904 BREVARD D1: 058518426 DDRESS: 2701 W NASA BLVD MELBOURNE FL 32904 BREVARD D2: 8518426 DVRCE: FACILITY CLOSED PHONE: (407) 724-5880 VURCE: FL DEP FACILITY CLOSED PHONE: (407) 724-5880 SCHARGE INFORMATION SCHARGE DATE: 03/29/1990 SCHARGE DATE: SCHARGE DATE: SCHARGE DATE: SCHARGE DATE: SCHARGE CLEANUP REQUIRED SCHARGE CLEANUP STATUS: NFA - NFA COMPLETE SCHARGE CLEANUP STATUS: SCHARGE SCHARGE:	EARCH ID: 155	DIST/DIR: 0.32 S	E ELEVATION	N: 26	MAP ID:	64
ISCHARGE DATE: 03/29/1990 OMBINED: CORE: 5 CORE ATE: 11/04/1997 LEANUP REQUIRED: R - CLEANUP REQUIRED OVEN STATUS: COMPLETED ISCHARGE CLEANUP STATUS: NFA - NFA COMPLETE ISCHARGE CLEANUP STATUS: NFA - NFA COMPLETE ISCHARGE CLEANUP STATUS: NFA - NFA COMPLETE ITE MANAGER: 1 - PLIRP (INSURANCE) THER SOURCE: ST INFORMATION OTAL NUMBER OF TANKS: 1 ACILITY TYPE: C - FUEL USER/NON-RETAIL EP CO: N	SCHARGE DATE: 03/29/1990 MBINED: ORE: 5 ORE ATE: 11/04/1997 JEANUP REQUIRED: R - CLEANUP REQUIRED DATE: 11/04/1997 JEANUP REQUIRED: R - CLEANUP REQUIRED ORK STATUS: COMPLETED SCHARGE CLEANUP STATUS: NFA - NFA COMPLETE FO SOURCE: I - PLIRP (INSURANCE) ITHER SOURCE: I - PLIRP I - PLIRP (INSURANCE) ITHER SOURCE: I - PLIRP I	DRESS: 2701 W NASA BLVD MELBOURNE FL 3290 BREVARD DNTACT:		ID1: ID2: STATU	0585184 8518426 US: FACILIT	.00 TY CLOSED	
ISCHARGE DATE: 03/29/1990 OMBINED: CORE: 5 CORE ATE: 11/04/1997 LEANUP REQUIRED: R - CLEANUP REQUIRED OVEN STATUS: COMPLETED ISCHARGE CLEANUP STATUS: NFA - NFA COMPLETE ISCHARGE CLEANUP STATUS: NFA - NFA COMPLETE ISCHARGE CLEANUP STATUS: NFA - NFA COMPLETE ITE MANAGER: 1 - PLIRP (INSURANCE) THER SOURCE: ST INFORMATION OTAL NUMBER OF TANKS: 1 ACILITY TYPE: C - FUEL USER/NON-RETAIL EP CO: N	SCHARGE DATE: 03/29/1990 MBINED: ORE: 5 ORE ATE: 11/04/1997 JEANUP REQUIRED: R - CLEANUP REQUIRED DATE: 11/04/1997 JEANUP REQUIRED: R - CLEANUP REQUIRED ORK STATUS: COMPLETED SCHARGE CLEANUP STATUS: NFA - NFA COMPLETE FO SOURCE: I - PLIRP (INSURANCE) ITHER SOURCE: I - PLIRP I - PLIRP (INSURANCE) ITHER SOURCE: I - PLIRP I	SCHARGE INFORMATION					
OTAL NUMBER OF TANKS: 1 ACILITY TYPE: C - FUEL USER/NON-RETAIL EP CO: N ANK INFORMATION	DTAL NUMBER OF TANKS: 1 ACILITY TYPE: C - FUEL USER/NON-RETAIL PP CO: N NK INFORMATION N NKK ID: 1 TANK DEP CO: N OI-JUL-1974 STAT DATE: 31-JUL-1991 K STAT: B - REMOVED PACITY(GAL): 400 NUMBER OF TANKS: D - VEHICULAR DIESEL ACE: UNDERGROUND	MBINED: ORE: ORE DATE: EANUP REQUIRED: DRK STATUS: SCHARGE CLEANUP STATUS: FO SOURCE: IHER SOURCE: IE MANAGER: ANAGER END DATE:	5 11/04/1997 R - CLEANUP REQ COMPLETED NFA - NFA COMPI	ETE			
ACILITY TYPE: C - FUEL USER/NON-RETAIL EP CO: N ANK INFORMATION	CILITY TYPE: C - FUEL USER/NON-RETAIL P CO: N NK INFORMATION NK ID: 1 STATUS: CLOSED 'I: TANK DEP CO: N STALLED: 01-JUL-1974 STAT DATE: 31-JUL-1991 K STAT: B - REMOVED PACITY(GAL): 4000 NTENT: D - VEHICULAR DIESEL ACE: UNDERGROUND	T INFORMATION					
EP CO: N ANK INFORMATION	EP CO: N INK INFORMATION STATUS: CLOSED INK ID: 1 STATUS: CLOSED II: TANK DEP CO: N STALLED: 01-JUL-1974 STAT DATE: 31-JUL-1991 K STAT: B - REMOVED JACCITY(GAL): 4000 DNTENT: D - VEHICULAR DIESEL JACE: UNDERGROUND	TAL NUMBER OF TANKS:	1				
	ANK ID: 1 STATUS: CLOSED 'I: TANK DEP CO: N STALLED: 01-JUL-1974 STAT DATE: 31-JUL-1991 (STAT: B - REMOVED PACITY(GAL): 4000 DNTENT: D - VEHICULAR DIESEL ACE: UNDERGROUND			N-RETAIL			
ANK ID: 1 STATUS. CLOSED	TANK DEP CO: N STALLED: 01-JUL-1974 STAT DATE: 31-JUL-1991 X STAT: B - REMOVED 4000 PACITY(GAL): 4000 JOURDER ACE: UNDERGROUND JOURGROUND	NK INFORMATION					
VI: TANK DEP CO: N	PACITY(GAL):4000DNTENT:D - VEHICULAR DIESELACE:UNDERGROUND	1:	TANK	DEP CO:	Ν		
APACITY(GAL):4000ONTENT:D - VEHICULAR DIESELLACE:UNDERGROUND		PACITY(GAL): NTENT: ACE:	4000 D - VEHICULAR E UNDERGROUND				

Target Property:	I-95 @ ELLIS ROAI MELBOURNE FL 32			JOB: R1001	2	
		RCRAG	N			
SEARCH ID: 26	DIST/DIR: 0.32 \$	SE ELF	EVATION:	26	MAP ID:	64
NAME: HD SUPPLY PLUM ADDRESS: 2701 W NASA BLW MELBOURNE FL 3 BREVARD CONTACT: MARTY LASKEY SOURCE: EPA	32904		REV: ID1: ID2: STATUS: PHONE:	4/1/08 FLR000104208 VGN 7703845666		
<u>SITE INFORMATION</u> CONTACT INFORMATION:	RON SMITH 2701 W NASA BL MELBOURNE FL					
PHONE:	3217245880					
UNIVERSE INFORMATION: NAIC INFORMATION						
ENFORCEMENT INFORMATIO	<u>ON:</u>					
VIOLATION INFORMATION:						

Target Property:	I-95 @ ELLIS MELBOURNE			JOB: R100)12	
]	RCRANLR			
SEARCH ID: 84	DIST/DIR:	0.32 SE	ELEVATION:	26	MAP ID:	64
NAME: HD SUPPLY ELEC ADDRESS: 2701 W NASA BLV MELBOURNE FL 3 BREVARD CONTACT: SOURCE: EPA		HG3012	REV: ID1: ID2: STATUS: PHONE:	3/10/11 FLR00010420 NLR	8	
CONTACT INFORMATION:						
	MARTY I 770852907 MARTY.L		LY.COM			
UNIVERSE INFORMATION:						
GOVERNMENT PERFORMANC GPRA CA BASELINE UNIVERSI		CT (GPRA) NO				
GPRA CA 2008:		NO				
SUBJECT TO CORRECTIVE AC SUBJCA: SUBJCA TSD 3004: SUBJCA TSD 3004: SUBJCA TSD DISCRETION: PERMIT WORKLOAD: CLOSURE WORKLOAD: POST CLOSURE	: T-CLOSURE PROG KLOAD:	NO NO NO NO NO NO NO NO	Building Material Dealers			

Target Property:	I-95 @ ELLIS ROAD MELBOURNE FL 32904	J	OB: R1001	12	
		RCRAGN			
SEARCH ID: 15	DIST/DIR: 0.33 SE	ELEVATION:	27	MAP ID:	65
NAME: DENNIS AUTO BC ADDRESS: 6945 SONNY DALI MELBOURNE FL 3 BREVARD CONTACT: SOURCE: EPA	E DR	REV: ID1: ID2: STATUS: PHONE:	3/10/11 FLR000075788 VGN		
SITE INFORMATION					
<u>UNIVERSE TYPE:</u> CEG - CONDITIONALLY EXEM WASTE	PT SMALL QUANTITY GENERATOR	S: GENERATES LESS THAN	100 KG/MONTH	I OF HAZARDO	DUS
<u>SIC INFORMATION:</u> 0011 - DISCONTINUED, CHANG	ED, OR UNKNOWN				
ENFORCEMENT INFORMATIO	<u>ON:</u>				
VIOLATION INFORMATION:					

Target Property:	I-95 @ ELLIS MELBOURNE			JOB: R1001	2	
			RCRANLR			
SEARCH ID: 76	DIST/DIR:	0.33 SE	ELEVATION:	27	MAP ID:	65
NAME: DENNIS AUTO BC ADDRESS: 6945 SONNY DAL MELBOURNE FL 3 BREVARD CONTACT: RICHARD JONES SOURCE: EPA	E DR 32904		REV: ID1: ID2: STATUS: PHONE:	6/6/06 FLR000075788 NLR 3217296331		
<u>SITE INFORMATION</u> CONTACT INFORMATION:	RICHARI 6945 SON MELBOU	D JONES INY DALE DR IRNE FL 32904				
PHONE:	321729	96331				
<u>UNIVERSE INFORMATION:</u> NAIC INFORMATION						
ENFORCEMENT INFORMATION	<u>ON:</u>					
VIOLATION INFORMATION:						

Target Property:	I-95 @ ELLIS MELBOURNE			JOB: R100	12	
			RCRAGN			
SEARCH ID: 47	DIST/DIR:	0.33 SE	ELEVATION:	26	MAP ID:	66
NAME: POLYMER TECHN ADDRESS: 6928 SONNY DALI WEST MELBOURN BREVARD CONTACT: SOURCE: EPA	E DR		REV: ID1: ID2: STATUS PHONE:		3	
CONTACT INFORMATION:	DONALE 32176811	92 92				
UNIVERSE INFORMATION:						
GOVERNMENT PERFORMANC GPRA CA BASELINE UNIVERSI GPRA CA 2008:		CT (GPRA) NO NO				
<i>SUBJECT TO CORRECTIVE AC</i> SUBJCA: SUBJCA TSD 3004: SUBJCA NON TSD: SUBJCA TSD DISCRETION:	TION (SUBJCA)	NO NO NO				
PERMIT WORKLOAD: CLOSURE WORKLOAD: POST CLOSURE WORKLOAD	:					
PERMITTING /CLOSURE/POS CORRECTIVE ACTION WORK GENERATOR STATUS: TRANSPORTER: UNIVERSAL WASTE: RECYCLER: USED OIL: IMPORTER: MIXED WASTE GENERATOR: ONSITE BURNER EXEMPT: FURNACE EXEMPTION: UNDERGROUND INJECTION:	KLOAD:	GRESS: NO LQG NO NO NO NO NO NO NO NO				
NAIC 1: NAIC 2: NAIC 3: NAIC 4:		Other	Scientific and Technical Co	onsulting Services		

Target Property:I-95 @ ELLIS ROADMELBOURNE FL 32904	JOB	R10012	
F	RCRANLR		
SEARCH ID: 103 DIST/DIR: 0.33 SE	ELEVATION: 26	MAP ID:	66
NAME: QUEST ENVIRONMENTAL PRODUCTS INC ADDRESS: 6928 SONNY DALE DR WEST MELBOURNE FL 32904 BREVARD CONTACT: SOURCE: EPA	REV: 3/ ID1: FI ID2: STATUS: STATUS: NI PHONE: NI	10/11 R000050542 LR	
SITE INFORMATION			
UNIVERSE INFORMATION:			
NAIC INFORMATION			
325991 - CUSTOM COMPOUNDING OF PURCHASED RESINS			
ENFORCEMENT INFORMATION:			
VIOLATION INFORMATION:			
HOLATION INFORMATION:			

Target Property:	I-95 @ ELLIS MELBOURNE			JOB: R1001	2	
]	RCRANLR			
SEARCH ID: 101	DIST/DIR:	0.33 SE	ELEVATION:	26	MAP ID:	66
NAME: POLYMER TECHN ADDRESS: 6928 SONNY DAL WEST MELBOUR BREVARD CONTACT: SOURCE: EPA	E DR		REV: ID1: ID2: STATUS: PHONE:	3/10/11 FLR000144998 NLR		
<u>SITE INFORMATION</u> CONTACT INFORMATION:		J ISOLDI NY DALE DR UN ELBOURNE FL 32				
PHONE:	321768	1192				
UNIVERSE INFORMATION:						
SUBJECT TO CORRECTIVE AC SUBJCA: SUBJCA TSD 3004: SUBJCA TSD 3004: SUBJCA NON TSD: SIGNIFICANT NON-COMPLIA BEGINNING OF THE YEAR SM PERMIT WORKLOAD: CLOSURE WORKLOAD: POST CLOSURE WORKLOAD POST CLOSURE WORKLOAD POST CLOSURE WORKLOAD PERMITTING /CLOSURE/POS CORRECTIVE ACTION WORF GENERATOR STATUS: INSTITUTIONAL CONTROL: HUMAN EXPOSURE: GW CONTROLS: LAND TYPE: NAIC INFORMATION 54169 - OTHER SCIENTIFIC ANI ENFORCEMENT INFORMATION	NCE(SNC): IC: : T-CLOSURE PROG KLOAD: D TECHNICAL CON	N - NO N P				
VIOLATION INFORMATION:						
HAZARDOUS WASTE INFORM	<u>IATION:</u>					
D001 - Ignitable waste D002 - Corrosive waste D004 - Arsenic D005 - Barium D006 - Cadmium D007 - Chromium D010 - Selenium D011 - Silver D035 - Methyl ethyl ketone F003 - The following spent non-hal cyclohexanone, and methanol; all s solvent mixtures/blends containing,	pent solvent mixtures	blends containing,	before use, only the above s n-halogenated solvents, and a	pent non- halogenated	solvents; and a r more (by volu	ill spent

ME: POLYMER TECHNICS LLC REV: 3/10/11 DRESS: 6928 SONNY DALE DR ID1: FLR000144998 WEST MELBOURNE FL 32904 ID2: BREVARD STATUS: NLR DNTACT: PHONE: PHONE: DOWNER Status Sta	EARCH ID: 101 DIST/DIR: 0.33 SE ELEVATION: 26 MAP ID: 66 MME: POLYMER TECHNICS LLC REV: 3/10/11 DDRESS: 6928 SONNY DALE DR ID1: FLR000144998 WEST MELBOURNE FL 32904 ID2: BREVARD STATUS: NLR DNTACT: PHONE: PHONE: DURCE: EPA more of those solvents listed in F001, F002, F004, and F005; and still bottoms from the recovery of these spent solvents and spent solvent mixtures. 05 - The following spent non-halogenated solvents: toluene, methyl ethyl ketone, carbon disulfide, isobutanol, pyridine, benzene, 2-ethoxyethanol, and intropropane; all spent solvent mixtures/blends containing, before use, a total of ten percent or more (by volume) of one or more of the above n-halogenated solvents listed in F001, F002, or F004; and still bottoms from the recovery of these spent solvents and spent solvent survers. 07 - 2-Propenamide (OR) Acrylamide 07 - 2-Propenamide (OR) Acrylamide	EARCH ID: 101 DIST/DIR: 0.33 SE ELEVATION: 26 MAP ID: 66 AME: POLYMER TECHNICS LLC REV: 3/10/11 DIRESS: 6928 SONNY DALE DR ID1: FLR000144998 WEST MELBOURNE FL 32904 ID2: BREVARD STATUS: NLR ONTACT: DURCE: EPA EPA Status: NLR more of those solvents listed in F001, F002, F004, and F005; and still bottoms from the recovery of these spent solvents and spent solvent mixtures. 05 - The following spent non-halogenated solvents: toluene, methyl ethyl ketone, carbon disulfide, isobutanol, pyridine, benzene, 2-ethoxyethanol, and nitropropane; all spent solvent mixtures/blends containing, before use, a total of ten percent or more (by volume) of one or more of the above n-halogenated solvents bisted in F001, F002, or F004; and still bottoms from the recovery of these spent solvents and spent solvent mixtures. 07 - 2-Propenamide (OR) Acrylamide			MELBOURNE	11 52704				
ME: POLYMER TECHNICS LLC REV: 3/10/11 DRESS: 6928 SONNY DALE DR ID1: FLR000144998 WEST MELBOURNE FL 32904 ID2: BREVARD STATUS: NLR DNTACT: PHONE: PHONE: DOWNER Status Sta	AME: POLYMER TECHNICS LLC REV: 3/10/11 DDRESS: 6928 SONNY DALE DR ID1: FLR000144998 WEST MELBOURNE FL 32904 ID2: BREVARD STATUS: NLR DNTACT: PHONE: PHONE: DURCE: EPA more of those solvents listed in F001, F002, F004, and F005; and still bottoms from the recovery of these spent solvents and spent solvent mixtures. 05 - The following spent non-halogenated solvents: toluene, methyl ethyl ketone, carbon disulfide, isobutanol, pyridine, benzene, 2-ethoxyethanol, and intropropane; all spent solvent mixtures/blends containing, before use, a total of ten percent or more (by volume) of one or more of the above na-halogenated solvents listed in F001, F002, or F004; and still bottoms from the recovery of these spent solvents and spent solvent solvent xtures. 07 - 2-Propenamide (OR) Acrylamide	AME: POLYMER TECHNICS LLC REV: 3/10/11 DDRESS: 6928 SONNY DALE DR ID1: FLR000144998 WEST MELBOURNE FL 32904 ID2: BREVARD STATUS: NLR ONTACT: PHONE: PHONE: DURCE: EPA more of those solvents listed in F001, F002, F004, and F005; and still bottoms from the recovery of these spent solvents and spent solvent mixtures. 005 - The following spent non-halogenated solvents: toluene, methyl ethyl ketone, carbon disulfide, isobutanol, pyridine, benzene, 2-ethoxyethanol, and nitropropane; all spent solvent mixtures/blends containing, before use, a total of ten percent or more (by volume) of one or more of the above in-halogenated solvents listed in F001, F002, or F004; and still bottoms from the recovery of these spent solvents and spent solvent solvent ixtures. 007 - 2-Propenamide (OR) Acrylamide					RCRANLR			
DRESS: 6928 SONNY DALE DR WEST MELBOURNE FL 32904 BREVARD ID1: ID2: STATUS: PHONE: FLR000144998 DNTACT: NLR PURCE: EPA nore of those solvents listed in F001, F002, F004, and F005; and still bottoms from the recovery of these spent solvents and spent solvent mixtures. 5 - The following spent non-halogenated solvents: toluene, methyl ethyl ketone, carbon disulfide, isobutanol, pyridine, benzene, 2-ethoxyethanol, and itropropane; all spent solvent mixtures/blends containing, before use, a total of ten percent or more (by volume) of one or more of the above nehalogenated solvents or those solvents listed in F001, F002, or F004; and still bottoms from the recovery of these spent solvents and spent solvent mixtures. 01-halogenated solvents or those solvents listed in F001, F002, or F004; and still bottoms from the recovery of these spent solvents and spent solvent mixtures. 07 - 2-Propenamide (OR) Acrylamide	DRESS: 6928 SONNY DALE DR WEST MELBOURNE FL 32904 ID1: FLR000144998 BREVARD STATUS: NLR DNTACT: PHONE: PHONE: DURCE: EPA EPA more of those solvents listed in F001, F002, F004, and F005; and still bottoms from the recovery of these spent solvents and spent solvent mixtures. 05 - The following spent non-halogenated solvents: toluene, methyl ethyl ketone, carbon disulfide, isobutanol, pyridine, benzene, 2-ethoxyethanol, and nitropropane; all spent solvent mixtures/blends containing, before use, a total of ten percent or more (by volume) of one or more of the above n-halogenated solvents listed in F001, F002, or F004; and still bottoms from the recovery of these spent solvents and spent solvent solvent survers. 07 - 2-Propenamide (OR) Acrylamide	DDRESS: 6928 SONNY DALE DR WEST MELBOURNE FL 32904 BREVARD ID1: ID2: STATUS: PHONE: FLR000144998 ONTACT: STATUS: PHONE: NLR OTTACT: PHONE: PHONE: DURCE: EPA EPA more of those solvents listed in F001, F002, F004, and F005; and still bottoms from the recovery of these spent solvents and spent solvent mixtures. Not an intropropane; all spent solvent mixtures/blends containing, before use, a total of ten percent or more (by volume) of one or more of the above in-halogenated solvents listed in F001, F002, or F004; and still bottoms from the recovery of these spent solvents and spent solvent mixtures. 007 - 2-Propenamide (OR) Acrylamide D07 - 2-Propenamide (OR) Acrylamide	EARCH ID:	101	DIST/DIR:	0.33 SE	ELEVATION:	26	MAP ID:	66
15 - The following spent non-halogenated solvents: toluene, methyl ethyl ketone, carbon disulfide, isobutanol, pyridine, benzene, 2-ethoxyethanol, and itropropane; all spent solvent mixtures/blends containing, before use, a total of ten percent or more (by volume) of one or more of the above n-halogenated solvents or those solvents listed in F001, F002, or F004; and still bottoms from the recovery of these spent solvents and spent solvent stures. 107 - 2-Propenamide (OR) Acrylamide	05 - The following spent non-halogenated solvents: toluene, methyl ethyl ketone, carbon disulfide, isobutanol, pyridine, benzene, 2-ethoxyethanol, and hitropropane; all spent solvent mixtures/blends containing, before use, a total of ten percent or more (by volume) of one or more of the above n-halogenated solvents or those solvents listed in F001, F002, or F004; and still bottoms from the recovery of these spent solvents and spent solvent xtures. 07 - 2-Propenamide (OR) Acrylamide	105 - The following spent non-halogenated solvents: toluene, methyl ethyl ketone, carbon disulfide, isobutanol, pyridine, benzene, 2-ethoxyethanol, and nitropropane; all spent solvent mixtures/blends containing, before use, a total of ten percent or more (by volume) of one or more of the above n-halogenated solvents or those solvents listed in F001, F002, or F004; and still bottoms from the recovery of these spent solvents and spent solvent ixtures. 2007 - 2-Propenamide (OR) Acrylamide	DDRESS: 6928 S WEST BREV ONTACT:	ONNY DALE MELBOURN	E DR		ID1: ID2: STATUS:	FLR00		
			005 - The following nitropropane; all spon-halogenated solve ixtures.	spent non-hale ent solvent mit ents or those se	ogenated solvents: tol xtures/blends contain olvents listed in F001	uene, methyl ethyl ing, before use, a t	l ketone, carbon disulfide, isob otal of ten percent or more (by	utanol, pyri volume) of	dine, benzene, 2-ethoxye one or more of the above	thanol, and e

	-95 @ ELLIS ELBOURNE			JOB: R1001	12	
		F	CRAGN			
SEARCH ID: 3	DIST/DIR:	0.37 SE	ELEVATION:	22	MAP ID:	67
NAME: AERC.COM INC ADDRESS: 4301 WOODLAND PAR WEST MELBOURNE F BREVARD CONTACT: SOURCE: EPA			REV: ID1: ID2: STATUS: PHONE:	3/10/11 FLR000122655 VGN		
CONTACT INFORMATION:	SALVATO 321952151	DRE JIMENEZ 6				
UNIVERSE INFORMATION:						
GOVERNMENT PERFORMANCE AI GPRA CA BASELINE UNIVERSE: GPRA CA 2008:	ND RESULTS AC	CT (GPRA) NO NO				
SUBJECT TO CORRECTIVE ACTION SUBJCA: SUBJCA TSD 3004: SUBJCA TSD 3004: SUBJCA TSD DISCRETION: PERMIT WORKLOAD: CLOSURE WORKLOAD: POST CLOSURE WORKLOAD: POST CLOSURE WORKLOAD: PERMITTING /CLOSURE/POST-CI CORRECTIVE ACTION WORKLO GENERATOR STATUS: TRANSPORTER: UNIVERSAL WASTE: RECYCLER: USED OIL: IMPORTER: MIXED WASTE GENERATOR: ONSITE BURNER EXEMPT: FURNACE EXEMPTION: UNDERGROUND INJECTION:	LOSURE PROG	NO NO NO NO RESS: RESS: NO CEG NO NO NO NO NO NO NO NO NO NO NO NO NO				
NAIC 1: NAIC 2: NAIC 3:		Hazardo	us Waste Treatment and D	isposal		
NAIC 4:						

Target Property:	I-95 @ ELLIS MELBOURNE			JOB: R1001	12	
			RCRANLR			
SEARCH ID: 63	DIST/DIR:	0.37 SE	ELEVATION:	22	MAP ID:	67
NAME: AERC.COM INC ADDRESS: 4301 WOODLAND WEST MELBOURN BREVARD CONTACT: SALVATORE JIMH SOURCE: EPA	IE FL 32904		REV: ID1: ID2: STATUS: PHONE:	6/6/06 FLR000122655 NLR 3219521516		
<u>SITE INFORMATION</u> CONTACT INFORMATION:	4317-J FC	ORE JIMENEZ RTUNE PLACE ELBOURNE FL 32	904			
PHONE:	321952	21516				
UNIVERSE INFORMATION: NAIC INFORMATION						
NAIC INFORMATION						
ENFORCEMENT INFORMATIO	<u>DN:</u>					
VIOLATION INFORMATION:						

Target Property:	I-95 @ ELLIS ROAD MELBOURNE FL 32904		JOB: R1001	2	
		RCRAGN			
SEARCH ID: 43	DIST/DIR: 0.41 SE	ELEVATION:	22	MAP ID:	68
NAME: PAPSCO INC ADDRESS: 700 S JOHN RODE MELBOURNE FL BREVARD CONTACT: SOURCE: EPA		REV: ID1: ID2: STATUS: PHONE:	6/6/06 FLR000046748 SGN		
<u>SITE INFORMATION</u> CONTACT INFORMATION:	DAVID TURNER 700 S JOHN RODES BLVD MELBOURNE FL 32904				
PHONE:	4077232723				
UNIVERSE INFORMATION: NAIC INFORMATION 323119 - OTHER COMMERCIAL	PRINTING				
ENFORCEMENT INFORMATI	ON:				
AGENCY: TYPE:	S - STATE DAT 312 - DEP SHORT FORM C		5/17/2002		
AGENCY: TYPE:	S - STATE DAT 123 - DEP NON-COMPLIA		8/16/2001		
AGENCY: TYPE:	S - STATE DAT 115 - DEP MEETING	E:	2/27/2002		
AGENCY: TYPE:	S - STATE DAT 115 - DEP MEETING	Ξ:	2/27/2002		
AGENCY: TYPE:	S - STATE DAT 123 - DEP NON-COMPLIA		8/16/2001		
AGENCY: TYPE:	S - STATE DAT 125 - DEP WARNING LET		10/12/2001		
AGENCY: TYPE:	S - STATE DAT 125 - DEP WARNING LET		10/12/2001		
AGENCY: TYPE:	S - STATE DAT 312 - DEP SHORT FORM C		5/17/2002		
VIOLATION INFORMATION:					
VIOLATION NUMBER: DETERMINED: CITATION: RESOLVED: TYPE:		ERMINED BY:	S - STATE S - STATE		
VIOLATION NUMBER: DETERMINED: CITATION:			S - STATE S - STATE		
		- (Continued on ne	xt page -	

Target Property:	I-95 @ ELLIS ROAD MELBOURNE FL 32904	Ļ		JOB: R10	0012	
		RCRAGN				
SEARCH ID: 43	DIST/DIR: 0.41 SE	ELEVA	TION:	22	MAP ID:	68
NAME: PAPSCO INC ADDRESS: 700 S JOHN RODE: MELBOURNE FL 3 BREVARD CONTACT: SOURCE: EPA			REV: ID1: ID2: STATUS: PHONE:	6/6/06 FLR0000467 SGN	48	
RESOLVED: TYPE:	12/4/2001 GENERATOR-OTHE	R REQUIREMENTS				
VIOLATION NUMBER: DETERMINED: CITATION: RESOLVED: TYPE:	0004 7/31/2001 40 CFR 265.173 A 12/4/2001 GENERATOR-OTHE	RESPONSIBLE: DETERMINED BY: R REQUIREMENTS		S - STATE S - STATE		
VIOLATION NUMBER: DETERMINED: CITATION: RESOLVED: TYPE:	0005 7/31/2001 40 CFR 262.34 D 12/4/2001 GENERATOR-OTHE	RESPONSIBLE: DETERMINED BY: R REQUIREMENTS		S - STATE S - STATE		
VIOLATION NUMBER: DETERMINED: CITATION: RESOLVED: TYPE:	0006 7/31/2001 40 CFR 268.7 A 1 12/4/2001 GENERATOR-OTHE	RESPONSIBLE: DETERMINED BY: R REQUIREMENTS		S - STATE S - STATE		
VIOLATION NUMBER: DETERMINED: CITATION: RESOLVED: TYPE:	0007 7/31/2001 40 CFR 268.7 A 5 12/4/2001 GENERATOR-OTHE	RESPONSIBLE: DETERMINED BY: R REQUIREMENTS		S - STATE S - STATE		
VIOLATION NUMBER: DETERMINED: CITATION: RESOLVED: TYPE:	0008 8/30/2001 40 CFR 265.31 12/4/2001 GENERATOR-OTHE	RESPONSIBLE: DETERMINED BY: R REQUIREMENTS		S - STATE S - STATE		

	95 @ ELLIS ELBOURNE			JOB:	R1001	2	
]	RCRANLR				
SEARCH ID: 96	DIST/DIR:	0.41 SE	ELEVATION:	22		MAP ID:	68
NAME: PAPSCO INC ADDRESS: 700 S JOHN RODES BL MELBOURNE FL 32904 BREVARD CONTACT: SOURCE: EPA			REV: ID1: ID2: STATUS: PHONE:	3/10/1 FLR00 NLR	1 00046748		
CONTACT INFORMATION:	BRYAN 321723272 BRUSSEI						
UNIVERSE INFORMATION:							
GOVERNMENT PERFORMANCE AN GPRA CA BASELINE UNIVERSE: GPRA CA 2008:	ID RESULTS A	CT (GPRA) NO NO					
SUBJECT TO CORRECTIVE ACTION SUBJCA: SUBJCA TSD 3004: SUBJCA NON TSD: SUBJCA TSD DISCRETION: PERMIT WORKLOAD: CLOSURE WORKLOAD: POST CLOSURE WORKLOAD:	N (SUBJCA)	NO NO NO 					
PERMITTING /CLOSURE/POST-CL CORRECTIVE ACTION WORKLOA GENERATOR STATUS: TRANSPORTER: UNIVERSAL WASTE: RECYCLER: USED OIL: IMPORTER: MIXED WASTE GENERATOR: ONSITE BURNER EXEMPT: FURNACE EXEMPTION: UNDERGROUND INJECTION:		RESS: NO NO NO NO					
NAIC 1: NAIC 2: NAIC 3: NAIC 4:		Comn Comn	nercial Flexographic Printing nercial Flexographic Printing				

			SPILLS			
SEARCH ID: 133	DIST/DIR:	0.41 NE	ELEVATION:	26	MAP ID:	69
NAME: WARREN and SONS I ADDRESS: 2890 HARPER RD MELBOURNE FL 329 BREVARD CONTACT: WARREN MILES SOURCE: FL DEP			REV: ID1: ID2: STATUS: PHONE:	4/4/11 058628430 8628430.00 CLOSED		
SITE INFORMATION						
OPERATOR: NAME UPDATED: ADDR UPDATED: BAD ADDR INDICATOR:	WARREN (11/05/1996 Y	(BUD) MILES				
CLEAN UP STATUS: CLEANUP STATUS DATE: RANK:	ENTD - EL 04/27/2005 12937	IGIBLE - NO TAS	K LEVEL DATA			
RP ID: RP ROLE: RP BEGIN: NAME:	2890 HARF	PLUMBING	5			
PHONE:	(305)724-13	372				
DISCHARGE INFORMATION CLEANUP REQUIRED: WORK STATUS: INFO SOURCE: OTHER SOURCE: SITE MANAGER: MANAGER END DATE: TANK OFFICE:	INACTIVE	UP REQUIRED ARGE NOTIFICA	ΠΟΝ			
CLEANUP REQUIRED: WORK STATUS: INFO SOURCE: OTHER SOURCE: SITE MANAGER: MANAGER END DATE:	INACTIVE	-	ΓΙΟΝ			
CLEANUP REQUIRED: WORK STATUS: INFO SOURCE: OTHER SOURCE: SITE MANAGER: MANAGER END DATE: TANK OFFICE:	INACTIVE	-	TION CLEANUP RESP: PAYMENT DATE:	-		
CLEANUP REQUIRED: WORK STATUS: INFO SOURCE: OTHER SOURCE: SITE MANAGER: MANAGER END DATE: TANK OFFICE: <u>SA</u> ID NUMBER: COMPLETION DATE:	INACTIVE	-	CLEANUP RESP:	-		
CLEANUP REQUIRED: WORK STATUS: INFO SOURCE: OTHER SOURCE: SITE MANAGER: MANAGER END DATE: TANK OFFICE: <u>SA</u> ID NUMBER: COMPLETION DATE: ACTUAL COST:	INACTIVE	-	CLEANUP RESP:	-		
CLEANUP REQUIRED: WORK STATUS: INFO SOURCE: OTHER SOURCE: SITE MANAGER: MANAGER END DATE: TANK OFFICE: <u>SA</u> ID NUMBER: COMPLETION DATE: ACTUAL COST: <u>SRC</u> ACTION TYPE: REVIEW DATE: STATUS EFFECTIVE DATE:	INACTIVE	-	CLEANUP RESP: PAYMENT DATE: SUBMIT DATE:	-		
CLEANUP REQUIRED: WORK STATUS: INFO SOURCE: OTHER SOURCE: SITE MANAGER: MANAGER END DATE: TANK OFFICE: <u>SA</u> ID NUMBER: COMPLETION DATE: ACTUAL COST: <u>SRC</u> ACTION TYPE: REVIEW DATE: STATUS EFFECTIVE DATE: COMPLETION STATUS:	INACTIVE	-	CLEANUP RESP: PAYMENT DATE: SUBMIT DATE:	-		
CLEANUP REQUIRED: WORK STATUS: INFO SOURCE: OTHER SOURCE: SITE MANAGER: MANAGER END DATE: TANK OFFICE: SA ID NUMBER: COMPLETION DATE: ACTUAL COST: SRC ACTION TYPE: REVIEW DATE: STATUS EFFECTIVE DATE: COMPLETION STATUS: RAP TASK ID NUMBER: LAST ORDER APPROVED:	INACTIVE	-	CLEANUP RESP: PAYMENT DATE: SUBMIT DATE: ISSUE DATE: CLEANUP RESP: ACTUAL COMPLETION	-		
CLEANUP REQUIRED: WORK STATUS: INFO SOURCE: OTHER SOURCE: SITE MANAGER: MANAGER END DATE: TANK OFFICE: SA ID NUMBER: COMPLETION DATE: ACTUAL COST: SRC ACTION TYPE: REVIEW DATE: STATUS EFFECTIVE DATE: COMPLETION STATUS: RAP TASK ID NUMBER: LAST ORDER APPROVED: PAYMENT DATE:	INACTIVE	-	CLEANUP RESP: PAYMENT DATE: SUBMIT DATE: ISSUE DATE: CLEANUP RESP: ACTUAL COMPLETION	- - -		

Target Property:	I-95 @ ELLIS ROAD MELBOURNE FL 32904		JOB: R100)12	
		SPILLS			
SEARCH ID: 133	DIST/DIR: 0.41 NE	ELEVATION:	26	MAP ID:	69
NAME: WARREN and SON ADDRESS: 2890 HARPER RD MELBOURNE FL 3 BREVARD CONTACT: WARREN MILES SOURCE: FL DEP	IS PLUMBING INC 32904	REV: ID1: ID2: STATUS: PHONE:	4/4/11 058628430 8628430.00 CLOSED		
D NUMBER: DRAL DATE:		CLEANUP RESP: WRITTEN DATE:	-		
FREE PROD REMOVAL: FONNAGE REMOVED: DTHER TREATMENT:		SOIL REMOVAL: TREATMENT:			
COMPLETION DATE: ACTUAL COST: SR ALTERNATE PROCEDURE SR ALTERNATE PROCEDURE SR ALTERNATE PROCEDURE SR ALTERNATE PROCEDURE	E STATUS: E STATUS DATE:	PAYMENT DATE:			

		LUST			
SEARCH ID: 160 D	ST/DIR: 0.41 N	ELEVATION:	26	MAP ID:	69
NAME: WARREN and SONS PLUI ADDRESS: 2890 HARPER RD MELBOURNE FL 32904 BREVARD CONTACT: SOURCE: FL DEP	MBING INC	REV: ID1: ID2: STATUS: PHONE:	4/4/11 058628430 8628430.00 FACILITY CLO (305) 724-1372	SED	
SITE INFORMATION					
OPERATOR: NAME UPDATED: ADDR UPDATED: BAD ADDR INDICATOR:	WARREN (BUD) N 11/05/1996 Y	MILES			
RP ID: RP ROLE: RP BEGIN: NAME:	2623 FACILITY OWNE 11/14/1986 WARREN PLUME 2890 HARPER RD MELBOURNE FL	ING			
PHONE:	(305)724-1372				
DISCHARGE INFORMATION					
DISCHARGE DATE: COMBINED: SCORE: SCORE DATE: CLEANUP REQUIRED: WORK STATUS: DISCHARGE CLEANUP STATUS: INFO SOURCE: OTHER SOURCE: SITE MANAGER: MANAGER END DATE: TANK OFFICE:	09/12/1991 6 08/07/2002 R - CLEANUP REG INACTIVE ENTD - ELIGIBLE D - DISCHARGE N	- NO TASK LEVEL DATA			
UST INFORMATION					
TOTAL NUMBER OF TANKS: FACILITY TYPE: DEP CO:	l C - FUEL USER/N N	ON-RETAIL			
TANK INFORMATION					
TANK ID: TVI: INSTALLED:	1 TANK 01-AUG-1985	STATUS: DEP CO: STAT DATE:	CLOSED N 30-JUN-1991		
TK STAT: CAPACITY(GAL): CONTENT: PLACE: TYPE:	B - REMOVED 2000 D - VEHICULAR I UNDERGROUND C - FUEL USER/N				

	I-95 @ ELLIS ROAD MELBOURNE FL 32904		JOB: R1001	2	
		RCRAGN			
SEARCH ID: 36	DIST/DIR: 0.42 NE	ELEVATION:	27	MAP ID:	70
NAME: MELBOURNE, CITY ADDRESS: 2901 HARPER RD MELBOURNE FL 32 BREVARD CONTACT: TOM LONG SOURCE: EPA		REV: ID1: ID2: STATUS: PHONE:	3/11/02 FLD982085581 VGN 4077226034		
<u>SITE INFORMATION</u>					
CONTACT INFORMATION:	TOM LONG PARTS MGR 2901 HARPER RD MELBOURNE FL 329040				
PHONE:	4077226034				
UNIVERSE NAME:					
VGN: GENERATES LESS THAN 1	00 KG/MONTH OF HAZARDOUS W	ASTE			
SIC INFORMATION:					
0011 - DISCONTINUED, CHANGE	ED, OR UNKNOWN				
ENFORCEMENT INFORMATIO	N:				
	<u></u>				
VIOLATION INFORMATION:					

RCRAGN EARCH ID: 35 DIST/DIR: 0.42 NE ELEVATION: 27 MAP ID: 70 AME: MELBOURNE FLEET MGANT, CITY OF MILLIOURNE 10, 3204 KEV: 3/10/11 ID: ELEVOS 3/10/11 ID: ELEVOS OTACE: FFA HIONE: VGN ID: ELEVATION: TELEVARID HIONE: VGN ID: ELEVATION: OTACE: FFA HIONE: VGN CONDITIONALLY EXEMPT SMALL QUANTITY GENERATORS: GENERATES LESS THAN 100 KG.MONTH OF HAZARDOUS ATT CINCOMMATION: 11 - DISCONTINUED, CHANGED, OF UNKNOWN 11 - DISCONTINUED, CHANGED, OF UNKNOWN NOTACEMENT INFORMATION:	Target Property:	I-95 @ ELLIS ROAD MELBOURNE FL 32904		JOB: R1001	2	
AME: MELBOURNE FLEET MGMNT, CITY OF REV: 3/10/11 DDRESS: 2901 HARPER RD ID1: FLR000054908 MELBOURNE FL 32904 ID2: BREVARD STATUS: VGN ONTACT: PHONE: OURCE: EPA TE INFORMATION NIVERSE TYPE: EG - CONDITIONALLY EXEMPT SMALL QUANTITY GENERATORS: GENERATES LESS THAN 100 KG/MONTH OF HAZARDOUS 'ASTE CINFORMATION: 011 - DISCONTINUED, CHANGED, OR UNKNOWN 011 - DISCONTINUED, CHANGED, OR UNKNOWN NIFORCEMENT INFORMATION:			RCRAGN			
DDRESS: 2901 HARPER RD MELBOURNE FL 32904 BREVARD ID1: STATUS: FLR000054908 ID2: STATUS: ONTACT: BREVARD STATUS: VGN OURCE: EPA PHONE: EVAND EVAND TE INFORMATION NIVERSE TYPE: EG - CONDITIONALLY EXEMPT SMALL QUANTITY GENERATORS: GENERATES LESS THAN 100 KG/MONTH OF HAZARDOUS ASTE CINFORMATION: 11 - DISCONTINUED, CHANGED, OR UNKNOWN NINKNOWN NORD, CHANGED, OR UNKNOWN NINKNOWN NFORCEMENT INFORMATION:	EARCH ID: 35	DIST/DIR: 0.42 NE	ELEVATION:	27	MAP ID:	70
NIVERSE TYPE: EG - CONDITIONALLY EXEMPT SMALL QUANTITY GENERATORS: GENERATES LESS THAN 100 KG/MONTH OF HAZARDOUS ASTE 11 - DISCONTINUED, CHANGED, OR UNKNOWN 11 - DISCONTINUED, CHANGED, OR UNKNOWN NFORCEMENT INFORMATION:	DDRESS: 2901 HARPER RD MELBOURNE FL 3 BREVARD ONTACT:		ID1: ID2: STATUS:	FLR000054908		
EG - CONDITIONALLY EXEMPT SMALL QUANTITY GENERATORS: GENERATES LESS THAN 100 KG/MONTH OF HAZARDOUS ASTE 11 - DISCONTINUED, CHANGED, OR UNKNOWN 11 - DISCONTINUED, CHANGED, OR UNKNOWN NFORCEMENT INFORMATION:	<u>TE INFORMATION</u>					
ASTE IC INFORMATION:)11 - DISCONTINUED, CHANGED, OR UNKNOWN)11 - DISCONTINUED, CHANGED, OR UNKNOWN NFORCEMENT INFORMATION:	<u>NIVERSE TYPE:</u>					
)11 - DISCONTINUED, CHANGED, OR UNKNOWN)11 - DISCONTINUED, CHANGED, OR UNKNOWN NFORCEMENT INFORMATION:	EG - CONDITIONALLY EXEM ⁄ASTE	PT SMALL QUANTITY GENERATO	DRS: GENERATES LESS THA	N 100 KG/MONTH	OF HAZARD	OUS
)11 - DISCONTINUED, CHANGED, OR UNKNOWN)11 - DISCONTINUED, CHANGED, OR UNKNOWN NFORCEMENT INFORMATION:	C INFORMATION:					
NFORCEMENT INFORMATION:	011 - DISCONTINUED, CHANG	ED, OR UNKNOWN				
)11 - DISCONTINUED, CHANG	ED, OR UNKNOWN				
	NFORCEMENT INFORMATIO	<u>ON:</u>				
	IOLATION INFORMATION:					

Target Property:	I-95 @ ELLIS ROAD MELBOURNE FL 32904		JOB: R1001	2	
	R	CRANLR			
SEARCH ID: 92	DIST/DIR: 0.42 NE	ELEVATION:	27	MAP ID:	70
NAME: MELBOURNE, CIT ADDRESS: 2901 HARPER RD MELBOURNE FL 3 BREVARD CONTACT: SOURCE: EPA		REV: ID1: ID2: STATUS: PHONE:	3/10/11 FLD982085581 NLR		
<u>SITE INFORMATION</u> CONTACT INFORMATION:	TOM LONG 2901 HARPER RD MELBOURNE FL 329040				
PHONE:	4077226034				
<u>UNIVERSE INFORMATION:</u> <u>NAIC INFORMATION</u>					
ENFORCEMENT INFORMATIC	<u>DN:</u>				
VIOLATION INFORMATION:					

Target Property:	I-95 @ ELLIS ROAD MELBOURNE FL 32904		JOB: R1001	2	
	R	CRANLR			
SEARCH ID: 91	DIST/DIR: 0.42 NE	ELEVATION:	27	MAP ID:	70
NAME: MELBOURNE FLE ADDRESS: 2901 HARPER RD MELBOURNE FL 3 BREVARD CONTACT: GREG SCHMIDT SOURCE: EPA	ET MGMNT, CITY OF 2904	REV: ID1: ID2: STATUS: PHONE:	6/6/06 FLR000054908 NLR 99999999999		
<u>SITE INFORMATION</u> CONTACT INFORMATION:	GREG SCHMIDT 2901A HARPER RD MELBOURNE FL 32904				
PHONE:	9999999999				
<u>UNIVERSE INFORMATION:</u> NAIC INFORMATION					
ENFORCEMENT INFORMATIO	DN:				
VIOLATION INFORMATION:					

	I-95 @ ELLIS ROAD IELBOURNE FL 32904		JOB: R100	12	
	F	RCRANLR			
SEARCH ID: 90	DIST/DIR: 0.42 NW	ELEVATION:	24	MAP ID:	71
NAME: M C TEST SERVICES ADDRESS: 200 E DE MELBOURNE FL 329 BREVARD CONTACT: SOURCE: EPA	04	REV: ID1: ID2: STATUS: PHONE:	3/10/11 FLD982086746 NLR		
<u>SITE INFORMATION</u> CONTACT INFORMATION:	RICK ROZALSKY 200 E DE A MELBOURNE FL 329040				
PHONE:	4077680041				
<u>UNIVERSE INFORMATION:</u> NAIC INFORMATION					
ENFORCEMENT INFORMATION	<u>.</u>				

Target Property:	I-95 @ ELLIS ROAD MELBOURNE FL 32904		JOB: R1001	2	
	Ι	RCRAGN			
SEARCH ID: 58	DIST/DIR: 0.42 NW	ELEVATION:	24	MAP ID:	71
NAME: TYCO-MELBOURD ADDRESS: 200 EAST DR MELBOURNE FL 3 BREVARD CONTACT: TIMOTHY N SCOT SOURCE: EPA	32904	REV: ID1: ID2: STATUS: PHONE:	2/14/05 FLD984212027 SGN 3213088838 883	1	
<u>SITE INFORMATION</u>					
CONTACT INFORMATION:	TIM SCOTT 600-C JOHN RODES BLVD MELBOURNE FL 329350				
PHONE:	4072547320				
UNIVERSE INFORMATION:					
SNC: BOYSNC: GPRA PERMIT: GPRA POSTCLOSURE: GPRA CA: GPRA CME: PERM PROG:	N - NO N - NO N - NO N - NO N - NO N - NO				
SUBJCA NON TSD: CA WRKLD: GEN STATUS: WASTE	N - NO N - NO SQG - SMALL QUANTITY C	ENERATOR: GENERATE	S 100 - 1000 KG/MC)NTH OF HAZ	CARDOUS
PREM WRKLD: CLOSURE WRKLD: P C WRKLD: SUBJCA: SUBJCA TSD 3004:	 N - NO N - NO				
NAIC INFORMATION					
334417 - ELECTRONIC CONNEC	TOR MANUFACTURING				
ENFORCEMENT INFORMATION	<u>ON:</u>				
VIOLATION INFORMATION:	A TION.				
HAZARDOUS WASTE INFORM Ignitable waste	MATION:				

Target Property:	I-95 @ ELLIS ROAD MELBOURNE FL 32904		JOB: F	R10012	
	F	RCRANLR			
SEARCH ID: 110	DIST/DIR: 0.42 NW	ELEVATION:	24	MAP ID:	71
NAME: TYCO MELBOURNI ADDRESS: 200 EAST DR MELBOURNE FL 32 BREVARD CONTACT: SOURCE: EPA		REV: ID1: ID2: STATUS: PHONE:	3/10/11 FLD9842 NLR	12027	
<u>SITE INFORMATION</u> CONTACT INFORMATION: PHONE:	TIM SCOTT 600-C JOHN RODES BLVD MELBOURNE FL 329350 4072547320				
UNIVERSE INFORMATION: NAIC INFORMATION 334417 - ELECTRONIC CONNECT ENFORCEMENT INFORMATIO	OR MANUFACTURING				
VIOLATION INFORMATION: HAZARDOUS WASTE INFORM	ATION:				
Ignitable waste					

Target Property:	I-95 @ ELLIS MELBOURNE				JOB: R	10012	
			ERNS				
SEARCH ID: 120	DIST/DIR:	0.43 SE	ELEVA	ATION:	26	MAP ID:	72
NAME: PRINTED CIRCUIT ADDRESS: 6915 VICKY CIR MELBOURNE FL 32 BREVARD CONTACT: SOURCE: EPA				REV: ID1: ID2: STATUS: PHONE:	5/22/94 373156 FIXED FA	CILITY	
SPILL INFORMATION DATE OF SPILL:	5/22/94	TIME OF S	PILL: 0655				
PRODUCT RELEASED (1): QUANTITY (1): UNITS (1):	SULFURIC ACIE 100 GAL)					
PRODUCT RELEASED (2): QUANTITY (2): UNITS (2):	NITRIC ACID 10 GAL						
PRODUCT RELEASED (3): QUANTITY (3): UNITS (3):	HYDROCHLORI 15 GAL	C ACID					
MEDIUM/MEDIA AFFECTED AIR: LAND: WATER: WATERBODY AFFECTED BY F	NO YES NO RELEASE:	FIXED FAC OTHER:	ATER: NO ELLITY: NO NO ROUND FACILI	ITY			
<u>CAUSE OF RELEASE</u> DUMPING: NATURAL PHENOMENON: OTHER CAUSE: UNKNOWN:	NO NO NO NO	EQUIPMEN OPERATOI TRANSP. A			NO NO NO		
RELEASE DETECTION: FIRE (TE CITIZENS WEF		FROM AN ARE	EA .25 MILE	S X 4 MILES D	OWNWIND/UNKN	OWN
DISCHARGER INFORMATION DISCHARGER ID: TYPE OF DISCHARGER: NAME OF DISCHARGER: ADDRESS:	373156 PRIVATE ENTEI PRINTED CIRCU 6915 VICKY CIR MELBORNE FL	JIT	DUN a	and BRADS	TREET :		

ADDRESS: 6915 VIC	O CIRCUITS TECHOLOGIES KIE CIR ELBOURNE FL 32904	0.43 SE	ELEVATION:	26 9/22/05	MAP ID:	72
ADDRESS: 6915 VIC WEST MI BREVAR CONTACT: KEITH M	KIE CIR ELBOURNE FL 32904		REV:	0/22/05		
			ID1: ID2: STATUS: PHONE:	FLD982149122		
SITE INFORMATION						
CONTACT INFORMA	6915 VIC	MILLIGAN XKIE CIRCLE JRNE FL 329040				
PHONE:	40767644	144				
UNIVERSE INFORMA	TION:					
SNC: BOYSNC: GPRA PERMIT: GPRA POSTCLOSURI GPRA CA: GPRA CME: PERM PROG:	N - NO N - NO N - NO N - NO N - NO N - NO 					
PREM WRKLD: CLOSURE WRKLD: P C WRKLD: SUBJCA: SUBJCA TSD 3004:	 N - NO N - NO					
SUBJCA NON TSD: CA WRKLD: GEN STATUS:	N - NO N - NO SQG					
NAIC INFORMATION						
ENFORCEMENT INFO	DRMATION:					
AGENCY: TYPE:	S - STAT 123 - DE	'E DATE P NON-COMPLIAN		7/24/1995		
VIOLATION INFORM	ATION:					
VIOLATION NUMBEF DETERMINED: CITATION: RESOLVED: TYPE:	5/5/1995 262.11 1/17/1996	DETE	ONSIBLE: RMINED BY: R REQUIREMENTS	S - STATE S - STATE		

Target Property:	I-95 @ ELLIS ROAI MELBOURNE FL 32		JOB:	R10012	
		RCRANLR			
SEARCH ID: 85	DIST/DIR: 0.43	SE ELEVAT	ION: 26	MAP ID:	72
NAME: HETRA COMPUTER ADDRESS: 6915 VICKIE CIR MELBOURNE FL 32 BREVARD CONTACT: RONALD MURDAU SOURCE: EPA		I I S	EV: 6/6/06 D1: FLD98 D2: TATUS: NLR HONE: 30572:	31019250	
<u>SITE INFORMATION</u> CONTACT INFORMATION:	RONALD MURI 6915 VICKY CIR WEST MELBOUI	CLE			
PHONE:	3057257919				
UNIVERSE INFORMATION: NAIC INFORMATION					
ENFORCEMENT INFORMATIO AGENCY:	<u>N:</u> S - STATE	DATE:	6/23/1988		
TYPE:	125 - DEP WARN	IING LETTER			
AGENCY: TYPE:	S - STATE 315 - DEP CONSI	DATE: ENT ORDER	5/14/1990		
AGENCY: TYPE:	S - STATE 315 - DEP CONSI	DATE: ENT ORDER	5/14/1990		
AGENCY: TYPE:	S - STATE 125 - DEP WARN	DATE: IING LETTER	11/27/1989)	
AGENCY: TYPE:	S - STATE 125 - DEP WARN		11/27/1989)	
AGENCY: TYPE:	S - STATE 125 - DEP WARN	DATE: IING LETTER	6/23/1988		
VIOLATION INFORMATION:					
VIOLATION NUMBER: DETERMINED: CITATION:	0001 5/17/1988	RESPONSIBLE: DETERMINED BY:	S - STATE S - STATE		
RESOLVED: TYPE:	7/5/1988 GENERATOR-GI	ENERAL REQUIREMENTS			
VIOLATION NUMBER: DETERMINED: CITATION:	0002 10/26/1989	RESPONSIBLE: DETERMINED BY:	S - STATE S - STATE		
RESOLVED: TYPE:	10/27/1989 GENERATOR-LA	AND BAN REQUIREMENTS			
VIOLATION NUMBER: DETERMINED: CITATION:	0003 10/26/1989	RESPONSIBLE: DETERMINED BY:	S - STATE S - STATE		
RESOLVED:	7/2/1990		<i>c</i> .		
			- Continue	d on next page -	

Targ	et Pr	operty:	I-95 @ ELLIS MELBOURNE	ROAD FL 32904			JOB: R1001	2	
					RCRANLR				
SEARCH	ID:	85	DIST/DIR:	0.43 SE	ELEVA	TION:	26	MAP ID:	72
NAME: ADDRESS: CONTACT: SOURCE:	6915 V MELE BREV	/ICKIE CIR OURNE FL (ARD		ATIONS INC		REV: ID1: ID2: STATUS: PHONE:	6/6/06 FLD981019250 NLR 3057257919		
TYPE:			GENERA	TOR-GENERAL	REQUIREMENT:	S			

Target Property:	I-95 @ ELLIS MELBOURNE			JOB: R100	12			
RCRAGN								
SEARCH ID: 23	DIST/DIR:	0.43 SE	ELEVATION:	26	MAP ID:	72		
NAME: HAMMOND KITCI ADDRESS: 6915 VICKIE CIR MELBOURNE FL 3 BREVARD CONTACT: SOURCE: EPA	HEN and BATH INC 32904		REV: ID1: ID2: STATUS: PHONE:	3/10/11 FLD981019250 VGN				
CONTACT INFORMATION:	321956710) STANTON)8)N HAMMONDKII	CHEN.COM					
UNIVERSE INFORMATION:								
GOVERNMENT PERFORMANC GPRA CA BASELINE UNIVERSI GPRA CA 2008:		CT (GPRA) NO NO						
SUBJECT TO CORRECTIVE AC	TION (SUBJCA)							
SUBJCA: SUBJCA TSD 3004:		NO NO						
SUBJCA NON TSD:		NO						
SUBJCA TSD DISCRETION:		NO						
PERMIT WORKLOAD:								
CLOSURE WORKLOAD:								
POST CLOSURE WORKLOAD	:							
PERMITTING /CLOSURE/POS'	T-CLOSURE PROG	RESS:						
CORRECTIVE ACTION WORK		NO						
GENERATOR STATUS:		CEG						
TRANSPORTER: UNIVERSAL WASTE:		NO NO						
RECYCLER:		NO						
USED OIL:		NO						
IMPORTER:		NO						
MIXED WASTE GENERATOR:		NO						
ONSITE BURNER EXEMPT:		NO						
FURNACE EXEMPTION: UNDERGROUND INJECTION:		NO NO						
NAIC 1: NAIC 2: NAIC 3:			er Miscellaneous Waste Ma	anagement Services				
NAIC 4:								

Target Property:	I-95 @ ELLIS ROAD MELBOURNE FL 3290	4	JOB: R10012	
		RCRANLR		
SEARCH ID: 102	DIST/DIR: 0.43 SE	ELEVATION:	26	MAP ID: 72
NAME: PRINTED CIRCUIT ADDRESS: 6915 VICKIE CIR WEST MELBOURN BREVARD CONTACT: SOURCE: EPA	TS TECHNOLOGIES IE FL 32904	REV: ID1: ID2: STATUS: PHONE:	3/10/11 FLD982149122 NLR	
<u>SITE INFORMATION</u> CONTACT INFORMATION:	KEITH MILLIGAN 6915 VICKIE CIRCI MELBOURNE FL 3			
PHONE:	4076764444			
<u>UNIVERSE INFORMATION:</u> NAIC INFORMATION				
ENFORCEMENT INFORMATIC	<u>DN:</u>			
AGENCY: TYPE:	S - STATE 123 - DEP NON-CO	DATE: MPLIANCE LETTER	7/24/1995	
AGENCY: TYPE:	S - STATE 123 - DEP NON-CO	DATE: MPLIANCE LETTER	7/24/1995	
VIOLATION INFORMATION:				
VIOLATION NUMBER: DETERMINED; CITATION: RESOLVED: TYPE:	0001 5/5/1995 262.11 1/17/1996 GENERATOR-OTH	RESPONSIBLE: DETERMINED BY: ER REQUIREMENTS	S - STATE S - STATE	

Target Property:	I-95 @ ELLIS MELBOURNE			JOB:	R10012	
			RCRANLR			
SEARCH ID: 81	DIST/DIR:	0.44 SE	ELEVATION	: 26	MAP ID:	73
NAME: FREDS AUTO BOI ADDRESS: 6945 VICKY CIR WEST MELBOURI BREVARD CONTACT: SOURCE: EPA			REV: ID1: ID2: STATU PHONI	S: NLR	1 00021006	
<u>SITE INFORMATION</u> CONTACT INFORMATION:	FRED CF 6945 VIC WEST MI	AMER KY CIRCLE ELBOURNE FL	329040			
PHONE:	407725	57450				
UNIVERSE INFORMATION:						
NAIC INFORMATION						
ENFORCEMENT INFORMATION	<u>ON:</u>					
VIOLATION INFORMATION:						

Target Property:	I-95 @ ELLIS ROAD MELBOURNE FL 32904	•	JOB: R10	0012	
	R	RCRAGN			
SEARCH ID: 13	DIST/DIR: 0.44 SE	ELEVATION:	26	MAP ID:	73
NAME: CRAFTMASTER A ADDRESS: 6933 VICKIE CIR WEST MELBOURI BREVARD CONTACT: SOURCE: EPA	AUTOBODY OF WEST MELBOURNE NE FL 32904	REV: ID1: ID2: STATUS: PHONE:	3/10/11 FLR0000490 SGN	592	
<u>SITE INFORMATION</u> CONTACT INFORMATION:	FRED S_CARMER 6933 VICKIE CIRCLE WEST MELBOURNE FL 3290)4			
PHONE:	4077257450				
UNIVERSE INFORMATION: NAIC INFORMATION					
ENFORCEMENT INFORMATI	<u>ON:</u>				

RCRAGN						
SEARCH ID: 22	DIST/DIR: 0.44 SE	ELEVATION:	26	MAP ID:	73	
NAME: FREDS AUTO BOD ADDRESS: 6945 VICKY CIR WEST MELBOURN BREVARD CONTACT: FRED CRAMER SOURCE: EPA		REV: ID1: ID2: STATUS: PHONE:	9/22/05 FLR000021006 SGN 4077257450			
<u>SITE INFORMATION</u>						
CONTACT INFORMATION:	FRED CRAMER 6945 VICKY CIRCLE WEST MELBOURNE FL 3	29040				
PHONE:	4077257450					
UNIVERSE INFORMATION:						
SNC: BOYSNC: GPRA PERMIT: GPRA POSTCLOSURE: GPRA CA: GPRA CME: PERM PROG:	N - NO N - NO N - NO N - NO N - NO N - NO					
SUBJCA NON TSD: CA WRKLD: GEN STATUS:	N - NO N - NO SQG					
PREM WRKLD: CLOSURE WRKLD: P C WRKLD: SUBJCA: SUBJCA TSD 3004:	 N - NO N - NO					
NAIC INFORMATION						
ENFORCEMENT INFORMATIO)N ⁷ •					
	24.					
VIOLATION INFORMATION:						

Target Proper	ty: I-95 @ ELLIS ROAD MELBOURNE FL 32904	JO	B: R10012	
		RCRANLR		
SEARCH ID: 66	DIST/DIR: 0.45 SE	ELEVATION: 26	MAP ID:	74
ADDRESS: 6939 VICKI	RKETING INC CIR 30URNE FL 32904	ID1: F ID2:	3/10/11 FLR000030924 NLR	
<u>SITE INFORMATION</u>				
JNIVERSE INFORMATIO	ON:			
NAIC INFORMATION				
334419 - OTHER ELECTRO	DNIC COMPONENT MANUFACTURING			
ENFORCEMENT INFORM	MATION:			
VIOLATION INFORMAT	TON-			
VIOLATION INFORMAT	<u>10N:</u>			

	-95 @ ELLIS IELBOURNE			JOB: R100)12	
			SPILLS			
SEARCH ID: 131	DIST/DIR:	0.45 NE	ELEVATION:	26	MAP ID:	75
NAME: MELBOURNE CITY-P ADDRESS: 2901 HARPER RD MELBOURNE FL 3290 BREVARD CONTACT: SOURCE:		3	REV: ID1: ID2: STATUS: PHONE:	1/2/03 058520506 8520506 OPEN		
SITE INFORMATION						
RELATED PARTY:						
ID NUMBER: ROLE: BEGIN:	А	4208 ACCOUNT OWNER /13/1985				
NAME:		IELBOURNE CITY 00 E STRAWBRIDO				
	Ν	IELBOURNE FL 32	901 4739			
PHONE:	(4	407) 727-2900				
BAD ADDR INDICATOR: FAC CONTAM ID: CLEAN UP STATUS: SCORE: RANK:		1 519 CMPL				
DISCHARGE INFORMATION						
DATE OF DISCHARGE: DATE OF INSPECTION: CLEANUP WORK STATUS: LEAD AGENCY: SUBSTANCE DISCHARGED: AMOUNT DISCHARGED: SCORE: SCORE DATE: INFORMATION SOURCE: DNR STATUS: CLEANUP REQUIRED:	3 C L L 7 1 1 I	/6/1998 IFA				
SOIL AFFECTED: SURFACE WATER AFFECTED: NUM OF DRINKING WELLS AFFI GROUNDWATER AFFECTED: MONITOR WELLS:	Y N ECTED: 0 Y N	1				
TASK INFORMATION						
RAP						
TASK ID NUMBER: ORDER COMPLETION: PAYMENT DATE:	15626		CLEANUP RESP: ACTUAL COMPLETION ACTUAL COST:	RP :		
RA						
TASK ID NUMBER: ACTUAL COST:	15627		CLEANUP RESP: YEARS TO COMP:	RP		
<u>SRC</u>			- (Continued on n	ext page -	

Target Property:	I-95 @ ELLIS ROAD MELBOURNE FL 32904		JOB: R100	12			
SPILLS							
SEARCH ID: 131	DIST/DIR: 0.45 NE	ELEVATION:	26	MAP ID:	75		
AAME: MELBOURNE CIT ADDRESS: 2901 HARPER RD MELBOURNE FL 3 BREVARD CONTACT: OURCE:	Y-PUBLIC WORKS 32904	REV: ID1: ID2: STATUS: PHONE:	1/2/03 058520506 8520506 OPEN				
ACTION TYPE: REVIEW DATE: COMMENT:	NFA 12/8/1993	SUBMIT DATE: ISSUE DATE:	10/13/1993 1/4/1994				
<u>A</u> D NUMBER: COMPLETION DATE: CTUAL COST:	15625 12/8/1993	CLEANUP RESP: PAYMENT DATE:	RP				
<u>SR</u> D NUMBER: DRAL DATE:	15624	CLEANUP RESP: WRITTEN DATE:	RP				
FREE PROD REMOVAL: FONNAGE REMOVED: OTHER TREATMENT: COMPLETION DATE: COST: SR ALTERNATE PROCEDURE SR ALTERNATE PROCEDURE SR COMPLETION STATUS: SR ALTERNATE PROCEDURE	STATUS DATE:	SOIL REMOVAL: TREATMENT: PAYMENT DATE:	Y Y				

	5 @ ELLIS ROAD BOURNE FL 32904		JOB: R1001	12				
LUST								
SEARCH ID: 156 DI	ST/DIR: 0.45 NE	ELEVATION:	26	MAP ID:	75			
NAME: MELBOURNE CITY-PUBI ADDRESS: 2901 HARPER RD MELBOURNE FL 32904 BREVARD CONTACT: SOURCE: FL DEP	LIC WORKS	REV: ID1: ID2: STATUS: PHONE:	4/4/11 058520506 8520506.00 FACILITY OPE (305) 727-2900	EN				
DISCHARGE INFORMATION								
DISCHARGE DATE: COMBINED: SCORE: SCORE DATE: CLEANUP REQUIRED: WORK STATUS: DISCHARGE CLEANUP STATUS: INFO SOURCE: OTHER SOURCE: SITE MANAGER: MANAGER END DATE: TANK OFFICE:	03/13/1992 7 01/06/1998 R - CLEANUP REQUIRED COMPLETED NFA - NFA COMPLETE I - PLIRP (INSURANCE)							
UST INFORMATION								
TOTAL NUMBER OF TANKS:	21							
FACILITY TYPE: DEP CO:	H - LOCAL GOVERNMENT N	,						
TANK INFORMATION								
TANK ID: TVI: INSTALLED:	1 TANK 01-JUL-1979	STATUS: DEP CO: STAT DATE:	OPEN N 31-MAR-1992	2				
TK STAT: CAPACITY(GAL): CONTENT: PLACE: TYPE:	B - REMOVED 12000 D - VEHICULAR DIESEL UNDERGROUND H - LOCAL GOVERNMENT							
TANK ID: TVI: INSTALLED:	10 TANK	STATUS: DEP CO: STAT DATE:	OPEN N					
TK STAT: CAPACITY(GAL): CONTENT: PLACE: TYPE:	B - REMOVED 4000 D - VEHICULAR DIESEL UNDERGROUND H - LOCAL GOVERNMENT							
TANK ID: TVI: INSTALLED:	11 TANK	STATUS: DEP CO: STAT DATE:	OPEN N					
TK STAT: CAPACITY(GAL): CONTENT: PLACE: TYPE:	B - REMOVED 4000 D - VEHICULAR DIESEL UNDERGROUND H - LOCAL GOVERNMENT							
		- (Continued on ne	xt page -				

Target Property:	I-95 @ ELLIS ROA MELBOURNE FL 32		JOB: R	10012
		LUST		
SEARCH ID: 156	DIST/DIR: 0.45	NE ELEVATI	ON: 26	MAP ID: 75
NAME: MELBOURNE CI ADDRESS: 2901 HARPER RI MELBOURNE FL BREVARD CONTACT: SOURCE: FL DEP			1: 05852050	00 Y OPEN
TANK ID: TVI: INSTALLED:	12 TANK	STATUS: DEP CO: STAT DATE:	OPEN N	
TK STAT: CAPACITY(GAL): CONTENT: PLACE: TYPE:	B - REMOVED 4000 D - VEHICULAR UNDERGROUNI H - LOCAL GOV)		
TANK ID: TVI: INSTALLED:	13 TANK	STATUS: DEP CO: STAT DATE:	OPEN N	
TK STAT: CAPACITY(GAL): CONTENT: PLACE: TYPE:	B - REMOVED 4000 D - VEHICULAR UNDERGROUNI H - LOCAL GOV)		
TANK ID: TVI: INSTALLED:	14 TANK	STATUS: DEP CO: STAT DATE:	OPEN N	
TK STAT: CAPACITY(GAL): CONTENT: PLACE: TYPE:	B - REMOVED 4000 A - LEADED GA UNDERGROUNI H - LOCAL GOV)		
TANK ID: TVI: INSTALLED:	15 TANK	STATUS: DEP CO: STAT DATE:	OPEN N	
TK STAT: CAPACITY(GAL): CONTENT: PLACE: TYPE:	B - REMOVED 4000 B - UNLEADED UNDERGROUNI H - LOCAL GOV)		
TANK ID: TVI: INSTALLED:	16 TANK	STATUS: DEP CO: STAT DATE:	OPEN N	
TK STAT: CAPACITY(GAL): CONTENT: PLACE: TYPE:	B - REMOVED 4000 B - UNLEADED UNDERGROUNI H - LOCAL GOV)		
TANK ID:	17	STATUS:	OPEN	
			- Continued o	on next page -

Target Property:	I-95 @ ELLIS ROAD MELBOURNE FL 32904		JOB: R10012
		LUST	
SEARCH ID: 156	DIST/DIR: 0.45 NE	ELEVATION:	26 MAP ID: 75
NAME: MELBOURNE CIT ADDRESS: 2901 HARPER RD MELBOURNE FL BREVARD CONTACT: SOURCE: FL DEP	Y-PUBLIC WORKS	REV: ID1: ID2: STATUS: PHONE:	4/4/11 058520506 8520506.00 FACILITY OPEN (305) 727-2900
TVI: INSTALLED:	TANK 01-JUL-1986	DEP CO: STAT DATE:	Ν
TK STAT: CAPACITY(GAL): CONTENT: PLACE: TYPE:	B - REMOVED 1000 O - NEW/LUBE OIL UNDERGROUND H - LOCAL GOVERNMEI	NT	
FANK ID: TVI: INSTALLED:	18 TANK	STATUS: DEP CO: STAT DATE:	OPEN N
TK STAT: CAPACITY(GAL): CONTENT: PLACE: TYPE:	B - REMOVED 1000 B - UNLEADED GAS UNDERGROUND H - LOCAL GOVERNMEI	NT	
TANK ID: TVI: INSTALLED:	19 TANK 01-MAR-1992	STATUS: DEP CO: STAT DATE:	OPEN N
TK STAT: CAPACITY(GAL): CONTENT: PLACE: TYPE:	U - IN SERVICE 1000 L - WASTE OIL ABOVEGROUND H - LOCAL GOVERNMEI	NT	
TANK ID: TVI: INSTALLED:	2 TANK 01-JUL-1979	STATUS: DEP CO: STAT DATE:	OPEN N 31-MAR-1992
TK STAT: CAPACITY(GAL): CONTENT: PLACE: TYPE:	B - REMOVED 12000 B - UNLEADED GAS UNDERGROUND H - LOCAL GOVERNMEI	NT	
TANK ID: TVI: INSTALLED:	20 TANK 01-APR-1992	STATUS: DEP CO: STAT DATE:	OPEN N
TK STAT: CAPACITY(GAL): CONTENT: PLACE: TYPE:	U - IN SERVICE 12000 B - UNLEADED GAS UNDERGROUND H - LOCAL GOVERNMEI	NT	
TANK ID: TVI: INSTALLED:	21 TANK 01-APR-1992	STATUS: DEP CO: STAT DATE:	OPEN N
		- (Continued on next page -

Target Property:	I-95 @ ELLIS ROAD JOB: R10012 MELBOURNE FL 32904				
		LUST	LUST		
SEARCH ID: 156	DIST/DIR: 0.45 NE	ELEVATION:	26 MAP ID :	75	
NAME: MELBOURNE CIT ADDRESS: 2901 HARPER RD MELBOURNE FL BREVARD CONTACT: SOURCE: FL DEP		REV: ID1: ID2: STATUS: PHONE:	4/4/11 058520506 8520506.00 FACILITY OPEN (305) 727-2900		
TK STAT: CAPACITY(GAL): CONTENT: PLACE: TYPE:	U - IN SERVICE 12000 D - VEHICULAR DIESEI UNDERGROUND H - LOCAL GOVERNME				
TANK ID: TVI: INSTALLED:	3 TANK 01-JUL-1979	STATUS: DEP CO: STAT DATE:	OPEN N 31-MAR-1992		
TK STAT: CAPACITY(GAL): CONTENT: PLACE: TYPE:	B - REMOVED 12000 B - UNLEADED GAS UNDERGROUND H - LOCAL GOVERNME	NT			
TANK ID: TVI: INSTALLED:	4 TANK 01-JUL-1979	STATUS: DEP CO: STAT DATE:	OPEN N 31-MAR-1992		
TK STAT: CAPACITY(GAL): CONTENT: PLACE: TYPE:	B - REMOVED 4000 O - NEW/LUBE OIL UNDERGROUND H - LOCAL GOVERNME	NT			
TANK ID: TVI: INSTALLED:	5 TANK 01-JUL-1979	STATUS: DEP CO: STAT DATE:	OPEN N 31-MAR-1992		
TK STAT: CAPACITY(GAL): CONTENT: PLACE: TYPE:	B - REMOVED 4000 O - NEW/LUBE OIL UNDERGROUND H - LOCAL GOVERNME	NT			
TANK ID: TVI: INSTALLED:	6 TANK 01-JUL-1979	STATUS: DEP CO: STAT DATE:	OPEN N 31-MAR-1992		
TK STAT: CAPACITY(GAL): CONTENT: PLACE: TYPE:	B - REMOVED 4000 O - NEW/LUBE OIL UNDERGROUND H - LOCAL GOVERNME	NT			
TANK ID: TVI: INSTALLED:	7 TANK 01-JUL-1979	STATUS: DEP CO: STAT DATE:	OPEN N 31-MAR-1992		
TK STAT: CAPACITY(GAL): CONTENT:	B - REMOVED 4000 O - NEW/LUBE OIL				
		- (Continued on next page -		

Target Property:	I-95 @ ELLIS F MELBOURNE F				JOB: R100	012	
			LUST				
SEARCH ID: 156	DIST/DIR:	0.45 NE	ELEVA	TION:	26	MAP ID:	75
NAME: MELBOURNE CITY ADDRESS: 2901 HARPER RD MELBOURNE FL 32 BREVARD CONTACT: SOURCE: FL DEP				REV: ID1: ID2: STATUS: PHONE:	4/4/11 058520506 8520506.00 FACILITY OF (305) 727-290		
PLACE: TYPE:	UNDERGR H - LOCAL	OUND GOVERNME	NT				
TANK ID: TVI: INSTALLED: TK STAT: CAPACITY(GAL): CONTENT: PLACE: TYPE:	8 TANK 8000 A - LEADE UNDERGR H - LOCAL	D GAS	STATUS: DEP CO: STAT DATE: NT		OPEN N		
TANK ID: TVI: INSTALLED:	9 TANK		STATUS: DEP CO: STAT DATE:		OPEN N		
TK STAT: CAPACITY(GAL): CONTENT: PLACE: TYPE:	B - REMOV 8000 A - LEADE UNDERGR H - LOCAL	D GAS	NT				
19 19 20 20 20 20 21 21 21 21 21	I - DOUBLI M - SPILL (N - FLOW S F - FIBERG I - DOUBLI	LASS CLAD 3 E WALL CONTAINME SHUT-OFF LASS CLAD 3 E WALL CONTAINME	NT BUCKET STEEL				
PIPING INFORMATION							
TANK ID: 19 20 20 20 20 21 21 21	C - FIBERC F - DOUBL J - PRESSU K - DISPEN C - FIBERC F - DOUBL J - PRESSU	O SOIL CONT LASS E WALL RIZED PIPINO ISER LINERS LASS	G SYSTEM G SYSTEM				
MONITORING INFORMATION							
TANK ID: 19 20 20	F - MONITO	AL TANK GA OR DBL WAL	UGING - USTS L TANK SPACE LEAK DETECTO	R			
				- (Continued on n	ext page -	

SEARCH ID: 156 DIST/DIR: 0.45 NE ELEVATION: 26 MAP ID: 75 NAME: MELBOURNE CITY-PUBLIC WORKS REV: 4/4/11 75 ADDRESS: 2901 HARPER RD ID1: 058520506 75	
NAME: MELBOURNE CITY-PUBLIC WORKS REV: 4/4/11	
NAME: MELBOURNE CITY-PUBLIC WORKS REV: 4/4/11	
MELBOURNE FL 32904ID2:8520506.00BREVARDSTATUS:FACILITY OPEN	
CONTACT: PHONE: (305) 727-2900 SOURCE: FL DEP (305) 727-2900	
SOURCE FLDEP 20 K-MONTOR DBL WALL IPER SPACE 21 F-MONTOR DBL WALL TANK SPACE 21 F-MONTOR DBL WALL INE LEAK DETECTOR 21 K-MONTOR DBL WALL TANK SPACE 21 K-MONTOR DBL WALL TANK SPACE 21 K-MONTOR DBL WALL TANK SPACE 22 K-MONTOR DBL WALL TANK SPACE 23 K-MONTOR DBL WALL TANK SPACE 24 K-AUTOMATIC TANK GAUGING - USTS	

Target Property:	I-95 @ ELLIS ROAD MELBOURNE FL 32904		JOB: R1002	12				
RCRAGN								
SEARCH ID: 51	DIST/DIR: 0.46 SE	ELEVATION:	26	MAP ID:	76			
NAME: RUNNELS MANU ADDRESS: 6934 VICKIE CIR MELBOURNE FL BREVARD CONTACT: SOURCE: EPA		REV: ID1: ID2: STATUS: PHONE:	6/6/06 FLR000012179 SGN					
SITE INFORMATION								
UNIVERSE INFORMATION: NAIC INFORMATION								
ENFORCEMENT INFORMATI	<u>ON:</u>							
VIOLATION INFORMATION:								

Target Property:	I-95 @ ELLIS MELBOURNE			JOB: R10	012	
]	RCRANLR			
SEARCH ID: 105	DIST/DIR:	0.46 SE	ELEVATION:	26	MAP ID:	76
NAME: RUNNELS MANUF ADDRESS: 6934 VICKIE CIR MELBOURNE FL 3 BREVARD CONTACT: SOURCE: EPA			REV: ID1: ID2: STATUS: PHONE:	3/10/11 FLR00001217 NLR	79	
CONTACT INFORMATION:	MIKE RI 32172893					
UNIVERSE INFORMATION: GOVERNMENT PERFORMANCI GPRA CA BASELINE UNIVERSH GPRA CA 2008: SUBJECT TO CORRECTIVE ACT SUBJCA: SUBJCA: SUBJCA TSD 3004: SUBJCA TSD 3004: SUBJCA TSD JOSCRETION: PERMIT WORKLOAD: CLOSURE WORKLOAD: CLOSURE WORKLOAD: POST CLOSURE WORKLOAD: POST CLOSURE WORKLOAD: PERMITTING /CLOSURE/POST CORRECTIVE ACTION WORK GENERATOR STATUS: TRANSPORTER: UNIVERSAL WASTE: RECYCLER: USED OIL: IMPORTER: MIXED WASTE GENERATOR: ONSITE BURNER EXEMPT:	: FION (SUBJCA) F-CLOSURE PROC	NO NO NO NO NO NO				
FURNACE EXEMPTION: UNDERGROUND INJECTION: NAIC 1: NAIC 2: NAIC 3: NAIC 4:		NO NO Institu	tional Furniture Manufactur	ing		

Target Property:	I-95 @ ELLIS ROAD MELBOURNE FL 32904		JOB: R1001	2				
RCRANLR								
SEARCH ID: 111	DIST/DIR: 0.46 NW	ELEVATION:	25	MAP ID:	77			
NAME: UNITED RECYCLE ADDRESS: 105 EAST DR MELBOURNE FL 3 BREVARD		REV: ID1: ID2: STATUS:	3/10/11 FLD984234815 NLR					
CONTACT: SOURCE: EPA		PHONE:						
<u>SITE INFORMATION</u>								
CONTACT INFORMATION:	JOSEPH CIPRIANO 1250 S HARBOR CITY BLV MELBOURNE FL 32901324							
PHONE:	4077225757							
UNIVERSE INFORMATION: SUBJECT TO CORRECTIVE ACT								
SUBJCA: SUBJCA TSD 3004: SUBJCA NON TSD: SIGNIFICANT NON-COMPLIA) BEGINNING OF THE YEAR SN PERMIT WORKLOAD: CLOSURE WORKLOAD: POST CLOSURE WORKLOAD: NUTTION A CONTROLS: LAND TYPE: NAIC INFORMATION ENFORCEMENT INFORMATION: HAZARDOUS WASTE INFORM D001 - Ignitable waste D006 - Cadmium D008 - Lead	C: IOAD: N - NC N N P)))						

Target	Property:	I-95 @ ELLIS R MELBOURNE F			J	OB: R100	12	
				ERNS				
SEARCH ID	123	DIST/DIR: ().46 SE	ELEV	ATION:	26	MAP ID:	78
ADDRESS: 69 M Bl CONTACT:	JN PLUMING INC 35 VICKIE CIR ELBOURNE FL 32 REVARD PA				REV: ID1: ID2: STATUS: PHONE:	01-20-98 277962 UNKNOWN		
CERCLIS (Y/N)):							
MAT:	OIL, MISC: MOT	TOR	QUANT:	0	UNKNOWN			
LOCATION: CITY:	6935 VICKIE CIF MELBORNE FL	RCLE	REPORTED:	08-01-88				
SOURCE: CAUSE:	UNKNOWN PLUMING BUSI UNKNOWN	NESS/DUMPING USE	MEDIUM: ED MATERIALS	LAND				
ACT: BY:	NONE							

	I-95 @ ELLIS ROAD MELBOURNE FL 32904		JOB: R1001	2				
RCRAGN								
SEARCH ID: 39	DIST/DIR: 0.48 NW	ELEVATION:	25	MAP ID:	79			
NAME: MSI OF CENTRAL F ADDRESS: 345 EAST DR MELBOURNE FL 32 BREVARD CONTACT: SOURCE: EPA		REV: ID1: ID2: STATUS: PHONE:	2/16/10 FLR000035675 VGN					
SITE INFORMATION								
UNIVERSE TYPE:								
CEG - CONDITIONALLY EXEMP1 WASTE	SMALL QUANTITY GENERATO	ORS: GENERATES LESS THAN	N 100 KG/MONTH	OF HAZARDO	DUS			
SIC INFORMATION:								
3672 - MANUFACTURING - PRINT 3672 - MANUFACTURING - PRINT								
ENFORCEMENT INFORMATIO	N:							
	_							
VIOLATION INFORMATION:								

Target Property:	JOB: R10012				
		RCRANLR			
SEARCH ID: 93	DIST/DIR: 0.48 NW	ELEVATION:	25	MAP ID:	79
NAME: MSI OF CENTRAL ADDRESS: 345 EAST DR MELBOURNE FL 3 BREVARD CONTACT: SOURCE: EPA		REV: ID1: ID2: STATUS: PHONE:	3/10/11 FLR0000 NLR	35675	
<u>SITE INFORMATION</u> CONTACT INFORMATION:	JORGE BENEDITO 345 E DR MELBOURNE FL 32904				
PHONE:	4077234020				
UNIVERSE INFORMATION: NAIC INFORMATION					
334412 - BARE PRINTED CIRCU	IT BOARD MANUFACTURING				
ENFORCEMENT INFORMATIO	<u>ON:</u>				
VIOLATION INFORMATION:					

Environmental FirstSearch Descriptions

NPL: *EPA* NATIONAL PRIORITY LIST - The National Priorities List is a list of the worst hazardous waste sites that have been identified by Superfund. Sites are only put on the list after they have been scored using the Hazard Ranking System (HRS), and have been subjected to public comment. Any site on the NPL is eligible for cleanup using Superfund Trust money.

A Superfund site is any land in the United States that has been contaminated by hazardous waste and identified by the Environmental Protection Agency (EPA) as a candidate for cleanup because it poses a risk to human health and/or the environment.

FINAL - Currently on the Final NPL

PROPOSED - Proposed for NPL

NPL DELISTED: *EPA* NATIONAL PRIORITY LIST Subset - Database of delisted NPL sites. The National Oil and Hazardous Substances Pollution Contingency Plan (NCP) establishes the criteria that the EPA uses to delete sites from the NPL. In accordance with 40 CFR 300.425.(e), sites may be deleted from the NPL where no further response is appropriate.

DELISTED - Deleted from the Final NPL

CERCLIS: *EPA* COMPREHENSIVE ENVIRONMENTAL RESPONSE COMPENSATION AND LIABILITY INFORMATION SYSTEM (CERCLIS)- CERCLIS is a database of potential and confirmed hazardous waste sites at which the EPA Superfund program has some involvement. It contains sites that are either proposed to be or are on the National Priorities List (NPL) as well as sites that are in the screening and assessment phase for possible inclusion on the NPL.

PART OF NPL- Site is part of NPL site

DELETED - Deleted from the Final NPL

FINAL - Currently on the Final NPL

NOT PROPOSED - Not on the NPL

NOT VALID - Not Valid Site or Incident

PROPOSED - Proposed for NPL

REMOVED - Removed from Proposed NPL

SCAN PLAN - Pre-proposal Site

WITHDRAWN - Withdrawn

NFRAP: *EPA* COMPREHENSIVE ENVIRONMENTAL RESPONSE COMPENSATION AND LIABILITY INFORMATION SYSTEM ARCHIVED SITES - database of Archive designated CERCLA sites that, to the best of EPA's knowledge, assessment has been completed and has determined no further steps will be taken to list this site on the National Priorities List (NPL). This decision does not necessarily mean that there is no hazard associated with a given site; it only means that, based upon available information, the location is not judged to be a potential NPL site.

NFRAP - No Further Remedial Action Plan

- P Site is part of NPL site
- D Deleted from the Final NPL
- F Currently on the Final NPL
- N Not on the NPL
- O Not Valid Site or Incident
- P Proposed for NPL
- R Removed from Proposed NPL
- S Pre-proposal Site
- W Withdrawn

RCRA COR ACT: *EPA* RESOURCE CONSERVATION AND RECOVERY INFORMATION SYSTEM SITES - Database of hazardous waste information contained in the Resource Conservation and Recovery Act Information (RCRAInfo), a national program management and inventory system about hazardous waste handlers. In general, all generators, transporters, treaters, storers, and disposers of hazardous waste are required to provide information about their activities to state environmental agencies. These agencies, in turn pass on the information to regional and national EPA offices. This regulation is governed by the Resource Conservation and Recovery Act (RCRA), as amended by the Hazardous and Solid Waste Amendments of 1984. RCRAInfo facilities that have reported violations and subject to corrective actions.

RCRA TSD: *EPA* RESOURCE CONSERVATION AND RECOVERY INFORMATION SYSTEM TREATMENT, STORAGE, and DISPOSAL FACILITIES. - Database of hazardous waste information contained in the Resource Conservation and Recovery Act Information (RCRAInfo), a national program management and inventory system about hazardous waste handlers. In general, all generators, transporters,

treaters, storers, and disposers of hazardous waste are required to provide information about their activities to state environmental agencies. These agencies, in turn pass on the information to regional and national EPA offices. This regulation is governed by the Resource Conservation and Recovery Act (RCRA), as amended by the Hazardous and Solid Waste Amendments of 1984.

Facilities that treat, store, dispose, or incinerate hazardous waste.

RCRA GEN: *EPA/MA DEP/CT DEP* RESOURCE CONSERVATION AND RECOVERY INFORMATION SYSTEM GENERATORS - Database of hazardous waste information contained in the Resource Conservation and Recovery Act Information (RCRAInfo), a national program management and inventory system about hazardous waste handlers. In general, all generators, transporters, treaters, storers, and disposers of hazardous waste are required to provide information about their activities to state environmental agencies. These agencies, in turn pass on the information to regional and national EPA offices. This regulation is governed by the Resource Conservation and Recovery Act (RCRA), as amended by the Hazardous and Solid Waste Amendments of 1984.

Facilities that generate or transport hazardous waste or meet other RCRA requirements.

LGN - Large Quantity Generators

SGN - Small Quantity Generators

VGN – Conditionally Exempt Generator.

Included are RAATS (RCRA Administrative Action Tracking System) and CMEL (Compliance Monitoring & Enforcement List) facilities.

CONNECTICUT HAZARDOUS WASTE MANIFEST – Database of all shipments of hazardous waste within, into or from Connecticut. The data includes date of shipment, transporter and TSD info, and material shipped and quantity. This data is appended to the details of existing generator records.

MASSACHUSETTES HAZARDOUS WASTE GENERATOR – database of generators that are regulated under the MA DEP.

VQN-MA = generates less than 220 pounds or 27 gallons per month of hazardous waste or waste oil.

SQN-MA = generates 220 to 2,200 pounds or 27 to 270 gallons per month of waste oil.

LQG-MA = generates greater than 2,200 lbs of hazardous waste or waste oil per month.

RCRA NLR: EPA RESOURCE CONSERVATION AND RECOVERY INFORMATION SYSTEM SITES

- Database of hazardous waste information contained in the Resource Conservation and Recovery Act Information (RCRAInfo), a national program management and inventory system about hazardous waste handlers. In general, all generators, transporters, treaters, storers, and disposers of hazardous waste are required to provide information about their activities to state environmental agencies. These agencies, in turn pass on the information to regional and national EPA offices. This regulation is governed by the Resource Conservation and Recovery Act (RCRA), as amended by the Hazardous and Solid Waste Amendments of 1984.

Facilities not currently classified by the EPA but are still included in the RCRAInfo database. Reasons for non classification:

Failure to report in a timely matter.

No longer in business.

No longer in business at the listed address.

No longer generating hazardous waste materials in quantities which require reporting.

ERNS: *EPA/NRC* EMERGENCY RESPONSE NOTIFICATION SYSTEM (ERNS) - Database of incidents reported to the National Response Center. These incidents include chemical spills, accidents involving chemicals (such as fires or explosions), oil spills, transportation accidents that involve oil or chemicals, releases of radioactive materials, sightings of oil sheens on bodies of water, terrorist incidents involving chemicals, incidents where illegally dumped chemicals have been found, and drills intended to prepare responders to handle these kinds of incidents. Data since January 2001 has been received from the National Response System database as the EPA no longer maintains this data.

Tribal Lands: *BIA* INDIAN LANDS AND NATIVE ENTITIES IN FLORIDA - database of American Indian reservations in Florida.

Tribal Lands: *DOI/BIA* INDIAN LANDS OF THE UNITED STATES - Database of areas with boundaries established by treaty, statute, and (or) executive or court order, recognized by the Federal Government as territory in which American Indian tribes have primary governmental authority. The Indian Lands of the United States map layer shows areas of 640 acres or more, administered by the Bureau of Indian Affairs. Included are Federally-administered lands within a reservation which may or may not be considered part of the reservation. BUREAU OF INDIAN AFFIARS CONTACT - Regional contact information for the Bureau of Indian Affairs offices.

State/Tribal Sites: *FL DER/DEP/EPA* FLORIDA SITES LIST - database of identified facilities and/or locations that the Florida Department of Environmental Regulation has recognized with potential or existing environmental contamination.

SUPERFUND HAZARDOUS WASTE SITES- database that correlates to the NPL list and includes active, delisted, and Federal sites.

State Spills 90: *FDEP* PETROLEUM CONTAMINATION AND CLEANUP REPORTS - database of contaminated facility reports provide the Facility ID, Facility Type, Score, Rank, Operator Information, and Owner Information, for facilities that currently have contamination

State/Tribal LUST: *FDEP* LEAKING UNDERGROUND STORAGE TANKS LIST - database of petroleum storage tank systems that have reported the possible release of contaminants. Included within this list are sites that are in the Florida Early Detection Incentive (EDI) Program, the Abandoned Tank Restoration Program (ATRP) and the Petroleum Liability Insurance Restoration Program (PLIRP). These programs support remedial action or reimbursement for those sites with environmental problems due to leaking fuel storage tanks. Some sites listed in the report have not yet been accepted in these programs.

State/Tribal UST/AST: *FDEP/EPA* STORAGE TANK AND CONTAMINATION MONITORING DATABASE - Database of all storage tank facilities registered with the Department and tracked for active storage tanks, storage tank history, or petroleum cleanup activity. Information includes facility identification number, site location information, and basic storage tank information such as size, placement, substance stored, installation date and current tank status.

TRIBAL LAND UNDERGROUND STORAGE TANKS - database of underground storage tanks that are reported to be on Native American lands. These sites are reported to the region 4 office of the EPA by the local tribal governments. The sites can be identified be their ID: NL-FL- number.

State/Tribal EC: *FDEP* INSTITUTIONAL CONTROLS REGISTRY DATABASE Subset- database of sites that have institutional controls and engineering controls was developed to assist with tracking those properties upon which an institutional control has been imposed pursuant to the provisions contained in Chapters 376 or 403, F.S. For Brownfield sites the ICR has been prepared for the public and local governments to monitor the status of those controls.

State/Tribal IC: *FDEP* INSTITUTIONAL CONTROLS REGISTRY DATABASE - database of institutional controls was developed to assist with tracking those properties upon which an institutional control has been imposed pursuant to the provisions contained in Chapters 376 or 403, F.S. For Brownfield sites the ICR has been prepared for the public and local governments to monitor the status of those controls.

State/Tribal VCP: *FL DEP* VOLUNTARY CLEANUP PROGRAM– A static state wide database of sites that have or may receive a tax credit. Tax credits are issued based on a percentage of the costs of "voluntary" cleanup. In other words, the person conducting cleanup ispaying for it rather than the site being cleaned up using state fundingthrough the Drycleaning Solvent Cleanup Program. The following three types of sites may be eligible for tax credits:(1) A drycleaning solvent contaminated site eligible for state-fundedsite rehabilitation under s. 376.3078(3), F.S.;(2) A drycleaning solvent contaminated site at which cleanup isundertaken by the real property owner pursuant to s. 376.3078(10), F.S., if the real property owner is not also, and has never been, the owner or operator of the drycleaning facility where the contamination exists; or(3) A brownfield site in a designated brownfield area under s. 376.80, F.S.

State/Tribal Brownfields: *FDEP* BROWNFIELDS REDEVELOPMENT PROGRAM DATABASEdatabase of reports generated from the Brownfield Access Database which tracks the number of designated Brownfield areas, executed Brownfield site rehabilitation agreements, state and federal programs funding, and local Brownfield coordinators' contact information

TRIS: *EPA* TOXIC RELEASE INVENTORY SYSTEM (TRIS)– Database that contains information on toxic chemical releases and other waste management activities reported annually by certain covered industry groups as well as federal facilities. This inventory was established under the Emergency Planning and Community Right-to-Know Act of 1986 (EPCRA) and expanded by the Pollution Prevention Act of 1990.

RADON: *NTIS* NATIONAL RADON DATABASE - EPA radon data from 1990-1991 national radon project collected for a variety of zip codes across the United States.

State Other: *US DOJ* NATIONAL CLANDESTINE LABORATORY REGISTER - Database of addresses of some locations where law enforcement agencies reported they found chemicals or other items that indicated the presence of either clandestine drug laboratories or dumpsites. In most cases, the source of the entries is not the U.S. Department of Justice ("the Department"), and the Department has not verified the entry and does not guarantee its accuracy. All sites that are included in this data set will have an id that starts with NCLR.

State Other: *FDEP* SINKHOLES - database of sinkholes from the Florida Geological Survey Sinkholes. DRYCLEANERS LIST - database of dry cleaning facilities registered with the Department. Information

includes facility identification number, site location information, related party (owner) information, and facility type and status. Data is taken from the Storage Tank & Contamination Monitoring database, the registration repository of dry cleaner facility data.

CATTLE DIPPING VATS - database of vats that were filled with an arsenic solution for the control and eradication of the cattle fever tick. Other pesticides such as DDT where also widely used. This is a static list from 1910 through 1950s.

Environmental FirstSearch Database Sources

NPL: EPA Environmental Protection Agency

Updated quarterly

NPL DELISTED: EPA Environmental Protection Agency

Updated quarterly

CERCLIS: EPA Environmental Protection Agency

Updated quarterly

NFRAP: EPA Environmental Protection Agency.

Updated quarterly

RCRA COR ACT: *EPA* Environmental Protection Agency.

Updated quarterly

RCRA TSD: EPA Environmental Protection Agency.

Updated quarterly

RCRA GEN: *EPA/MA DEP/CT DEP* Environmental Protection Agency, Massachusetts Department of Environmental Protection, Connecticut Department of Environmental Protection

Updated quarterly

RCRA NLR: EPA Environmental Protection Agency

Updated quarterly

ERNS: EPA/NRC Environmental Protection Agency

Updated annually

Tribal Lands: BIA Bureau of Indian Affairs

Updated when available

Tribal Lands: DOI/BIA United States Department of the Interior

Updated annually

State/Tribal Sites: *FL DER/DEP/EPA* Florida Department of Environmental Protection, Bureau of Waste Cleanup

Updated quarterly

State Spills 90: FDEP Florida Department of Environmental Protect

Updated quarterly

State/Tribal LUST: *FDEP* Florida Department of Environmental Protection *Updated quarterly*

State/Tribal UST/AST: FDEP/EPA Florida Department of Environmental Protection

Updated quarterly

State/Tribal EC: FDEP Florida Department of Environmental Protect

Updated quarterly

State/Tribal IC: FDEP Florida Department of Environmental Protect

Updated quarterly

State/Tribal VCP: FL DEP Florida Department of Environmental Protection

Updated no longer available

State/Tribal Brownfields: *FDEP* The Florida Department of Environmental Protection, Division of Waste Management.

Updated quarterly

TRIS: EPA Environmental Protection Agency.

Updated quarterly

RADON: NTIS Environmental Protection Agency, National Technical Information Services

Updated periodically

State Other: US DOJ U.S. Department of Justice

Updated when available

State Other: *FDEP* Florida Department of Environmental Protection Storage Tank & Contamination Monitoring. Florida Department of Environmental Protection Cattle Dipping Vats

Updated quarterly

Environmental FirstSearch Street Name Report for Streets within .25 Mile(s) of Target Property

JOB: R10012

I-95 @ ELLIS ROAD MELBOURNE FL 32904

Target Property:

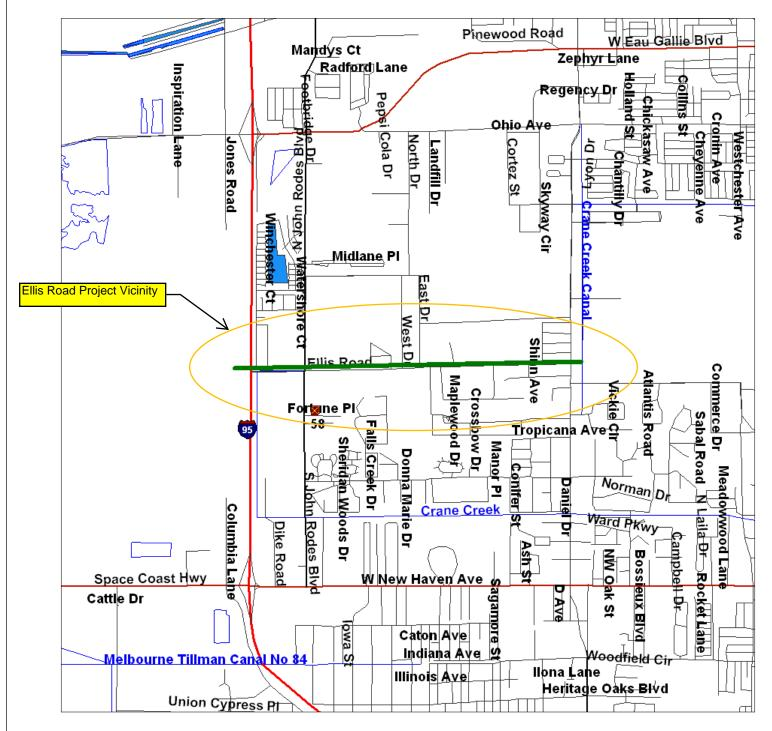
Street Name	Dist/Dir	Street Name	Dist/Dir
Coral Dr	0.14 NW		
Distribution Dr	0.00		
East Dr	0.00		
Ellis Rd	0.00		
Greenboro Dr	0.00		
I-95	0.00		
Imogene Blvd	0.24 SE		
Industrial Rd	0.07 SE		
Lake Ibis	0.01 NW		
Potomac Dr	0.18 SE		
Progress Cir	0.21 SE		
S John Rodes Blvd	0.00		
S Wickham Rd	0.00		
Shinn Ave	0.00		
Shoshone Ln	0.18 SE		
Silver Sands Dr	0.08 NW		
Stan Dr	0.00		
Talona Dr	0.15 SE		
Technology Dr	0.00		
Tropic Dr	0.20 NW		
W Nasa Blvd	0.12 SE		
Waveside Dr	0.01 NW		
West Dr	0.00		



Environmental FirstSearch 1 Mile Radius from Line ASTM Map: NPL, RCRACOR, STATE Sites



I-95 @ ELLIS ROAD , MELBOURNE FL 32904



ſ

Source:	2005	US	Consus	TIGER	Files
source.	2005	0.5.	Census	TIOLK	rues

Linear Search Line
Identified Site, Multiple Sites, Receptor
NPL, DELNPL, Brownfield, Solid Waste Landfill (SWL), Hazardous Waste
Triballand
Railroads

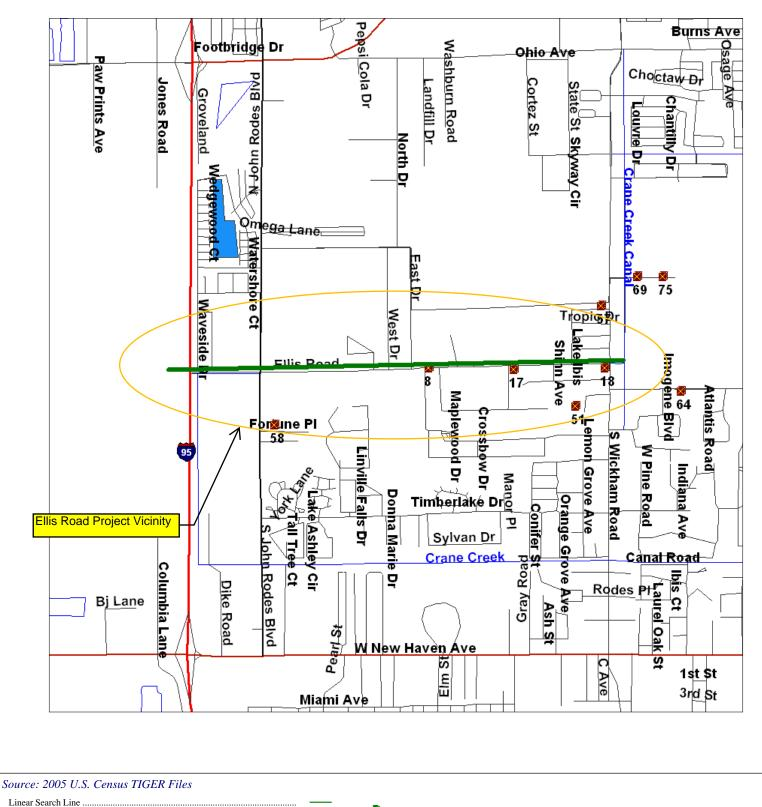


Environmental FirstSearch

.5 Mile Radius from Line ASTM Map: CERCLIS, RCRATSD, LUST, SWL



I-95 @ ELLIS ROAD , MELBOURNE FL 32904



ſ

Identified Site, Multiple Sites, Receptor NPL, DELNPL, Brownfield, Solid Waste Landfill (SWL), Hazardous Waste

Triballand..... Railroads



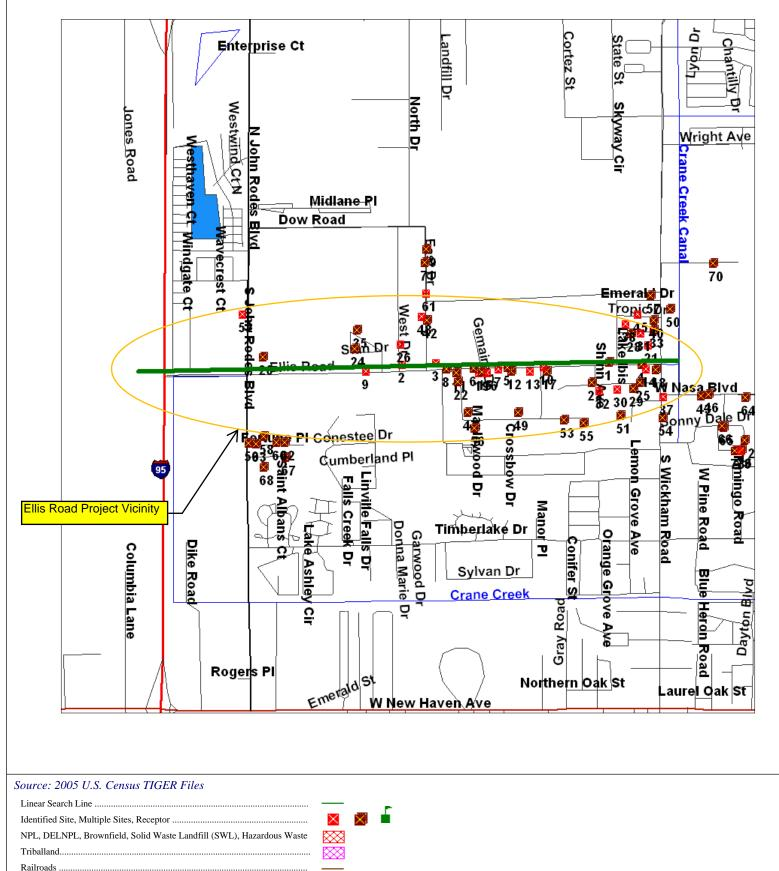
Environmental FirstSearch

.25 Mile Radius from Line

ASTM Map: RCRAGEN, ERNS, UST, FED IC/EC, METH LABS



I-95 @ ELLIS ROAD, MELBOURNE FL 32904



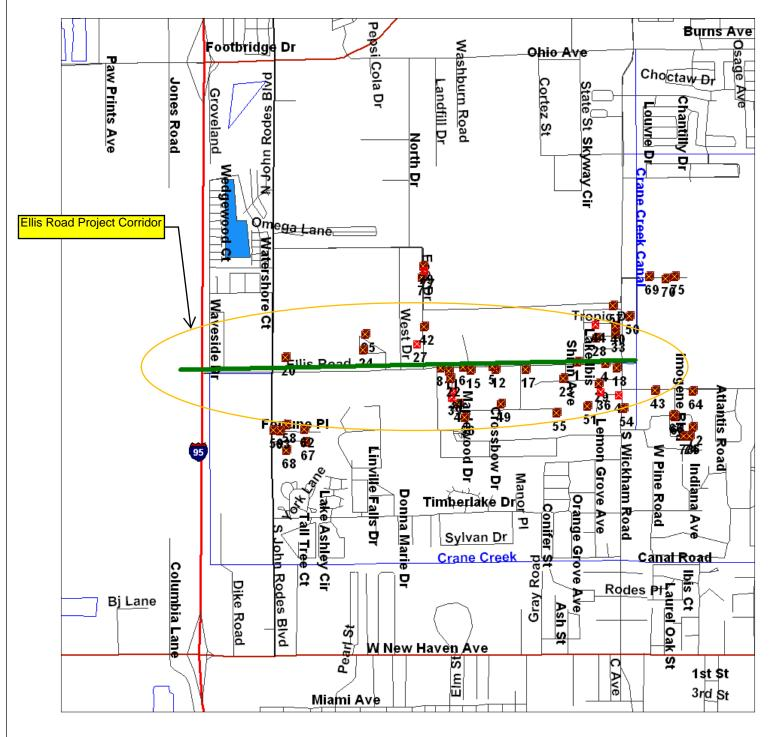


Environmental FirstSearch

.5 Mile Radius from Line Non-ASTM Map: Multiple Databases



I-95 @ ELLIS ROAD, MELBOURNE FL 32904



Source: 2005 U.S. Census TIGER Files

Linear Search Line			-
Identified Site, Multiple Sites, Receptor	\times	\times	
NPL, DELNPL, Brownfield, Solid Waste Landfill (SWL), Hazardous Waste	\boxtimes		
Triballand	\otimes		
National Historic Sites and Landmark Sites	H		
Railroads			

APPENDIX E

Public Records Information



General Parcel Information for 27-36-36-00-00064.0-0000.00

Parcel Id:	27-36-36-00-00064.0- 0000.00	Map/Ortho	Aerial Millage Code:	<u>\$2V0</u>	Exemption:	Use Code:	<u>2730</u>
* Site Address:	450 S WICKHAM RD, W	EST MELBC	OURNE 32904			Tax Acct:	2705227

* Site address information is assigned by the Brevard County Address Assignment Office for E9-1-1 purposes; this information may not reflect community location of property.

Tax information is available at the Brevard County Tax Collector's web site

(Select the back button to return to the Property Appraiser's web site)

Ow	ner l	Info	rma	tion	

Abbreviated Description

Owner Name:	COHEN, RICHARD S	I I	PART OF N 1/4 OF NE 1/4 OF NE 1/4 W OF
Second Name:	WILLIAMS, JENNY W TRUSTEES	I I	WICKHAM RD AS DESC IN ORB 2801 PG 1280 EXC ORB 5944 PG 1290
Mailing Address:	P O BOX 607772		
City, State, Zipcode:	ORLANDO, FL 32860		

Value Summary

Land Information

	•							
	2008	2009	2010	Acres:	0.71			
* Market Value Total:	\$662,000	\$499,640	\$385,510	Site Code:	<u>321</u>			
Agricultural Market Value:	\$0	\$0	\$0					
Assessed Value Non- School:	\$662,000	\$499,640	\$385,510					
Assessed Value School:	\$662,000	\$499,640	\$385,510					
** Homestead Exemption:	\$0	\$0	\$0					
** Additional Homestead:	\$0	\$0	\$0					
** Other Exemptions:	\$0	\$0	\$0					
*** Taxable Value Non-School:	\$662,000	\$499,640	\$385,510					
*** Taxable Value	\$662,000	\$499,640	\$385,510					

brevardpropertyappraiser.com/.../Sho...

Brevard County Property Appraiser -- O...

** Exemptions as reflected on the Value Summary table are applicable for the year shown and may or may not be applicable if an owner change has occurred.

*** The additional exemption does not apply when calculating taxable value for school districts pursuant to amendment 1.

Kecords	Sale Date	Sale Amount	Deed	*** Sales Screening Code	Screening	Physical Change Code	Vacant/Improved
<u>5498/3842</u>	6/2005	\$505,714	<u>WD</u>	<u>09</u>	<u>05</u>		Ι
<u>5087/3528</u>	9/2003	\$707,000	<u>WD</u>	<u>10</u>	<u>03</u>		I
2801/1280	5/1987	\$400,000	<u>WD</u>				

Sales Information

*** Sales Screening Codes and Sources are from analysis by the Property Appraiser's

staff. They have <u>no</u> bearing on the prior or potential marketability of the property.

Building Information Building Photos

PDC #			Story Height						Ceiling Code
1	<u>1100</u>	1985	12	<u>03</u>	<u>03</u>	<u>10</u>	<u>03</u>	<u>03</u>	<u>03</u>

Building Area Information

	Base Area	Garage Area	Open Porches	Car Port	Screened Porches	Utility Rooms	Enclosed Porch	Basements	Attics	Bonus Rooms	RV Carport	RV Garage	Total Base Area
1	2600	0	520	0	0	0	0	0	0	0	0	0	2600

Extra Feature Information

Extra Feature Description	Units
CANOPY	1736
PAVING	13168

Data Last Updated: Tuesday, May 03, 2011- Printed On: Tuesday, May 03, 2011.

New Search Help

[Home] [Meet Jim Ford] [Budget & Funding] [Appraisal Tools] [Appraiser's Job] [General Inf o] [Assessment Caps] [Exemptions] [Online Filing] [Tangible Property] [Forms] [Appeals] [Property Research] [Map Search] [Maps & Data] [Unusable Property] [Tax Authorities] [Tax Facts] [FAQ] [Links] [News Items] [Locations] [Contact Us]

Copyright © 1997 Brevard County Property Appraiser. All rights reserved.

Brevard County Property Appraiser -- O ...

Site No. 2 Southern Bell 33053 7747 Ellis Road Melbourne, FL 32904

Jim Ford, C.F.A. **Property Appraiser Brevard County**,





CRPR: Medium

ssment Caps] [Exemptions] a] [Unusable Property] [Tax [Home] [Meet Jim Ford] [Budget & Funding] [Appraisal Tools] [Appraiser's Job] [General Info] [Ass Online Filing] [Tangible Property] [Forms] [Appeals] [Property Research] [Map Search] [Maps & atal Authorities] [Tax Facts] [FAQ] [Links] [News Items] [Locations] [Con act Us]

General Parcel Information for 27-36-36-00-00252.0-0000.00

Parcel Id:	27-36-36-00-00252.0- 0000.00	<u>Map/Ortho</u>	<u>Aerial</u>	Millage Code:	<u>52V</u>	Exemption:	Use Code:	<u>9140</u>		
* Site	Southern Bell 33053 (C	Southern Bell 33053 (Currently AT&T)								
Address:	7747 Ellis Road, Melbourne, FL 32904							2705231		

* Site address information is assigned by the Brevard County Address Assignment Office for E9-1-1 purposes; this information may not reflect community location of property.

Tax information is available at the Brevard County Tax Collector's web site

(Select the back button to return to the Property Appraiser's web site)

Owner Information

Owner Name: BS - MELBOURNE FL LLC Second Name: Mailing Address: 1340 US HIGHWAY 1 #102 City, State, Zipcode: JUPITER, FL 33469

Abbreviated Description

_		^
	Sub	PART OF NE 1/4 OF NW 1/4 AS DES IN
٦	Name:	ORB 1527 PG 908

Value Summary

Value	e Summar	y		Land I	nformation
	2008	2009	2010	Acres:	2.89
* Market Value Total:	\$931,000	\$900,100	\$715,090	Site Code:	1
Agricultural Market Value:	\$0	\$0	\$0		
Assessed Value Non- School:	\$931,000	\$900,100	\$715,090		
Assessed Value School:	\$931,000	\$900,100	\$715,090		
** Homestead Exemption:	\$0	\$0	\$0		
** Additional Homestead:	\$0	\$0	\$0		
** Other Exemptions:	\$0	\$0	\$0		
*** Taxable Value Non-School:	\$931,000	\$900,100	\$715,090		
*** Taxable Value School:	\$931,000	\$900,100	\$715,090		

* This is the value established for ad valorem purposes in accordance with s.193.011(1) and (8), Florida Statutes. This value <u>does not</u> represent anticipated selling price for the property.

****** Exemptions as reflected on the Value Summary table are applicable for the year shown and may or may not be applicable if an owner change has occurred.

*** The additional exemption does not apply when calculating taxable value for school districts pursuant to amendment 1.

Official Records Book/Page	Sale Date	Sale Amount	Deed Type	Screening	*** Sales Screening Source	Physical Change Code	Vacant/Improved
<u>5626/1235</u>	3/2006	\$960,000	<u>WD</u>				Ι
4657/0723	8/2002	\$667,000	WD				Ι
3513/4435	10/1995	\$100	WD				Ι
3036/4117	12/1989	\$472,500	WD				V
1826/0230	12/1977	\$100,000					
1797/0914	10/1977	\$5,583,300					

Sales Information

*** Sales Screening Codes and Sources are from analysis by the Property Appraiser's staff. They have <u>no</u> bearing on the prior or potential marketability of the property.

Building Information Building Photos

PDC #										Ceiling Code	
<u>1</u>	<u>1700</u>	1976	10	<u>03</u>	<u>17</u>	<u>03</u>	<u>10</u>	<u>03</u>	<u>03</u>	<u>03</u>	
2	<u>4800</u>	1976	14	<u>05</u>	<u>07</u>	<u>01, 04</u>	<u>13</u>	<u>11</u>	<u>03</u>	<u>01, 04</u>	
3	<u>4800</u>	1991	12	<u>05</u>	<u>07</u>	<u>01, 03</u>	<u>13</u>	<u>11</u>	<u>03</u>	<u>01, 04</u>	

Building Area Information

	Base Area	0	Open Porches	Car Port	Screened Porches	Utility Rooms	Enclosed Porch	Basements	Attics	Bonus Rooms	RV Carport	RV Garage	Total Base Area
1	4820	0	450	0	0	0	0	0	0	0	0	0	4820
2	2555	0	0	0	0	0	0	0	0	0	0	0	2555
3	1200	0	0	0	0	0	0	0	0	0	0	0	1200

Extra Feature Information

Extra Feature Description	Units
LIGHT POLES	6
COVERED PATIO	60
COVERED PATIO	40
FENCE	904
FENCE	874
PAVING	81095
PAVING	6564

Data Last Updated: Tuesday, May 03, 2011- Printed On: Tuesday, May 03, 2011.

New Search Help

[Home] [Meet Jim Ford] [Budget & Funding] [Appraisal Tools] [Appraiser's Job] [General Info] [Assessment Caps] [Exemptions] [Online Filing] [Tangible Property] [Forms] [Appeals] [Property Research] [Map Search] [Maps & Data] [Unusable Property] [Tax Authorities] [Tax Facts] [FAQ] [Links] [News Items] [Locations] [Contact Us]

Copyright © 1997 Brevard County Property Appraiser. All rights reserved.

Site No. 3 Rayco Enterprises Inc. 8000 Ellis Road Melbourne, FL 32904

CRPR: Medium

Jim Ford, C.F.A. **Property Appraiser Brevard County,**





[Home] [Meet Jim Ford] [Budget & Funding] [Appraisal Tools] [Appraiser's Job] [General Info] [Ass [Online Filing] [Tangible Property] [Forms] [Appeals] [Property Research] [Map Search] [Maps & D sessment Caps] [Exemptions] Data] [Unusable Property] [Tax Authorities] [Tax Facts] [FAQ] [Links] [News Items] [Locations] [Co tact Us

General Parcel Information for 27-36-25-00-00515.0-0000.00

Parcel Id:	27-36-25-00-00515.0- 0000.00	<u>Map/Ortho</u>	Aeriall	Millage Code:	<u>53K0</u>	Exemption:	Use Code:	<u>4800</u>
* Site Address:	8000 Ellis Road, Melbou	rne, FL 329	904 k	-			Tax Acct:	2741717

* Site address information is assigned by the Brevard County Address Assignment Office for E9-1-1 purposes; this information may not reflect community location of property.

Tax information is available at the Brevard County Tax Collector's web site

(Select the back button to return to the Property Appraiser's web site)

Owner Information

Abbreviated Description

Owner Name:	BROOKS ENTERPRISES OF BREVARD	IN ame	PART OF W 1/2 OF SW 1/4 OF SW 1/4 AS DESC IN ORB 4003 PG 2824		
Second Name:	INC				
Mailing Address:	4431 LONGMEAD RD				
City, State, Zipcode:	FLOWERY BR, GA 30542				
	Value Summary	 Land Information			

Value Summary

	value Sulli	liai y					
	2008	2009	2010	Acres:	1		
* Market Value Total:	\$2,900,000	\$2,750,000	\$2,200,000	Site Code:			
Agricultural Market Value:	\$0	\$0	\$0				
Assessed Value Non-School:	\$2,900,000	\$2,750,000	\$2,200,000				
Assessed Value School:	\$2,900,000	\$2,750,000	\$2,200,000				
** Homestead Exemption:	\$0	\$0	\$0				
** Additional Homestead:	\$0	\$0	\$0				
** Other Exemptions:	\$0	\$0	\$0				
*** Taxable Value Non-	\$2,900,000	\$2,750,000	\$2,200,000				

brevardpropertyappraiser.com/.../Sho...

School:			
*** Taxable Value School:	\$2,900,000	\$2,750,000	\$2,200,000

* This is the value established for ad valorem purposes in accordance with s.193.011(1) and (8), Florida Statutes. This value <u>does not</u> represent anticipated selling price for the property.

** Exemptions as reflected on the Value Summary table are applicable for the year shown and may or may not be applicable if an owner change has occurred.

*** The additional exemption does not apply when calculating taxable value for school districts pursuant to amendment 1.

Records	Date	Sale Amount	Deed	*** Sales Screening Code	Screening	Physical Change Code	Vacant/Improved
4003/2824	4/1999	\$300,000	<u>WD</u>				V

Sales Information

******* Sales Screening Codes and Sources are from analysis by the Property Appraiser's staff. They have <u>no</u> bearing on the prior or potential marketability of the property.

Building Information Building Photos

PDC #			l í							Ceiling Code
1	1700	2000	13	<u>03</u>	<u>03</u>	<u>03</u>	<u>10</u>	<u>03</u>	<u>03</u>	<u>04</u>
2	<u>4800</u>	2000	26	<u>05</u>	<u>07</u>	<u>01</u>	<u>13</u>	<u>11</u>	<u>02</u>	<u>01</u>

Building Area Information

]	PDC #	Base Area	Garage Area	Open Porches	Car Port	Screened Porches	Utility Rooms	Enclosed Porch	Basements	Attics	Bonus Rooms	RV Carport	RV Garage	Total Base Area
	1	5000	0	0	0	0	0	0	0	0	0	0	0	5000
	2	59500	0	0	0	0	0	0	0	0	0	0	0	59500

Extra Feature Information

Extra Feature Description	Units
FENCE	1094
WALL	204
PAVING	11810
INSULATION	59500
INSULATION	27040
LOADING DOCK	160
LOADING DOCK	432
PAVING	33524

Data Last Updated: Tuesday, May 03, 2011- Printed On: Tuesday, May 03, 2011.

New Search Help

[Home] [Meet Jim Ford] [Budget & Funding] [Appraisal Tools] [Appraiser's Job] [General Info] [Assessment Caps] [Exemptions] [Online Filing] [Tangible Property] [Forms] [Appeals] [Property Research] [Map Search] [Maps & Data] [Unusable Property] [Tax Authorities] [Tax Facts] [FAQ] [Links] [News Items] [Locations] [Contact Us] Brevard County Property Appraiser-- O... Copyright © 1997 Brevard County Property Appraiser. All rights reserved.

Site No. 4 Sam Discount Beverage 370 South Wickham Road West Melbourne, FL Research 32904

CRPR: Medium

ment Caps] [Exemptions] [Unusable Property] [Tax [Home] [Meet Jim Ford] [Budget & Funding] [Appraisal Tools] [Appraiser's Job] [General Info] [Assess [Online Filing] [Tangible Property] [Forms] [Appeals] [Property Research] [Map Search] [Maps & Date Authorities] [Tax Facts] [FAQ] [Links] [News Items] [Locations] [Contact Us]

General Parcel Information for 27-36-25-75-000%C.0-0022.00

Parcel Id:	27-36-25-75-0000C.0- 0022.00	<u>Map/Ortho</u>	<u>Aerial</u>	Millage Code:		<u>52V0</u>	Exemption:	Use Code:	<u>1210</u>
* Site Address:	601 CORAL DR, WEST MELBOURNE 32904								2703858

* Site address information is assigned by the Brevard County Address Assignment Office for E9-1-1 purposes; this information may not reflect community location of property.

Tax information is available at the Brevard County Tax Collector's web site

(Select the back button to return to the Property Appraiser's web site)

Owne	r Information	Abbreviated Description				
Owner Name:	JYOSTNA PATEL INC	Plat	Sub Name:	LOTS 22, 23 & 24		
Second Name:		Book/Page:	SILVER SANDS	BLK C EXC RD		
		0013/0093	SUBD	R/W		
Mailing Address:	370 S WICKHAM RD	View Plat (requires Adobe Acrobat Reader-file size ma				
City, State, Zipcode:	W MELBOURNE, FL 32904	<u>be large)</u>				

Value Summarv

Jim Ford, C.F.A.

Brevard County,

Property Appraiser

Land Information

Propertv

v ulu	Summar	y							
	2008	2009	2010	Acres:	0.7				
* Market Value Total:	\$493,000	\$427,780	\$351,760	Site Code:	<u>321</u>				
Agricultural Market Value:	\$0	\$0	\$0						
Assessed Value Non- School:	\$493,000	\$427,780	\$351,760						
Assessed Value School:	\$493,000	\$427,780	\$351,760						
** Homestead Exemption:	\$0	\$0	\$0						
** Additional Homestead:	\$0	\$0	\$0						
** Other Exemptions:	\$0	\$0	\$0						
*** Taxable Value Non-School:	\$493,000	\$427,780	\$351,760						
*** Taxable Value School:	\$493,000	\$427,780	\$351,760						

* This is the value established for ad valorem purposes in accordance with s.193.011(1) and (8), Florida Statutes. This value <u>does not</u> represent anticipated selling price for the property.

** Exemptions as reflected on the Value Summary table are applicable for the year shown and may or may not be applicable if an owner change has occurred.

*** The additional exemption does not apply when calculating taxable value for school districts pursuant to amendment 1.

Records	Date	Sale Amount	Deed	Screening	*** Sales Screening Source	Physical Change Code	Vacant/Improved
<u>3476/0968</u>	5/1995	\$275,000	WD				Ι
1815/0530	11/1977	\$20,000	<u>PT</u>				
1333/0980	4/1973	\$53,000	<u>PT</u>				

Sales Information

*** Sales Screening Codes and Sources are from analysis by the Property Appraiser's staff. They have no bearing on the prior or potential marketability of the property.

Building Information Building Photos

PDC #			l v							Ceiling Code	
1	<u>1130</u>	1979	10	<u>01, 03</u>	<u>03</u> , <u>07</u>	<u>03</u>	<u>13</u>	<u>01</u>	<u>03</u>	<u>03</u>	
2	<u>2710</u>	1979	14	<u>01</u>	<u>07</u>	<u>01</u>	<u>13</u>	<u>11</u>	<u>03</u>	<u>01</u>	

Building Area Information

PDC #	Base Area	Garage Area	Open Porches	Car Port	Screened Porches	Utility Rooms	Enclosed Porch	Basements	Attics	Bonus Rooms	RV Carport	RV Garage	Total Base Area
1	1250	0	550	0	0	0	0	0	0	0	0	0	1250
2	2500	0	0	0	0	0	0	0	0	0	0	0	2500

Extra Feature Information

Units
960
3392
1
4702

Data Last Updated: Tuesday, May 03, 2011- Printed On: Tuesday, May 03, 2011.

New Search Help

[Home] [Meet Jim Ford] [Budget & Funding] [Appraisal Tools] [Appraiser's Job] [General Info] [Assessment Caps] [Exemptions] [Online Filing] [Tangible Property] [Forms] [Appeals] [Property Research] [Map Search] [Maps & Data] [Unusable Property] [Tax Authorities] [Tax Facts] [FAQ] [Links] [News Items] [Locations] [Contact Us]

Copyright © 1997 Brevard County Property Appraiser. All rights reserved.

Site No. 5 Auto Salvage Unlimited 7629 Coral Drive Melbourne, FL 32904

CRPR: Medium

Property

Research

Jim Ford, C.F.A. Property Appraiser Brevard County, Fl



[Home] [Meet Jim Ford] [Budget & Funding] [Appraisal Tools] [Appraiser's Job] [General Info] [Assessment Caps] [Exemptions] [Online Filing] [Tangible Property] [Forms] [Appeals] [Property Research] [Map Search] [Maps & Data] [Unusable Property] [Tax Authorities] [Tax Facts] [FAQ] [Links] [News Items] [Locations] [Contact Us]

General Parcel Information for 27-36-25-75-0000C.0-0010.00

Parcel Id:	27-36-25-75-0000C.0- 0010.00	<u>Map/Ortho</u>	Aerial	Millage Code: /	/	<u>52V0</u>	Exemption•	Use Code:	<u>4900</u>
* Site Address:	7629 CORAL DR, WEST N	MELBOUR	NE 32	904 K				Tax Acct:	2703846

* Site address information is assigned by the Brevard County Address Assignment Office for E9-1-1 purposes; this information may not reflect community location of property.

Tax information is available at the Brevard County Tax Collector's web site

(Select the back button to return to the Property Appraiser's web site)

	Owner Information	Abbreviated Description				
Owner Name:	MELBOURNE USED AUTO	Plat Book/Page:	Sub Name: SILVER	LOTS 10 THRU		
Owner Manne:	PARTS LLC	0013/0093	SANDS SUBD	16 CLK C		
Second Name:		View Plat (requires Adobe Acrobat Reader-file size may				
		<u>be large)</u>				
Mailing Address:	7629 CORAL DR					
City, State, Zipcode:	W MELBOURNE, FL 32904					

Value	e Summar	y		Land Information	
	2008	2009	2010	Acres:	1.65
* Market Value Total:	\$243,000	\$223,480	\$190,030	Site Code:	<u>1</u>
Agricultural Market Value:	\$0	\$0	\$0		
Assessed Value Non- School:	\$243,000	\$223,480	\$190,030		
Assessed Value School:	\$243,000	\$223,480	\$190,030		
** Homestead Exemption:	\$0	\$0	\$0		
** Additional Homestead:	\$0	\$0	\$0		
** Other Exemptions:	\$0	\$0	\$0		
*** Taxable Value Non-School:	\$243,000	\$223,480	\$190,030		

brevardpropertyappraiser.com/.../Sho...

*** Taxable Value School:

* This is the value established for ad valorem purposes in accordance with s.193.011(1) and (8), Florida Statutes. This value does not represent anticipated selling price for the property.

** Exemptions as reflected on the Value Summary table are applicable for the year shown and may or may not be applicable if an owner change has occurred.

\$243,000 \$223,480 \$190,030

*** The additional exemption does not apply when calculating taxable value for school districts pursuant to amendment 1.

Records	Sale Date	Sale Amount	Deed Type	*** Sales Screening Code	Screening	Physical Change Code	Vacant/Improved
<u>6258/1324</u>	10/2010	\$300,000	<u>WD</u>	<u>36</u>			Ι
<u>5536/6169</u>	9/2005	\$300,000	WD				Ι
2690/0826	4/1986	\$181,800	WD				Ι
2574/0728	2/1985	\$195,000	<u>PT</u>				
2303/0776	6/1981	\$80,000	<u>PT</u>				

Sales Information

******* Sales Screening Codes and Sources are from analysis by the Property Appraiser's staff. They have <u>no</u> bearing on the prior or potential marketability of the property.

Building Information Building Photos

PDC #			•		Exterior Code					Ceiling Code
1	<u>2710</u>	1966	14	<u>03</u>	<u>05</u>	<u>01, 03</u>	<u>10</u>	<u>03</u>	<u>02</u>	<u>01, 03</u>

Building Area Information

] #	PDC #	Base Area	Garage Area	Open Porches	Car Port	Screened Porches	Utility Rooms	Enclosed Porch	Basements	Attics	Bonus Rooms	RV Carport	RV Garage	Total Base Area
	1	1350	0	0	0	0	0	0	0	0	0	0	0	1350

Extra Feature Information

Extra Feature Description	Units
FENCE	100
FENCE	1100
PAVING	2000

Data Last Updated: Tuesday, May 03, 2011- Printed On: Tuesday, May 03, 2011.

New Search Help

[Home] [Meet Jim Ford] [Budget & Funding] [Appraisal Tools] [Appraiser's Job] [General Info] [Assessment Caps] [Exemptions] [Online Filing] [Tangible Property] [Forms] [Appeals] [Property Research] [Map Search] [Maps & Data] [Unusable Property] [Tax Authorities] [Tax Facts] [FAQ] [Links] [News Items] [Locations] [Contact Us]

Copyright © 1997 Brevard County Property Appraiser. All rights reserved.

APPENDIX F

Site Review Information Forms Contamination Screening Questionnaire

Project Name I-95 ELLIS ROAD PS&E STUDY	
SITE REVIEW INFORMATION FORM	
Site No	LC
Phone No (321) 728 - (580 Phone No (321) 728 - (580	
Field Review Date 04/14/11 Reviewer(s) JMN	
NATURE OF SITE Existing Land Use WAREHOUSING DISTRIBUTION	
Previous Land Use(s) VACANT	
SITE CONDITION 1 Clean/Well-Maintained Surface Stains Odor UST Petro/Chemical Sheen Vegetation Damage Other	
REGULATORY INFORMATION	
DEP Program/No 98/1050 (EPAID) Date	
Other Number(s):	
Not Registered	
Contamination Reported? Date Cleanup Program Date Cleanup Program Date Cleanup Program Date Cleanup Program	
File Review (Agency/Date) Reviewers	
Comments <u>NRY CLEANING FACILITY - USED HYBROCARBONS</u> <u>TO CLEAN CLOTHES FROM 2007-2010</u>	
NES, Inc 601 N.Hart Blvd Orlando, FL 32835 Tel: 407-521-4771 Fax: 407-521-4772	

Project Name I-95 ELLIS ROAD PD&E STUDY

SITE REVIEW INFORMATION FORM

Site No Parcel No Parcel No Parcel No O - 00002.0 - 0000.00
Site Name & Address <u>BUCKMANS AUTO BODY</u> <u>7701 ELLIS ROAD</u> <u>MELBOURNE, FL 32904</u> <u>POC: JIM TURMAN</u> Phone No <u>(321) 724-1890</u> <u>MELBOURNE</u> <u>DOC: JIM TURMAN</u> <u>DOC: JIM TURMAN DOCCANAN DOCCANAN DOCCA</u>
Field Review Date 04/14/11 Reviewer(s) JMN
NATURE OF SITE
Existing Land Use <u>AUTOMOBILE BODY REPAIR SHOP</u>
Previous Land Use(s) NONE
SITE CONDITION
i Clean/Well-Maintained Odor UST Surface Stains Vegetation Damage AST Petro/Chemical Sheen I Drum Storage Other
REGULATORY INFORMATION
DEP Program/No <u>FLD 9P4 2 56800</u> Date <u>04/19/2010</u>
Other Number(s):
Not Registered
Contamination Reported? Date Cleanup Program Date Cleanup Program Date Cleanup Program
File Review (Agency/Date) Reviewers
Comments <u>OBSERVED</u> 55 GALLON DRUM STOPAGE FOR FIBERGLASS RESIN & AUTOBODY REPAIR COMPOUNDS.
NES, Inc 601 N.Hart Blvd Orlando, FL 32835

Orlando, FL 32835 Tel: 407-521-4771 Fax: 407-521-4772 Project Name

I-95 ELUS ROAD PS&E STUDY

SITE REVIEW INFORMATION FORM

Site No 26 Parc	el No <u>27-36-36-00-00256,0-0000,00</u>		
$\begin{array}{c c} HILLS, INC \\ \hline 1783 EUSROAS \\ \hline MEUROURNE, FL \\ \hline 32904 \\ \hline Phone No(321)723-5560 \\ \hline Field Review Date 04/14/11 \\ \hline Reviewer(s) \\ \hline SITE \\ \hline \end{array}$	er Name & Address <u>LS, WILLIAM H TRUSTEE</u> <u>LKIE, ARNOLS ET AL</u> <u>14 HAMMOCK ROAD</u> <u>NELROURNE, FL 32901</u> e No <u>TMN</u>		
Existing Land Use <u>COMMERCIAL MANUFACTURING WAREHOUSE</u> Previous Land Use(s) <u>LIGHT MANUFACTURING - SMALL EQUIPMENT</u>			
SITE CONDITION Clean/Well-Maintained Odor UST Surface Stains Vegetation Damage AST Petro/Chemical Sheen Drum Storage Other			
DEP Program/No <u>FL0000904375</u> Other Number(s):	/		
Not Registered Date Clear Clear Date Clear			
File Review (Agency/Date) CommentsAST_AST	AND 55 GALLON NES, Inc		
	NES, Inc 601 N.Hart Blvd Orlando, FL 32835		

Tel: 407-521-4771 Fax: 407-521-4772 Project Name

0

·

I-95 ELLIS ROAD PDAE STUDY

SITE DEVIEW INFORMATION FORM

Site No <u>31</u>	Parcel No
Site Name & Address <u>ME&ICOMP</u> <u>7845 ELLIS ROAD</u> <u>MELBOURNE, FL 32904</u> <u>POC: JOANNE MICHAEL</u>	Owner Name & Address
Phone No (321) 676-0010 X 101	Phone No
Field Review Date 04/14/11 Reviewer(s	s) JMN
NATURE OF SITE	
Existing Land Use <u>COMMERCIAL OFFI</u>	CE (20+ YEARS)
Previous Land Use(s)	
SITE CONDITION	
Clean/Well-Maintained Odor Surface Stains Vegetation Petro/Chemical Sheen Drum Store	
REGULATORY INFORMATION	
DEP Program/No FLA 9814-71865	Date 08/23/1988
Other Number(s):	
Not Registered	
Contamination Reported? Date Date Date	Gloundp 1 rogicin
File Review (Agency/Date)	Reviewers
Comments NONE	
	NES, Inc 601 N.Hart Blvd Orlando, FL 32835 Tel: 407-521-4771 Fax: 407-521-4772

Project Name I-95 ELLIS ROAD PLOTE STUDY			
SITE REVIEW INFORMATION FORM			
Site No 37 Parcel No 27-36-35-00-00001,0-0000.00			
Site Name & Address <u>FL POWER & LIGAT SERVICE CENTER</u> <u>FL POWER & LIGAT COMPANY</u> <u>9001 ELLIS ROAN</u> <u>WEST MELBAIRNE, FL 30904</u> <u>JUNO BEACH, FL</u> <u>9001 LEBEAU</u> <u>33408</u>			
Phone No (321) 726-4833 Phone No			
Field Review Date 04/14/11 Reviewer(s) JMN			
NATURE OF SITE			
Existing Land Use ELECTRIC UTILITY COMPANY SERVICE CENTER			
Previous Land Use(s) <u>OFFICE BLDG</u> , <u>WAREHOUSING</u> , <u>DISTRIBUTION</u> SITE CONDITION <u>GARAGE</u> , <u>AUTO-BOAY</u> , <u>AUTO PAINT SHOP</u> <u>Clean/Well-Maintained</u> Odor UST Surface Stains <u>Vegetation Damage</u> AST			
Petro/Chemical Sheen Drum Storage Other			
REGULATORY INFORMATION			
DEP Program/No <u>9800061 (EPA ID</u>) Date			
Other Number(s):			
Not Registered			
Contamination Reported? Date Cleanup Program Date Cleanup Program Date Cleanup Program Date Cleanup Program			
File Review (Agency/Date) Reviewers			
Comments NONE			
NES, Inc 601 N.Hart Blvd Orlando, FL 32835			

601 N.Hart Blvd Orlando, FL 32835 Tel: 407-521-4771 Fax: 407-521-4772

Project Name I-95 ELLIS ROAD PD & E STUDY

SITE REVIEW INFORMATION FORM

Site No 44	Parcel No <u>27-36-35-00-00285,0</u> -0000,00
NATURE OF SITE LIGHT MANUFACTURI Existing Land Use <u>COMMERCIAL OFFIC</u>	CE SCREENPRINTING TEXTLES
Previous Land Use(s) COMMERCIAL OF	FICE WAREHOUSE
SITE CONDITION Clean/Well-Maintained Odor Surface Stains Petro/Chemical Sheen REGULATORY INFORMATION	
DEP Program/No	Date
Other Number(s):	
Contamination Reported? Date Date Date	Cleanup Program Cleanup Program Cleanup Program
File Review (Agency/Date)	Reviewers
Comments <u>BSERVER 55 GAUDN</u> SCREENPRINTING INK.	BRUMS USED TO STORE
-	NES, Inc 601 N.Hart Bivd Orlando, FL 32835 Tel: 407-521-4771

Fax: 407-521-4772

Project Name I-95 ELLIS ROAD	PD & E STUDY
SITE REVIEW INFOR	
Site No4.5	Parcel No
Site Name & Address <u>GENE'S AUTO REPAIR</u> <u>7723 ELLIS ROAD</u> #A <u>WEST MELBOURNE, FL</u> 32904 <u>POC: CHRISTERESA</u> -SMITH	Owner Name & Address
Phone No (321) 729-9913	Phone No
Field Review Date Reviewer(s) JMN
NATURE OF SITE	
Existing Land Use <u>AUTOMOBLE REPAIR</u>	SHOP
Previous Land Use(s)	
SITE CONDITION	
Clean/Well-Maintained Odor Clean/Well-Maintained Odor Surface Stains Petro/Chemical Sheen Drum Store	Residence of the second s
REGULATORY INFORMATION	
DEP Program/No	Date
Other Number(s):	
Not Registered	
Date	Cleanup Program Cleanup Program Cleanup Program
File Review (Agency/Date)	Reviewers
Comments <u>OBSERVED UNDE 55 GA</u> STORAGE TANKS.	
	NES, Inc 601 N.Hart Blvd Orlando, FL 32835 Tel: 407-521-4771 Fax: 407-521-4772

.

Project Name I-95	ELLIS ROAD	PBEE STUDY		
	SITE REVIEW INFORMATION FORM			
Site No <u>46</u>	-	Parcel No <u>27-36-36-00-000</u>	<u>131,0</u> -0000,00	
Site Name & Address <u>JW AUSTIN INAUSTR</u> <u>7713 ELLIS ROAD</u> <u>MELROURNE, FL 32</u> <u>DOC: LUCY MURPHY</u>	2904	Owner Name & Address <u>MAGNUSSON</u> , JOAM M <u>453</u> PEREGRINE DA INDIALANTIC, FL 3290=	<u>21VE</u>	
Phone No (321) 728-0		Phone No		
Field Review Date 04/14/11	Reviewer(s) JMN		
NATURE OF SITE		1		
		FABRICATION & MACHINI,		
Previous Land Use(s)	MANUFACTU	RING, SMALL EQUIPMEN	π	
SITE CONDITION Clean/Well-Maintained Odor UST Surface Stains Vegetation Damage AST Petro/Chemical Sheen Drum Storage Other				
REGULATORY INFORMATION				
DEP Program/No		Date		
Other Number(s):			***************	
Not Registered				
Contamination Reported?	Date Date Date	Cleanup Program		
File Review (Agency/Date)		Reviewers		
Comments NONE				
		Orlaı Tel:	NES, Inc 01 N.Hart Blvd ndo, FL 32835 407-521-4771 407-521-4772	

Project Name I-95 ELLIS ROAD PA	E STUSY				
SITE REVIEW INFORMATION FORM					
Site No 47 Parcel No 27-36-36-00-00072.0-0000					
Site Name & Address <u>HOTT CARS AUTO SERVICE & SALES</u> <u>7709 ELLIS ROAD</u> <u>WEST MEUBRURNE FL</u> <u>32904</u>	Owner Name & Address <u>CHIRICO, ANTHONY & JUDITH</u> <u>210 SOUTH CRESCENT DRIVE</u> <u>MELBOURNE, FL</u> 32901				
Phone No (321) 728 + 8088	Phone No (321) 728-8088				
Field Review Date 04/14/11 Reviewer(s) JMN				
NATURE OF SITE					
Existing Land Use	REPAIR FACILITY				
Previous Land Use(s)					
SITE CONDITION Clean/Well-Maintained Odor UST Surface Stains Vegetation Damage AST Petro/Chemical Sheen Drum Storage Other					
REGULATORY INFORMATION					
DEP Program/No	Date				
Other Number(s):					
Not Registered					
Contamination Reported? Date Date Date	Cleanup Program				
File Review (Agency/Date)	Reviewers				
Comments <u>ORSERVES 55 GALLON I</u> DIL AND COOLANT.					
	NES, Inc 601 N.Hart Blvd Orlando, FL 32835				

Tel: 407-521-4771 Fax: 407-521-4772

Project Name I-95 ELL	SROAD PD&E STUDY
SITE RI	EVIEW INFORMATION FORM
Site No 48	Parcel No <u>27-36-36-00-00056.0-0000.0</u>
Site Name & Address <u>MARKS BODY SHOP</u> <u>7705 ELLIS ROAD</u> <u>WEST MELBOURNE, FL</u> DOC: MARK STOECDEB2904	Owner Name & Address <u>STOECKER</u> , MARK & TINA 2355 BOTANICA CIRCLE MELROURNE, FL 32904
Phone No (321) 724-1852	Phone No (321) 724-1852
Field Review Date	Reviewer(s) <u>JMN</u>
NATURE OF SITE	1 10 10
Existing Land Use <u>AUTOBODY</u>	REPAIR SHOP
Previous Land Use(s) NONE	
SITE CONDITION	
Clean/Well-Maintained Surface Stains Petro/Chemical Sheen	Vegetation DamageAST
	Drum Storage Other
REGULATORY INFORMATION	
DEP Program/No	Date
Other Number(s):	
Not Registered	
Date	Cleanup Program Cleanup Program Cleanup Program
File Review (Agency/Date)	Reviewers
Comments <u>OWNER OF BUIL</u> FACILITY 35 YEARS F	SING, MARK STOECKER, BUILT GO. VACANT LAND PRIOR

NES, Inc 601 N.Hart Blvd Orlando, FL 32835 Tel: 407-521-4771 Fax: 407-521-4772

Project Name I-93 ELLIS ROAD ASTE STUDY			
SITE REVIEW INFORMATION FORM			
Site No <u>49</u> Parcel No <u>27-36-36-00-00047</u> ,0-0000,00			
Site Name & Address Owner Name & Address M#M_AUTOMOTIVE (BISCOUNT NUTO REPUR) VEGA EULIS ROAD LLC 76/5 ELLIS ROAD #103 1065 MELBOURNE, FL 2063 OLA TRAMUAY DRIVE 1065 MELBOURNE, FL 2064 MELBOURNE, FL 1065 ONNERNE, FL 2064 MELBOURNE, FL 1065 ONNERNE, FL 2064 Phone No 1065 ONNERNE, FL 1065 ONNERNE			
NATURE OF SITE			
Existing Land Use <u>AUTOMBILE</u> SERVICE REPAIR CENTER			
Previous Land Use(s) WAREHOUSE, DISTRIBUTION			
SITE CONDITION Image: Clean/Well-Maintained Odor UST Image: Surface Stains Vegetation Damage AST Image: Petro/Chemical Sheen Image Other			
REGULATORY INFORMATION			
DEP Program/No Date			
Other Number(s):			
Not Registered			
Contamination Reported? Date Cleanup Program Date Cleanup Program Date Cleanup Program Date Cleanup Program			
File Review (Agency/Date) Reviewers			
Comments <u>ORSERVED</u> 55 GALLON DRUMS FOR STORAGE OF OIL & COOLANT.			
NES, Inc 601 N.Hart Blvd Orlando, FL 32835 Tol: 407 521 4771			

Tel: 407-521-4771 Fax: 407-521-4772

Project Name I-95 ELCIS ROAD P	DEE	
SITE REVIEW INFORMATION FORM		
Site No 50 Pa	arcel No <u>27-36-36-00-00061,0-0000,00</u>	
<u>DEPENDABLE AIR SUPPLY, LLC</u> <u>7621 ELLIS ROAD</u> <u>WEST MELBOURNE, FL</u> <u>POC; GCENN MILLER, 9,32904</u> Phone No <u>(321) 508-0457</u> Ph	wner Name & Address DAS 7621 LLC P.O. BOX 565190 MIAMI, FL 33256 mone No Travel	
Field Review Date <u>04/14/11</u> Reviewer(s)	JMN	
NATURE OF SITE Existing Land Use COMMERCIAL DISTRIL	RUTOR IMARE HOUSE	
Previous Land Use(s)SAME	suren porne muse	
SITE CONDITION		
Clean/Well-Maintained Odor Surface Stains Vegetation Da Petro/Chemical Sheen Drum Storage REGULATORY INFORMATION		
DEP Program/No	Date	
Other Number(s):		
Contamination Reported? Date CI Date CI	eanup Program eanup Program eanup Program	
File Review (Agency/Date)	Reviewers	
Comments <u>R-22 & 410A TYPE FI</u> SOLD ON PREMISES.	REON STORES AND	
	NES, Inc 601 N.Hart Blvd Orlando, FL 32835 Tel: 407-521-4771 Fax: 407-521-4772	

Project Name I-95 ELLIS ROAD	PDEE STUDY
SITE REVIEW INFORI	MATION FORM
Site No <u>51</u>	Parcel No <u>27-36-25-75-0000B.0-000</u> [.00
	Owner Name & Address <u>CINDIL DEV INC</u> <u>455 PAUMA VALLEY WAY</u> <u>MELBOURNE, FL 32940</u>
Phone No	Phone No
Field Review Date 04/14/11 Reviewer(s) JMN
NATURE OF SITE	
Existing Land Use <u>AUTOMOBILE OIL CI</u>	HANGE FACILITY
Previous Land Use(s)	
SITE CONDITION	
Clean/Well-Maintained Odor Surface Stains Vegetation Petro/Chemical Sheen Drum Stora	
REGULATORY INFORMATION	
DEP Program/No	Date
Other Number(s):	
Not Registered	
Contamination Reported? Date Date Date	Cleanup Program Cleanup Program Cleanup Program
	Reviewers
Comments ORSERVED 55 GALLON & LOOLANT STORAGE.	V BRUMS FOR OIL
	NES, Inc 601 N.Hart Blvd Orlando, FL 32835 Tel: 407-521-4771

Fax: 407-521-4772

	Project Name	OAD PDEESTUDY	
	SITE REVIEW INFORMATION FORM		
	Site No <u>52</u>	Parcel No 27-36-25-75-00008, 0-0005.00	
Prc	Site Name & Address <u>ML AUTOCENTER & Roby</u> WORK <u>7612 ELLIS ROAD</u> <u>WEST MEUROURNE, FL</u> 32904 <u>MILE LEONE</u>	Owner Name & Address <u>M&LAUTO COLLISION & BODY</u> WORKS INC. <u>M614 ELLIS ROAD</u> <u>WEST MELBOURNE, FL</u> <u>32904</u>	
	Phone No (321) 727-9001	Phone No (321) 727-9001	
	Field Review Date 04/14/11 Reviewer	(s) JMN	
	NATURE OF SITE		
	Existing Land Use <u>AUTOBOAY</u> REPAIR	FACILITY	
	Previous Land Use(s) COMMERCIAL O	FFICE WAREAUSE	
	SITE CONDITION		
	Petro/Chemical Sheen Drum Sto	on Damage UST AST Other	
	REGULATORY INFORMATION DEP Program/No	Date	
	Other Number(s):	Date	
	Not Registered		
	Contamination Reported? Date Date Date		
	File Review (Agency/Date)	Reviewers	
	Comments NONE		
		NES, Inc 601 N.Hart Blvd Orlando, FL 32835 Tel: 407-521-4771 Fax: 407-521-4772	

Project Name

I-95 ELLIS RD. PAJE STUDY

SITE REVIEW INFORMATION FORM

Site No53	Parcel No 27-36-25-75-0000B.0-0011.00
Site Name & Address <u>WALKER'S ELLIS ROAB</u> <u>TRANSMISION & AUTO SERVICE</u> <u>7632 ELLIS ROAB</u> <u>WEST MELBOURNE, FL</u> 22404 Phone No <u>(321) 725-0047</u> Field Review Date <u>04/14/11</u> Reviewer(Owner Name & Address <u>WALKER, PAILLIP J</u> <u>WALKER, JIMMY LETAL</u> <u>7622 ELLIS ROAD</u> <u>WEST MELBOURNE, FL 32904</u> Phone No <u>(321) 725-0047</u> s) JMN
NATURE OF SITE	
Existing Land Use <u>AUTOMOBILE REPAIL</u>	R FACILITY
Previous Land Use(s) VACANT LAND	
SITE CONDITION Clean/Well-Maintained Odor Surface Stains Petro/Chemical Sheen Drum Stor REGULATORY INFORMATION	Damage UST age Other
DEP Program/No	Date
Other Number(s): Not Registered	
Contamination Reported? Date Date Date	Cleanup Program Cleanup Program Cleanup Program
File Review (Agency/Date)	Reviewers
Comments <u>OBSERVEN</u> 55 STOPAGE STOPAGE OF OIL & COOLANT	E DRUMS USED FOR
	NES, Inc 601 N.Hart Blvd Orlando, El. 22835


601 N.Hart Blvd Orlando, FL 32835 Tel: 407-521-4771 Fax: 407-521-4772

Project Name	PSEE STUSY
SITE REVIEW INFORM	MATION FORM
Site No <u>54</u>	Parcel No 27-36-35-00-00011.a -0000.90
MELBOURNE MOTORSPORTS, LLC 9105 ELLIS ROAD, UNIT A-4 WEST MELBOURNE, FL 32904 POC: PAUL SEXTON	Owner Name & Address <u>EDISONS WAREHOUSING</u> <u>4 STORAGE</u> <u>6900 KEMPER ROAD</u> <u>SAINT CLOUD, FC 347</u> 73
Phone No $(321)676-0203$	Phone No
Field Review Date 04/14/11 Reviewer(s)	JMN
NATURE OF SITE	
Existing Land Use <u>AUTOMOBILE</u> CARE B	PUSINESS
Previous Land Use(s)	
SITE CONDITION Clean/Well-Maintained Clean/Well-Maintained Clean/Well-Maintained Petro/Chemical Sheen Clean/Well-Maintained Clean/W	
DEP Program/No	Date
Other Number(s):	
Not Registered	
Contamination Reported? Date C Date C Date C	Cleanup ProgramCleanup Program ProgramCleanup Program Prog
File Review (Agency/Date)	Reviewers
Comments <u>OBSERVES</u> 55 GALLON AUTOMOBILE OIL & CODLANT ST	BRUMS USED FOR ORAGE.
	NES. Inc

NES, Inc 601 N.Hart Blvd Orlando, FL 32835 Tel: 407-521-4771 Fax: 407-521-4772

Project Name I-95 ELLIS ROAD AD & E STUDY
SITE REVIEW INFORMATION FORM
Site No 55 Parcel No 27-36-36-00-00267.0-0000+00
Site Name & AddressOwner Name & AddressSTRUCTURAL COMPOSITES, INC.LUTZ, DALLAS P.11105 TECHNOLOGY DRIVELUTZ, OTIS P ETALWEST MELBAURNE, FL 32904-15776665 WATER WOOD WHPOC: ERIC POEHCMELBOURNE, FL 32940Phone No (321) 951-9464Phone No
Field Review Date 04-14/11 Reviewer(s) JMN
NATURE OF SITE
Existing Land Use FIRERGLASS COMPOSITE MANUFACTURING
Previous Land Use(s)
SITE CONDITION Clean/Well-Maintained Vodor UST Surface Stains Vegetation Damage AST Petro/Chemical Sheen Drum Storage Other
DEP Program/No Date
Other Number(s):
Not Registered
Contamination Reported? Date Cleanup Program Date Cleanup Program Date Cleanup Program Date Cleanup Program
File Review (Agency/Date) Reviewers
Comments <u>OBSERVED FIRERGLASS RESIN</u> OBOR.
NES, Inc 601 N.Hart Blvd Orlando, EL 32835

601 N.Hart Blvd Orlando, FL 32835 Tel: 407-521-4771 Fax: 407-521-4772



<u>CONTAMINATION SCREENING QUESTIONNAIRE FOR PHASE I</u> <u>ENVIRONMENTAL SITE ASSESSMENT</u>

PROPERTY DESCRIPTION AND ANALYSIS:

PROPERT PROPERTY ADDRESS BOURNE STATE

LEGAL DESCRIPTION

CURRENT USE OF PROPERTY: ____RESIDENTIAL ____ COMMERCIAL ____ INDUSTRIAL _____ INDUSTRIAL _____ INDUSTRIAL _____ INDUSTRIAL

OTHER (DESCRIBE):

HAS A SITE ASSESSMENT BEEN PERFORMED ON THIS PROPERTY? ____YES ____NO If yes, please provide a copy.

DANNE MICHAEL NAME OF PARTY COMPLETING QUEST	TIONNAIRE:	MEDIC COMPANY	omp	INC
521-676-0010 xH	Maba _{CITY}	IRVE	FL STATE	32904 ZAP
DAYTIME PHONE		lternativi C <i>O</i> V	E PHONE	
EMAIL ADDRESS/ALTERNATIVE CONT	TACTINFO			

NES, Inc 601 N. Hart Blvd, Orlando, FL 32835 Tel: 407-521-4771, Fax: 407-521-4772

SURROUNDING PROPERTIES:

Uses of surrounding properties: East	West			
North				
Proximity to:				
gas station	manufacturing plants			
waste treatment facility				
Is there any reason to suspect environment		prope	nues	
OUI	ESTIONNAIRE:			
1a. Did you observe evidence or do you ha	ave any prior knowledge that	yes	(no)	Unknown
the <i>subject property</i> is currently or has industrial use ?	been previously used for an		~	
1b. Did you observe evidence or do you ha	ave any prior knowledge that	yes	(no)	Unknown
any <i>adjoining properties</i> is currently o	r has been previously used for	5	\cup	
an industrial use?	1 2		(
2a. Did you observe evidence or do you ha	ave any knowledge that the	yes	(no)	Unknown
subject property is currently or has pre	viously been used for any of		0	
the following (circle all that apply):				
• gasoline station				
 motor repair facility 				
• dry cleaners				
 photo developing laboratory 				
 junkyard or landfill 				
 waste treatment, storage, dispo- 	sal, processing or			
recycling facility			0	
2b. Did you observe evidence or do you ha	ave any knowledge that any	yes	(no	Unknown
adjoining property is currently or has p	previously been used for any of		V	
the following (circle all that apply):				
 gasoline station 				
 motor repair facility 				
• dry cleaners				
 photo developing laboratory 				
 junkyard or landfill 				
 waste treatment, storage, dispo 	sal, processing or			
recycling facility			6)
3. Did you observe evidence or do you ha	ave any knowledge that there	yes	no	Unknown
are currently or have been previously a	any damaged or discarded		\cup	
automotive or industrial batteries, p	esticides, paints, or other			
chemicals in individual containers > 5	gallons (19 L) in volume or 50			
gallons (190 L) in the aggregate, store	d on or used at the <i>subject</i>			

NES, Inc 601 N. Hart Blvd, Orlando, FL 32835 Tel: 407-521-4771, Fax: 407-521-4772

		A	
16. Does the subject property discharge waste water (not including	yes	(ho)	Unknown
sanitary waste or storm water) onto or adjacent to the property and/or		\mathbf{O}	
into a storm water system?		A	
17. Do you have any prior knowledge that any hazardous substances or	yes	(no)	Unknown
petroleum products, unidentified waste materials, tires,		\mathcal{O}	
automotive or industrial batteries, or any other waste materials have			
been dumped above grade, buried and/or burned on the subject			
property?		M	
18. Is there a transformer, capacitor, or any hydraulic equipment for	yes	(no)	Unknown
which there are any records indicating the presence of PCB's?		\cup	

Please provide details relating to any questions answered "yes" in the space provided. Attach additional sheets or informative documents if necessary.

Additional comments.

The undersigned represents that to the best of their knowledge the above statements and facts are true and correct and the best of his/her knowledge no material facts have been suppressed or misstated.

Date

Signature of party completing questionnaire Name of party completing questionnaire

NES, Inc 601 N. Hart Blvd, Orlando, FL 32835 Tel: 407-521-4771, Fax: 407-521-4772